Archer County Hazard Mitigation Plan

Planning Participants: Archer County, City of Holliday, Town of Lakeside City, Town of Megargel, City of Scotland, Town of Windthorst, Holliday ISD, and Nortex Regional Planning Commission



Maintaining a Safe, Secure, and Sustainable Community





For more information, visit our website at:

www.co.archer.tx.us

Written comments should be forwarded to:

H2O Partners, Inc.

P. O. Box 160130

Austin, Texas 78716

info@h2opartnersusa.com

www.h2opartnersusa.com

SECTION 1 - INTRODUCTION

Background	1-1
Scope	1-2
Purpose	1-2
Authority	1-3
Summary of Sections	1-3
SECTION 2 – PLANNING PROCESS	
Plan Preparation and Development	2-1
Review and Incorporation of Existing Plans	2-6
Timeline for Implementing Mitigation Actions	2-9
Public and Stakeholder Involvement	2-10
SECTION 3 – COUNTY PROFILE	
Overview	
Population and Demographics	3-4
Future Development	3-6
Economic Impact	3-7
Existing and Future Land Use and Development Trends	3-7
SECTION 4 – RISK OVERVIEW	
Hazard Description	
Natural Hazards and Climate Change	4-4
Overview of Hazard Analysis	4-4
SECTION 5 – DROUGHT	
Hazard Description	
Location	5-2
Extent	5-4
Historical Occurrences	5-6
Probability of Future Events	5-10

Vulnerability and Impact	5-10
SECTION 6 – EXTREME HEAT	
Hazard Description	
Location	6-1
Extent	6-1
Historical Occurrences	6-4
Probability of Future Events	6-6
Vulnerability and Impact	6-6
SECTION 7 - HAIL	
Hazard Description	
Location	7-1
Extent	7-1
Historical Occurrences	7-3
Probability of Future Events	7-5
Vulnerability and Impact	7-5
SECTION 8 - LIGHTNING	
Hazard Description	
Location	8-1
Extent	8-1
Historical Occurrences	8-3
Probability of Future Events	8-4
Vulnerability and Impact	8-4
SECTION 9 – THUNDERSTORM WIND	
Hazard Description	
Location	9-1
Extent	9-2
Historical Occurrences	9-3
Probability of Future Events	9-7

Vulnerability and Impact	9-7
SECTION 10 - TORNADO	
Hazard Description	
Location	10-2
Extent	10-2
Historical Occurrences	10-5
Probability of Future Events	10-8
Vulnerability and Impact	10-8
SECTION 11 - WILDFIRE	
Hazard Description	
Location	11-1
Extent	11-8
Historical Occurrences	11-17
Probability of Future Events	11-19
Vulnerability and Impact	11-19
SECTION 12 – DAM FAILURE	
Hazard Description	
Location	12-2
Extent	12-4
Historical Occurrences	12-6
Probability of Future Events	12-6
Vulnerability and Impact	12-6
SECTION 13 – FLOOD	
Hazard Description	
Location	13-1
Extent	13-9
Historical Occurrences	13-11
Probability of Future Events	13-13

Vulnerability and Impact	13-13
NFIP Participation	13-16
NFIP Compliance and Maintenance	13-18
Repetitive Loss	13-18
SECTION 14 - WINTER STORM	
Hazard Description	14-1
Location	14-3
Extent	14-3
Historical Occurrences	14-4
Probability of Future Events	14-6
Vulnerability and Impact	14-6
SECTION 15 – EARTHQUAKE	
Hazard Description	
Location	15-2
Extent	15-4
Historical Occurrences	15-7
Probability of Future Events	15-7
Vulnerability and Impact	15-7
SECTION 16 - MITIGATION STRATEGY	
Mitigation Goals	
Goal 1	16-1
Goal 2	16-1
Goal 3	16-2
Goal 4	16-2
Goal 5	16-3
SECTION 17 - MITIGATION ACTIONS	
Sumamry	
Archer County – County-Wide Actions	17-3

Archer County	17-7
City of Holliday	17-19
Holliday ISD	17-24
Town of Lakeside City	17-31
Town of Megargel	17-99
City of Scotland	17-110
Town of Windthorst	17-126
Nortex Regional Planning Commission	17-130
SECTION 18 - PLAN MAINTENANCE	
Plan Maintenance Procedures	
Incorporation	18-1
Monitoring and Evaluation	18-4
Updating	18-6
Continued Public Involvement	18-7

Appendix A - Planning Team

Appendix B - Public Survey Results

Appendix C - Critical Facilities

Appendix D – Dam Locations

Appendix E – Meeting Documentation

Appendix F - Capability Assessment

SECTION 1: INTRODUCTION

Background	1
Scope	2
Purpose	2
Authority	3
Summary of Sections	3

BACKGROUND

Archer County is located in North Central Texas, and is bounded on the north by Wichita County, on the east by Clay County, on the southeast by Jack County, on the south by Young County, on the west by Baylor County, and on the northwest by Wilbarger County. The county seat is Archer City.

Texas is prone to extremely heavy rains and flooding with half of the world record rainfall rates (48 hours or less).¹ While flooding is a well-known risk, Archer County is susceptible to a wide range of natural hazards, including but not limited to drought, extreme heat, hail, and winter storms. These life-threatening hazards can destroy property, disrupt the economy, and lower the overall quality of life for individuals.

While it is impossible to prevent an event from occurring, the effect from many hazards to people and property can be lessened. This concept is known as hazard mitigation, which is defined by the Federal Emergency Management Agency (FEMA) as sustained actions taken to reduce or eliminate long-term risk to people and property from hazards and their effects.² Communities participate in hazard mitigation by developing hazard mitigation plans. The Texas Division of Emergency Management (TDEM) is required to review the plan and FEMA has the authority to review and approve hazard mitigation plans through the Disaster Mitigation Act of 2000.

The Nortex Regional Planning Commission (NRPC) is a region-wide voluntary association of local governments. NRPC's mission is to serve its members as the instrument of local government cooperation and coordination for the purpose of improving the health, safety, and general welfare of their citizens. NRPC took the lead in sponsoring the development of a comprehensive Hazard Mitigation Action Plan ("Plan") for their participating counties and cities. Although NRPC's memberships covers an eleven-county area, one county already had a plan in place, so the remaining ten counties participated. NRPC selected the consultant team of H2O Partners, Inc. to write and develop the Hazard Mitigation Action Plan for each of the ten counties, including Archer County. The ten counties were split into three Planning Groups for the planning process, as seen in Table 1-1.

¹ http://www.floodsafety.com/texas/regional-info/san-antonio-flooding/

² http://www.fema.gov/hazard-mitigation-planning-resources

Eastern Group	Central Group	Western Group
Clay County	Archer County	Cottle County
Bellevue ISD	City of Holliday	Town of Paducah
City of Henrietta	Holliday ISD	Paducah ISD
Henrietta ISD	Town of Lakeside City	Foard County
Midway ISD	Town of Megargel	City of Crowell
Jack County	City of Scotland	Crowell ISD
City of Bryson	Town of Windthorst	Hardeman County
City of Jacksboro	Baylor County	City of Chillicothe
Montague County	City of Seymour	City of Quanah
City of Bowie	Young County	Wilbarger County
Bowie ISD	City of Graham	City of Vernon
City of Nocona	Graham ISD	
Prairie Valley ISD	City of Newcastle	
City of Saint Jo	City of Olney	

This Plan, hereinafter titled: "Archer County Hazard Mitigation Action Plan 2019: Maintaining a Safe, Secure, and Sustainable Community" (Plan) was developed specifically for Archer County and is a multi-jurisdictional Plan. The participating jurisdictions include Archer County, City of Holliday, Town of Lakeside City, Town of Megargel, City of Scotland, Town of Windthorst, Holliday ISD, and NRPC. These jurisdictions provided valuable input into the planning process.

Hazard mitigation activities are an investment in a community's safety and sustainability. It is widely accepted that the most effective hazard mitigation measures are implemented at the local government level, where decisions on the regulation and control of development are ultimately made. A comprehensive review to a hazard mitigation plan addresses hazard vulnerability that exists today and in the foreseeable future. Therefore, it is essential that a plan identify projected patterns of how future development will increase or decrease a community's overall hazard vulnerability.

SCOPE

The focus of the Plan is to identify activities to mitigate hazards classified as "high" or "moderate" risk, as determined through a detailed hazard risk assessment conducted for Archer County and the participating jurisdictions. The hazard classification enables the participating County and jurisdictions to prioritize mitigation actions based on hazards which can present the greatest risk to lives and property in the geographic scope.

PURPOSE

The Plan was prepared by NRPC, Archer County, participating jurisdictions, and H2O Partners, Inc. The purpose of the Plan is to protect people and structures and to minimize the costs of disaster response and recovery. The goal of the Plan is to minimize or eliminate long-term risks to human life and property from known hazards by identifying and implementing cost-effective hazard mitigation

actions. The planning process is an opportunity for participating jurisdictions within Archer County, stakeholders, and the general public to evaluate and develop successful hazard mitigation actions to reduce future risk of loss of life and damage to property resulting from a disaster in Archer County.

The Mission Statement of the Plan is, "Maintaining a secure and sustainable future through the revision and development of targeted hazard mitigation actions to protect life and property."

Participating jurisdictions within Archer County, and planning participants identified eleven natural hazards to be addressed by the Plan. The specific goals of the Plan are to:

- Minimize disruption to participating jurisdictions within Archer County following a disaster;
- Streamline disaster recovery by articulating actions to be taken before a disaster strikes to reduce or eliminate future damage;
- Demonstrate a firm local commitment to hazard mitigation principles;
- Serve as a basis for future funding that may become available through grant and technical assistance programs offered by the State or Federal government. The Plan will enable participating jurisdictions within Archer County to take advantage of rapidly developing mitigation grant opportunities as they arise; and
- Ensure that participating jurisdictions within Archer County maintain eligibility for the full range of future Federal disaster relief.

AUTHORITY



The Plan is tailored specifically for participating jurisdictions within Archer County and plan participants including Planning Team members, stakeholders, and the general public who participated in the Plan development process. The Plan complies with all requirements

promulgated by the Texas Division of Emergency Management (TDEM) and all applicable provisions of the Robert T. Stafford Disaster Relief and Emergency Assistance Act, Section 104 of the Disaster Mitigation Act of 2000 (DMA 2000) (P.L. 106-390), and the Bunning-Bereuter-Blumenauer Flood Insurance Reform Act of 2004 (P.L. 108–264), which amended the National Flood Insurance Act (NFIA) of 1968 (42 U.S.C. 4001, et al). Additionally, the Plan complies with the Interim Final Rules for the Hazard Mitigation Planning and Hazard Mitigation Grant Program (44 CFR, Part 201), which specify the criteria for approval of mitigation plans required in Section 322 of the DMA 2000 and standards found in FEMA's "Local Mitigation Plan Review Guide" (October 2011), and the "Local Mitigation Planning Handbook" (March 2013). Additionally, the Plan is developed in accordance with FEMA's Community Rating System (CRS) Floodplain Management Plan standards and policies.

SUMMARY OF SECTIONS

Sections 1 and 2 of the Plan outline the Plan's purpose and development, including how Planning Team members, stakeholders, and members of the general public were involved in the planning process. Section 3 profiles the Archer County's population and economy.

Sections 4 through 15 present a hazard overview and information on individual natural hazards in the planning area. The hazards generally appear in order of priority based on potential losses to life and property, and other community concerns. For each hazard, the Plan presents a description of the

hazard, a list of historical hazard events, and the results of the vulnerability and risk assessment process.

Section 16 presents hazard mitigation goals and objectives. Section 17 presents hazard mitigation actions for Archer County and the participating jurisdictions. Section 18 identifies Plan maintenance mechanisms.

The list of planning team members and stakeholders is located in Appendix A. Public survey results are analyzed and presented in Appendix B. Appendix C contains a detailed list of critical facilities for the area, and Appendix D is dam locations. Appendix E contains information regarding workshops and meeting documentation. Capability Assessment results for participating jurisdictions within Archer County and NRPC are located in Appendix F.³

-

³ Information contained in some of these appendices are exempt from public release under the Freedom of Information Act (FOIA).

SECTION 2: PLANNING PROCESS

Plan Preparation and Development	1
Overview of the Plan	1
Planning Team	2
Planning Process	4
Kickoff Workshop	4
Hazard Identification	5
Risk Assessment	5
Mitigation Review and Development	5
Review and Incorporation of Existing Plans	6
Review	6
Incorporation of Existing Plans into the HMAP Process	7
Incorporation of the HMAP into Other Planning Mechanisms	7
Plan Review and Plan Update	g
Timeline for Implementing Mitigation Actions	g
Public and Stakeholder Involvement	10
Stakeholder Involvement	10
Public Meetings	12
Public Participation Survey	12

PLAN PREPARATION AND DEVELOPMENT

Hazard mitigation planning involves coordination with various constituents and stakeholders to develop a more disaster-resistant community. Section 2 provides an overview of the planning process including the identification of key steps and a detailed description of how stakeholders and the public were involved.

Overview of the Plan

The Nortex Regional Planning Commission (NRPC) hired H2O Partners, Inc. (Consultant Team), to provide technical support and oversee the development of the Archer County Hazard Mitigation Action Plan 2019. The Consultant Team used the FEMA "Local Mitigation Plan Review Guide" (October 1, 2011), and the "Local Mitigation Planning Handbook" (March 2013) to develop the Plan. The overall planning process is shown in Figure 2-1 below.

Figure 2-1. Mitigation Planning Process

Organize
Resources
and Assess
Capability

Identify and
Assess
Risks

Develop
Mitigation
Strategies

Implement
Actions and
Evaluate
Progress

NRPC, participating jurisdictions within Archer County, and the Consultant Team met in June 2018 to begin organizing resources, identify Planning Team members, and conduct a Capability Assessment.

Planning Team

Key members of H2O Partners, Inc. developed the Plan in conjunction with the Planning Team. The Planning Team was established using a direct representation model. Some of the responsibilities of the Planning Team included: completing Capability Assessment surveys, providing input regarding the identification of hazards, identifying mitigation goals, and developing mitigation strategies. An Executive Planning Team consisting of key personnel from each of the participating jurisdictions within Archer County, shown in Table 2-1, was formed to coordinate planning efforts and request input and participation in the planning process. Table 2-2 reflects the Advisory Planning Team, consisting of additional representatives from area organizations and departments from the participating jurisdictions within Archer County that participated throughout the planning process.

Table 2-1. Executive Planning Team

ORGANIZATION / DEPARTMENT	TITLE
Nortex Regional Planning Commission	Emergency Planning Director
Nortex Regional Planning Commission	Emergency Planner
Nortex Regional Planning Commission	Executive Director
Archer County	County Judge

ORGANIZATION / DEPARTMENT	TITLE
Archer County	Emergency Management Coordinator
City of Holliday	Mayor
Holliday ISD	Superintendent
Town of Lakeside City	Mayor
Town of Megargel	Mayor
City of Scotland	Mayor
Town of Windthorst	Mayor

Table 2-2. Advisory Planning Team

ORGANIZATION / DEPARTMENT	TITLE
Archer County	Court Coordinator
City of Holliday	City Secretary
Town of Lakeside City	City Administrator
Town of Lakeside City	Administrative Assistant
Town of Windthorst	City Administrator

Additionally, a Stakeholder Group was invited to participate in the planning process via e-mail. The Consultant Team, Planning Teams, and Stakeholder Group coordinated to identify mitigation goals, and develop mitigation strategies and actions for the Plan. Appendix A provides a complete listing of all participating Planning Team members and stakeholders from participating jurisdictions within Archer County by organization and title.

Based on results of completed Capability Assessment, participating jurisdictions within Archer County described methods for achieving future hazard mitigation measures by expanding existing capabilities. For example, several of the jurisdictions do not have a community wildfire protection plan in place. Other options for improving capabilities include the following:

- Establishing Planning Team members with the authority to monitor the Plan and identify grant funding opportunities for expanding staff.
- ldentifying opportunities for cross-training or increasing the technical expertise of staff by attending free training available through FEMA and the Texas Division of Emergency Management (TDEM) by monitoring classes and availability through preparingtexas.org.
- > Reviewing current floodplain ordinances for opportunities to increase resiliency such as modifying permitting or building codes.
- ➤ Developing ordinances that will require all new developments to conform to the highest mitigation standards.

Sample hazard mitigation actions developed with similar hazard risk were shared at the meetings. These important discussions resulted in development of multiple mitigation actions that are included in the Plan to further mitigate risk from natural hazards in the future.

The Planning Team developed hazard mitigation actions for mitigating risk from all of the hazards including potential flooding, hail, and extreme heat. The actions include but are not limited to drainage improvement projects, hardening critical facilities and installing generators, and educating citizens to practice hazard mitigation techniques.

Planning Process

The process used to prepare the Plan followed the four major steps included at Figure 2-1. After the Planning Team was organized, a capability assessment was developed and distributed at the Kick-Off Workshop. Hazards were identified and assessed, and results associated with each of the hazards were provided at the Risk Assessment Workshop. Based on Archer County's identified vulnerabilities, specific mitigation strategies were discussed and developed at the Mitigation Strategy Workshop. Finally, Plan maintenance and implementation procedures were developed and are included in Section 18. Participation of Planning Team members, stakeholders, and the public at each of the workshops is documented in Appendix E.

At the Plan development workshops held throughout the planning process described herein, the following factors were taken into consideration:

- > The nature and magnitude of risks currently affecting the community;
- Hazard mitigation goals to address current and expected conditions;
- > Whether current resources will be sufficient for implementing the Plan;
- Implementation problems, such as technical, political, legal, and coordination issues that may hinder development;
- Anticipated outcomes; and
- ➤ How participating jurisdictions within Archer County, agencies, and partners will participate in implementing the Plan.

Kickoff Workshop

The Kickoff Workshop was held at the Archer County Courthouse in Archer City on June 19, 2018. The initial workshop informed participating officials and key department personnel about how the planning process pertained to their distinct roles and responsibilities and engaged stakeholder groups including, but not limited to Independent School Districts and surrounding Counties. In addition to the kickoff presentation, participants received the following information:

- Project overview regarding the planning process;
- Public survey access information:
- Hazard Ranking form; and
- Capability Assessment survey for completion.

A risk ranking exercise was conducted at the Kickoff Workshop to get input from the Planning Team and stakeholders pertaining to various risks from a list of natural hazards affecting the planning area. Participants ranked hazards high to low in terms of perceived level of risk, frequency of occurrence, and potential impact.

Hazard Identification

At the Kickoff Workshop, and through e-mail and phone correspondence, the Planning Team conducted preliminary hazard identification. The Planning Team in coordination with the Consultant Team reviewed and considered a full range of natural hazards. Once identified, the teams narrowed the list to significant hazards by reviewing hazards affecting the area as a whole, the 2018 State of Texas Hazard Mitigation Plan, and initial study results from reputable sources such as federal and state agencies. Based on this initial analysis, the teams identified a total of eleven natural hazards which pose a significant threat to the planning area.

RISK ASSESSMENT

An initial risk assessment for participating jurisdictions within Archer County was completed in October 2018 and results were presented to Planning Team members at the Risk Assessment Workshop held on October 23, 2018. At the workshop, the characteristics and consequences of each hazard were evaluated to determine the extent to which the planning area would be affected in terms of potential danger to property and citizens.

Property and crop damages were estimated by gathering data from the National Centers for Environmental Information (NCEI) and National Oceanic and Atmospheric Administration (NOAA). The assessment also examined the impact of various hazards on the built environment, including general building stock, critical facilities, lifelines, and infrastructure. The resulting risk assessment profiled hazard events, provided information on previous occurrences, estimated probability of future events, and detailed the spatial extent and magnitude of impact on people and property. Each participant at the Risk Assessment Workshop was provided a risk ranking sheet that asked participants to rank hazards in terms of the probability or frequency of occurrence, extent of spatial impact, and the magnitude of impact. The results of the ranking sheets identified unique perspectives on varied risks throughout the planning area.

The assessments were also used to set priorities for hazard mitigation actions based on potential loss of lives and dollar losses. A hazard profile and vulnerability analysis for each of the hazards can be found in Sections 4 through 15.

MITIGATION REVIEW AND DEVELOPMENT

Developing the Mitigation Strategy for the Plan involved identifying mitigation goals and new mitigation actions. A Mitigation Workshop was held at the Young County Courthouse in Graham on January 22, 2019. In addition to the Planning Team, stakeholder groups were invited to attend the workshop. Regarding hazard mitigation actions, workshop participants emphasized the desire for flood and wildfire projects. Additionally, the participating jurisdictions were proactive in identifying mitigation actions to lessen the risk of all the identified hazards included in the Plan.

An inclusive and structured process was used to develop and prioritize new hazard mitigation actions for the Plan. The prioritization method was based on FEMA's STAPLE+E criteria and included social, technical, administrative, political, legal, economic, and environmental considerations. As a result, each Planning Team Member assigned an overall priority to each hazard mitigation action. The overall priority of each action is reflected in the hazard mitigation actions found in Section 17.

Planning Team Members then developed action plans identifying proposed actions, costs and benefits, the responsible organization(s), effects on new and existing buildings, implementation schedules, priorities, and potential funding sources.

Specifically, the process involved:

- Listing optional hazard mitigation actions based on information collected from previous plan reviews, studies, and interviews with federal, state, and local officials. Workshop participants reviewed the optional mitigation actions and selected actions that were most applicable to their area of responsibility, cost-effective in reducing risk, easily implemented, and likely to receive institutional and community support.
- Workshop participants inventoried federal and state funding sources that could assist in implementing the proposed hazard mitigation actions. Information was collected, including the program name, authority, purpose of the program, types of assistance and eligible projects, conditions on funding, types of hazards covered, matching requirements, application deadlines, and a point of contact.
- Planning Team Members considered the benefits that would result from implementing the hazard mitigation actions compared to the cost of those projects. Although detailed costbenefit analyses were beyond the scope of the Plan, Planning Team Members utilized economic evaluation as a determining factor between hazard mitigation actions.
- Planning Team Members then selected and prioritized mitigation actions.

Hazard mitigation actions identified in the process were made available to the Planning Team for review. The draft Plan was made available to the general public for review on participating jurisdictions' websites, with the chance to comment via sending an email.

REVIEW AND INCORPORATION OF EXISTING PLANS

Review

Background information utilized during the planning process included various studies, plans, reports, and technical information from sources such as FEMA, the United States Army Corps of Engineers (USACE), the U.S. Fire Administration, National Oceanic and Atmospheric Administration (NOAA), the Texas Water Development Board (TWDB), the Texas Commission on Environmental Quality (TCEQ), the Texas State Data Center, Texas Forest Service, the Texas Division of Emergency Management (TDEM), and local hazard assessments and plans. Section 4 and the hazard-specific sections of the Plan (Sections 5-15) summarize the relevant background information.

Specific background documents, including those from FEMA, provided information on hazard risk, hazard mitigation actions currently being implemented, and potential mitigation actions. Previous hazard events, occurrences, and descriptions were identified through NOAA's National Centers for Environmental Information (NCEI). Results of past hazard events were found through searching the NCEI. The USACE studies were reviewed for their assessment of risk and potential projects in the region. State Data Center documents were used to obtain population projections. The State Demographer webpages were reviewed for population and other projections and included in Section 3 of the Plan. Information from the Texas Forest Service was used to appropriately rank the wildfire hazard, and to help identify potential grant opportunities. Materials from FEMA and TDEM were reviewed for guidance on Plan development requirements.

Incorporation of Existing Plans into the HMAP Process

A Capability Assessment was completed by key departments from the participating jurisdictions within Archer County which provided information pertaining to existing plans, policies, ordinances and regulations to be integrated into the goals and objectives of the Plan. The relevant information was included in a master Capability Assessment, Appendix F.

Existing projects and studies were utilized as a starting point for discussing hazard mitigation actions among Planning and Consultant Team members. For example, a communication plan for the fire department was reviewed to evaluate the capability to alert the townspeople of impending hazards. Additionally, policies and ordinances were reviewed by several of the participating jurisdictions. These jurisdictions have included actions to develop and implement routine debris clearing program and restrict future development in high risk areas. Other plans were reviewed, such as Emergency Operations Plans and Capital Improvement Plans, to identify any additional mitigation actions. Finally, the 2018 State of Texas Hazard Mitigation Plan, developed by TDEM, was discussed in the initial planning meeting in order to develop a specific group of hazards to address in the planning effort. The 2018 State Plan was also used as a guidance document, along with FEMA materials, in the development of the Archer County Hazard Mitigation Action Plan 2019.

Incorporation of the HMAP into Other Planning Mechanisms

Planning Team members will integrate implementation of the Plan with other planning mechanisms for Archer County, such as the Emergency Operations Plan. Existing plans for participating jurisdictions will be reviewed and incorporated into the Plan, as appropriate. This section discusses how the Plan will be implemented by the participating jurisdictions within Archer County. It also addresses how the Plan will be evaluated and improved over time, and how the public will continue to be involved in the hazard mitigation planning process.

Participating jurisdictions within Archer County will be responsible for implementing hazard mitigation actions contained in Section 17. Each hazard mitigation action has been assigned to a specific department within each participating jurisdiction that is responsible for tracking and implementing the action.

A funding source has been listed for each identified hazard mitigation action and may be utilized to implement the action. An implementation time period has also been assigned to each hazard mitigation action as an incentive and to determine whether actions are implemented on a timely basis.

Participating jurisdictions within Archer County will integrate hazard mitigation actions contained in the Plan with existing planning mechanisms such as Subdivision Regulations, Emergency Operations or Management Plans, Evacuation Plans, and other local and area planning efforts. Archer County will work closely with area organizations to coordinate implementation of hazard mitigation actions that benefit the planning area in terms of financial and economic impact.

Upon formal adoption of the Plan, Planning Team members from the participating jurisdictions will review existing plans along with building codes to guide development and ensure that hazard mitigation actions are implemented. Each of the jurisdictions will be responsible for coordinating periodic review of the Plan with members of the Advisory Planning Team to ensure integration of

hazard mitigation strategies into these planning mechanisms and codes. The Planning Team will also conduct periodic reviews of various existing planning mechanisms and analyze the need for any amendments or updates in light of the approved Plan. Participating jurisdictions within Archer County will ensure that future long-term planning objectives will contribute to the goals of the Plan to reduce the long-term risk to life and property from moderate and high-risk hazards. Within one year of formal adoption of the Plan, existing planning mechanisms will be reviewed and analyzed as they pertain to the Plan.

Planning Team members will review and revise, as necessary, the long-range goals and objectives in its strategic plan and budgets to ensure that they are consistent with the Plan.

Furthermore, Archer County will work with neighboring jurisdictions to advance the goals of the Plan as it applies to ongoing, long-range planning goals and actions for mitigating risk to natural hazards throughout the planning area.

Table 2-3 identifies types of planning mechanisms and examples of methods for incorporating the Plan into other planning efforts.

Table 2-3. Examples of Methods of Incorporation

Planning Mechanism	Incorporation of Plan
Annual Budget Review	Various departments and key personnel that participated in the planning process for participating jurisdictions within Archer County will review the Plan and mitigation actions therein when conducting their annual budget review. Allowances will be made in accordance with grant applications sought, and mitigation actions that will be undertaken, according to the implementation schedule of the specific action.
Capital Improvement Plans	Participating jurisdictions within Archer have a Capital Improvement Plan (CIP) in place. Prior to any revisions to the CIP, County, City, and Town departments, including ISDs, will review the risk assessment and mitigation strategy sections of the HMAP, as limiting public spending in hazardous zones is one of the most effective long-term mitigation actions available to local governments.
Comprehensive Plans	Since comprehensive plans involve developing a unified vision for a community, the mitigation vision and goals of the Plan will be reviewed in the development or revision of a Comprehensive Plan.
Floodplain Management Plans	Floodplain management plans include preventative and corrective actions to address the flood hazard. Therefore, the actions for flooding, and information found in Section 13 of this Plan discussing the people

Planning Mechanism	Incorporation of Plan
	and property at risk to flood, will be reviewed and revised when participating jurisdictions within Archer County update their management plans or develop new plans.
Grant Applications	The Plan will be evaluated by participating jurisdictions within Archer County when grant funding is sought for mitigation projects. If a project is not in the Plan, an amendment may be necessary to include the action in the Plan.
Regulatory Plans	Currently, participating jurisdictions within Archer County have regulatory plans in place, such as Emergency Management Plans, Economic Development, and Evacuation Plans. The Plan will be consulted when County, City, and Town departments, including ISDs, review or revise their current regulatory planning mechanisms, or in the development of regulatory plans that are not currently in place.

Appendix F provides an overview of Planning Team members' existing planning and regulatory capabilities to support implementation of mitigation strategy objectives. Appendix F also provides further analysis of how each intends to incorporate hazard mitigation actions into existing plans, policies, and the annual budget review as it pertains to prioritizing grant applications for funding and implementation of identified hazard mitigation projects.

It should be noted for the purposes of the Plan that the HMAP has been used as a reference when reviewing and updating all plans and ordinances for the entire planning area, including all participating jurisdictions. The Emergency Management Plans developed independently by Archer County, Town of Lakeside City, Town of Megargel, Town of Windthorst and Holliday ISD are updated every 5 years and incorporates goals, objectives and actions identified in the mitigation plan.

Plan Review and Plan Update

As with the development of Plan, NRPC and participating jurisdictions within Archer County will oversee the review and update process for relevance and to make necessary adjustments. At the beginning of each fiscal year, Planning Team Members will meet to evaluate the Plan and review other planning mechanisms to ensure consistency with long-range planning efforts. In addition, planning participants will also meet twice a year, by conference call or presentation, to re-evaluate prioritization of the hazard mitigation actions.

TIMELINE FOR IMPLEMENTING MITIGATION ACTIONS

Both the Executive Planning Team (Table A-1, Appendix A) and the Advisory Planning Team (Table A-2, Appendix A) will engage in discussions regarding a timeframe for how and when to implement

each hazard mitigation action. Considerations include when the action will be started, how existing planning mechanisms' timelines affect implementation, and when the action should be fully implemented. Timeframes may be general, and there will be short, medium, and long-term goals for implementation based on prioritization of each action, as identified on individual Hazard Mitigation Action worksheets included in the Plan for participating jurisdictions within Archer County.

Both the Executive and Advisory Planning Team will evaluate and prioritize the most suitable hazard mitigation actions for the community to implement. The timeline for implementation of actions will partially be directed by participating jurisdictions' comprehensive planning process, budgetary constraints, and community needs. Participating jurisdictions within Archer County are committed to addressing and implementing hazard mitigation actions that may be aligned with and integrated into the Plan.

Overall, the Planning Team is in agreement that goals and actions of the Plan shall be aligned with the timeframe for implementation of hazard mitigation actions with respect to annual review and updates of existing plans and policies.

PUBLIC AND STAKEHOLDER INVOLVEMENT

An important component of hazard mitigation planning is public participation and stakeholder involvement. Input from individual citizens and the community as a whole provides the Planning Team with a greater understanding of local concerns and increases the likelihood of successfully implemented hazard mitigation actions. If citizens and stakeholders, such as local businesses, non-profits, hospitals, and schools are involved, they are more likely to gain a greater appreciation of the risks that hazards may present in their community and take steps to reduce or mitigate their impact.

The public was involved in the development of the Archer County Hazard Mitigation Action Plan 2019 at different stages prior to official Plan approval and adoption. Public input was sought using three methods: (1) open public meetings; (2) survey instruments; and (3) making the draft Plan available for public review at participating jurisdictions' websites.

The draft Plan was made available to the general public for review and comment on participating jurisdictions' websites. The public was notified at the public meetings that the draft Plan would be available for review. No feedback was received on the draft Plan, although it was given on the public survey, and all relevant information was incorporated into the Plan. Public input was utilized to assist in identifying hazards that were of most concern to the citizens of the County and what actions they felt should be included and prioritized.

The Plan will be advertised and posted on Archer County and participating jurisdictions' websites upon approval from FEMA, and a copy will be kept at the Archer County courthouse.

Stakeholder Involvement

Stakeholder involvement is essential to hazard mitigation planning since a wide range of stakeholders can provide input on specific topics and from various points of view. Throughout the planning process, members of community groups, local businesses, neighboring jurisdictions, schools, and hospitals were invited to participate in development of the Plan. The Stakeholder Group (Table A-3 in Appendix

A, and Table 2-4, below), included a broad range of representatives from both the public and private sector and served as a key component in NRPC's outreach efforts for development of the Plan. Documentation of stakeholder meetings is found in Appendix E. A list of organizations invited to attend via e-mail is found in Table 2-4.

Table 2-4. Stakeholder Working Group

AGENCY	TITLE	PARTICIPATED
City of Archer City	Mayor	
City of Archer City	Clerk	Χ
City of Archer City	City Manager	
City of Archer City	City Secretary	
Baylor County	County Judge	Χ
Baylor County	Emergency Management Coordinator	Χ
Clay County	County Judge	X
Clay County	Emergency Management Coordinator	
Cottle County	County Judge / EMC	
Foard County	County Judge	
Hardeman County	County Judge	
Hardeman County	Emergency Management Coordinator	
Jack County	County Judge	Χ
Jack County	Emergency Management Coordinator	Χ
Montague County	County Judge	
Montague County	Emergency Management Coordinator	
Wilbarger County	County Judge	
Wilbarger County	Emergency Management Coordinator	
Young County	County Judge	Χ
Young County	Emergency Management Coordinator	Χ
Archer City ISD	Superintendent	
Iowa Park ISD	Superintendent	
Windthorst ISD	Superintendent	

AGENCY	TITLE	PARTICIPATED
Texas Division of Emergency Management	District Coordinator	Χ

Stakeholders and participants from neighboring communities that attended the Planning Team and public meetings played a key role in the planning process. For example, thunderstorm wind was one of the concerns to stakeholders, so participating jurisdictions included actions to require tie-downs for mobile homes and of propane tanks.

Public Meetings

A series of public meetings were held throughout the NRPC planning area to collect public and stakeholder input. Topics of discussion included the purpose of hazard mitigation, discussion of the planning process, and types of natural hazards. Each participating jurisdiction within Archer County released information regarding the public meetings in their area to increase public participation in the Plan development process, through posting on their website, on social media sources including Facebook and Twitter, through the local media, and/or posting the information on bulletin boards in public facilities. A sampling of these notices can be found in Appendix E, along with the documentation on the public meetings. Representatives from area neighborhood associations and area residents were invited to participate.

Public meetings were held on the following dates and locations:

- ➤ June 18, 2018, Nortex Regional Planning Commission, Suite 200
- October 22, 2018, Nortex Regional Planning Commission, Suite 200
- > January 22, 2019, Young County Courthouse

PUBLIC PARTICIPATION SURVEY

In addition to public meetings, the Planning and Consultant Teams developed a public survey designed to solicit public input during the planning process from citizens and stakeholders and to obtain data regarding the identification of any potential hazard mitigation actions or problem areas. The survey was promoted by local officials and a link to the survey was posted on participating jurisdictions' websites. A total of 184 surveys were completed online. The survey results are analyzed in Appendix B. Participating jurisdictions within Archer County reviewed the input from the surveys and decided which information to incorporate into the Plan as hazard mitigation actions. For example, many citizens mentioned concerns about tornadoes and suggested improving the emergency notification system and/or sirens. In response, several actions were added to the Plan to enhance an area-wide telephone Emergency Notification System ("Reverse 911"), and to acquire and distribute NOAA weather radios to improve early warning.

SECTION 3: COUNTY PROFILE

Overview	1
Population and Demographics	4
Holliday ISD	5
NRPC	5
Population Growth	5
Future Development	6
Economic Impact	7
Existing and Future Land Use and Development Trends	7

OVERVIEW

Archer County was separated from Clay County in 1858 and is named in honor of Republic of Texas commissioner Branch Tanner Archer. No settlers had yet arrived. By 1875, however, the United States Army had driven all of the Indians from North Texas and the area was open to settlement.

In 1879 famors combined with the small ranchers in Archer County and presented a petition to the commissioners' court of Clay County calling for the political organization of Archer County. Larger cattle interests, bitterly opposed to organization, protested and delayed the process, but in the spring of 1880 the court ordered an election. Archer County was organized on July 27, 1880.

Railroads played an important role in attracting settlers to the country during the late nineteenth and early twentieth centuries. In 1890 the Wichita Valley Railway crossed northern Archer County, giving rise to the towns of Holliday, Mankins, and Dundee. In 1908 the Wichita Falls and Southern Railway pushed south through Archer City on its way to the coal supply of Newcastle in Young County. In 1909 the Henrietta and Southwestern began to serve Scotland and Archer City, and the next year the Gulf, Texas and Western built through Megargel on its way to Seymour. This railroad construction helped to tie the county to the national marketplace, and encouraged immigration into the area.

The Big Wichita, the Little Wichita, the West Fork of the Trinity, and the Brazos rivers drain Archer County. The Big Wichita River touches the county's northwestern corner, and the diversion dam of the Wichita Valley irrigation system is located at this point. Lakes Wichita, Kickapoo, and Arrowhead furnish soft water for county towns as well as Wichita Falls. The county comprises of the Central Rolling Red Plains, Central Rolling Red Prairies, and Western Cross Timbers. Soils range from sandy loams and clays to stony soil on the plains and prairies and sand or loams in the timbers. Major deposits of oil and gas, copper deposits, and beds of sand and gravel make up the natural resources of this generally agricultural county.

Nortex Regional Planning Commission (NRPC) is a region-wide voluntary association of local governments. Its service area is 9,461 square miles and contains approximately 224,336 people.

NRPC's mission is to serve its members as the instrument of local government cooperation and coordination for the purpose of improving the health, safety, and general welfare of their citizens.

Figure 3-1 shows the general location of Archer County and the participating jurisdictions.

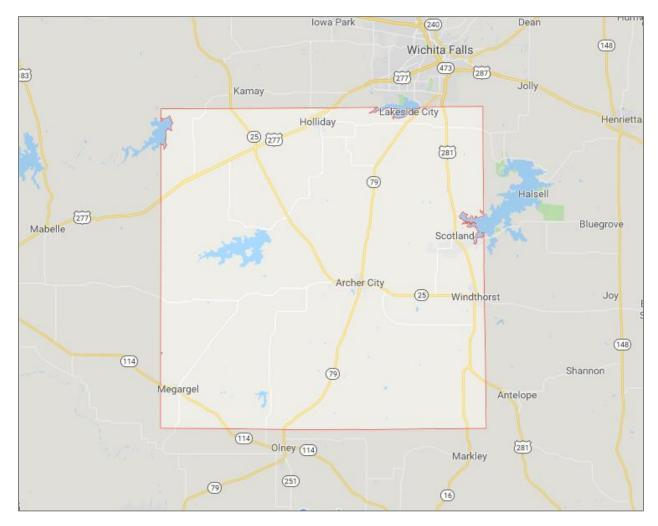


Figure 3-1. Location of Archer County

Figure 3-2 shows the participating jurisdictions within Archer County that are covered in the risk assessment analysis of the Plan.

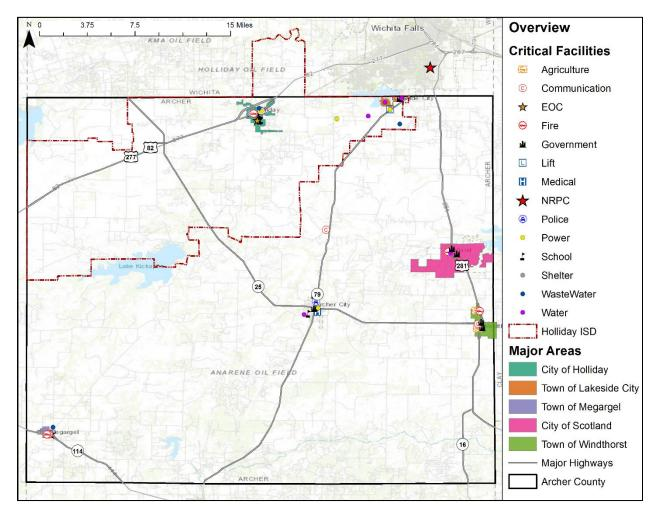


Figure 3-2. Archer County Planning Area

Provided in Table 3-1 below is a listing of the jurisdictions in Archer County that participated in the Archer County Hazard Mitigation Action Plan 2019.

Table 3-1. Participating Jurisdictions

PARTICIPATING JURISDICTIONS
Archer County
City of Holliday
Holliday ISD
Town of Lakeside City
Town of Megargel
City of Scotland
Town of Windthorst
Nortex Regional Planning Commission

POPULATION AND DEMOGRAPHICS

In the official Census population count, as of April 1, 2010, Archer County has a population of 9,054 residents. By July 2018, the population was estimated at 8,786. Table 3-2 provides the population distribution by jurisdiction within Archer County based on the 2010 Census information.¹

Between official U.S. Census population counts, the estimate uses a formula based on new residential building permits and household size. It is simply an estimate and there are many variables involved in achieving an accurate estimation of people living in a given area at a given time.

Table 3-2. Population Distribution by Jurisdiction

JURISDICTION	TOTAL 2010	PERCENTAGE	ESTIMATED VULNERABLE OR SENSITIVE POPULATIONS			
JUNISDICTION	POPULATION	PERCENTAGE	Over 65	Under 5	Below Poverty Level	
City of Holliday	1,758	19.42%	255	89	292	
Town of Lakeside City	997	11.01%	145	71	10	
Town of Megargel	203	2.24%	33	10	25	
City of Scotland	501	5.53%	58	48	62	
Town of Windthorst	409	4.52%	89	12	24	
Unincorporated Archer County	5,186	57.28%	867	188	356	

¹ Source: https://www.census.gov/quickfacts/fact/table/archercountytexas/PST120218

JURISDICTION	TOTAL 2010	PERCENTAGE	ESTIMATED VULNERABLE OR SENSITIVE POPULATIONS			
	POPULATION	PERCENTAGE	Over 65	Under 5	Below Poverty Level	
Archer County Total	9,054	100%	1,447	418	769	

Holliday ISD

Holliday ISD is a Pre-K – 12 Public School serving Northern Archer and Southwestern Wichita Counties located in Holliday Texas. The mission of Holliday ISD is to provide a world class education for all students in a culture of academic and extracurricular excellence. Provided in Table 3-3 is the number of people employed by the ISD, along with the number of students that the district serves. Holliday ISD provides pre-school services for children under the age of 5.

Table 3-3. Holliday ISD Population

INDEPENDENT SCHOOL DISTRICT	EMPLOYEES	STUDENTS	ESTIMATED VULNERABLE OR SENSITIVE POPULATIONS	
	L 101210	3135EN13	Children (Under 5)	
Holliday ISD	120	1,050	40	

NRPC

Nortex Regional Planning Commission has 33 employees with 28 employees traveling on a regular basis.

Population Growth

The official 2010 Archer County population is 9,054. Overall, Archer County experienced an increase in population between 1980 and 2010 by 24.61%, or an increase by 1,788. The City of Holliday, Town of Lakeside City, City of Scotland, and unincorporated Archer County experienced an increase in their population from 1980 to 2010, while Town of Megargel experienced a decrease in population, and Town of Windthorst saw no increase or decrease in population. Between 2000 and 2010, Town of Megargel and Town of Windthorst experienced a decrease in population, while the rest of the participating jurisdictions experienced an increase in population. Table 3-4 provides historic growth rates in Archer County.

Table 3-4. Population for Archer County, 1980-2010

JURISDICTIONS	1980	1990	2000	2010	POP CHANGE 1980- 2010	PERCENT OF CHANGE	POP CHANGE 2000- 2010	PERCENT OF CHANGE
City of Holliday	1,349	1,475	1,632	1,758	409	30.32%	126	7.72%
Town of Lakeside City	515	865	984	997	482	93.59%	13	1.32%
Town of Megargel	381	244	248	203	-178	-46.72%	-45	-18.15%
City of Scotland	367	490	438	501	134	36.51%	63	14.38%
Town of Windthorst	409	367	440	409	0	0%	-31	-7.05%
Unincorporated Archer County	4,245	4,532	5,112	5,186	941	22.17%	74	1.45%
Archer County	7,266	7,973	8,854	9,054	1,788	24.61%	200	2.26%

FUTURE DEVELOPMENT

To better understand how future growth and development in the County might affect hazard vulnerability, it is useful to consider population growth, occupied and vacant land, the potential for future development in hazard areas, and current planning and growth management efforts. This section includes an analysis of the projected population change and economic impacts.

Population projections from 2010 to 2040 are listed in Table 3-5, as provided by the Office of the State Demographer, Texas State Data Center, and the Institute for Demographic and Socioeconomic Research. Population projections are based on a 0.5 scenario growth rate, which is 50 percent of the population growth rate that occurred during 2000-2010. This information is only available at the County level; however, the population projection shows an increase in population density for the County, which would mean overall growth for the County.

Table 3-5. Archer County Population Projections

	2010		2020		2030		2040		
	LAND		Population						
County	ty AREA (SQ MI) Tota	Total Number	Density (Land Area, SQ MI)						
Archer	903	9,054	10.03	9,431	10.44	9,910	10.97	10,069	11.15

ECONOMIC IMPACT

Building and maintaining infrastructure depends on the economy, and therefore, protecting infrastructure from risk due to natural hazards in the planning area is important to the participating jurisdictions within Archer County. Whether it's expanding culverts under a road that washes out during flash flooding, shuttering a fire station, or flood-proofing a wastewater facility, infrastructure must be mitigated from natural hazards in order to continue providing essential utility and emergency response services in a fast-growing planning area.

Major employers in the area are critical to the health of the economy, as well as effective transportation connectivity. NRPC facilitates regional public transportation planning by defining the needs for public transportation, assisting in the development of public transportation providers, promoting coordination of services to eliminate duplication and facilitating the sharing of resources and services to meet the public transportation needs of the region.

NRPC brings together regional economic development organizations to analyze the regional economy, establish regional goals and objectives and implement a regional plan of action, identify opportunities and assist in the local economic development efforts.

EXISTING AND FUTURE LAND USE AND DEVELOPMENT TRENDS

Comprehensive or Master Plans are part of a continuous process to provide an environment for the citizens and to consider the general desire of the community to conserve, preserve, and protect the natural environment. These plans are used to guide individuals in making decisions which affect the community with the understanding of the long term effects.

Holliday ISD has put together a Strategic Plan 2019 in order to drive continued success and improvement of the District's programs and results. Among the goals of this strategic plan is to develop a clear sense for the District's future growth. The analysis that went into the plan represented a forward-looking initiative of the District's elected and appointed leaders to exercise strategic foresight as they grapple with the issues of addressing growth, the changes that growth will bring, and the desire of the Holliday community to preserve the things that have made the District special over many years.

SECTION 4: RISK OVERVIEW

Hazard Description	′
Natural Hazards and Climate Change	4
Overview of Hazard Analysis	4

HAZARD DESCRIPTION

Section 4 is the first phase of the Risk Assessment, providing background information for the hazard identification process and descriptions for the hazards identified. The Risk Assessment continues with Sections 5 through 15, which include hazard descriptions and vulnerability assessments.

Upon a review of the full range of natural hazards suggested under FEMA planning guidance, participating jurisdictions within Archer County identified eleven natural hazards that are addressed in the Hazard Mitigation Plan. Of the hazards identified, ten natural hazards and one quasitechnological hazard (dam failure) were identified as significant, as shown in Table 4-1. The hazards were identified through input from Planning Team members and a review of the current 2018 State of Texas Hazard Mitigation Plan (State Plan). Readily available online information from reputable sources such as federal and state agencies were also evaluated and utilized to supplement information as needed.

In general, there are three main categories of hazards: atmospheric, hydrologic, and technological. Atmospheric hazards are events or incidents associated with weather generated phenomenon. Atmospheric hazards that have been identified as significant for the Planning Area include extreme heat, hail, lightning, thunderstorm wind, tornado, and winter storm (Table 4-1).

Hydrologic hazards are events or incidents associated with water related damage and account for over 75 percent of Federal disaster declarations in the United States. Hydrologic hazards identified as significant for the planning area include flood and drought.

Technological hazards refer to the origins of incidents that can arise from human activities, such as the construction and maintenance of dams. They are distinct from natural hazards primarily because they originate from human activity. The risks presented by natural hazards may be increased or decreased as a result of human activity, however they are not inherently human-induced. Therefore, dam failure is classified as a quasi-technological hazard and referred to as "technological," in Table 4-1 for purposes of description.

For the Risk Assessment, the earthquake and wildfire hazards are considered "other," since these hazards are not considered atmospheric, hydrologic, nor technological.

¹ While dam failure is generally considered a quasi-technological hazard, it is profiled in the Plan as a natural hazard, i.e. a breach caused by extensive rainfall or flooding or from an earthquake.

Table 4-1. Hazard Descriptions

HAZARD	DESCRIPTION	
ATMOSPHERIC		
Extreme Heat	Extreme heat is the condition whereby temperatures hover ten degrees or more above the average high temperature in a region for an extended period of time.	
Hail	Hailstorms are a potentially damaging outgrowth of severe thunderstorms. Early in the developmental stages of a hailstorm, ice crystals form within a low-pressure front due to the rapid rising of warm air into the upper atmosphere and subsequent cooling of the air mass.	
Lightning	Lightning is a sudden electrostatic discharge that occurs during an electrical storm. This discharge occurs between electrically charged regions of a cloud, between two clouds, or between a cloud and the ground.	
Thunderstorm Wind	A thunderstorm occurs when an observer hears thunder. Radar observers use the intensity of the radar echo to distinguish between rain showers and thunderstorms. Lightning detection networks routinely track cloud-to-ground flashes, and therefore thunderstorms.	
Tornado	A tornado is a violently rotating column of air that has contact with the ground and is often visible as a funnel cloud. Its vortex rotates cyclonically with wind speeds ranging from as low as 40 mph to as high as 300 mph. The destruction caused by tornadoes ranges from light to catastrophic, depending on the location, intensity, size, and duration of the storm.	
Winter Storm	Severe winter storms may include snow, sleet, freezing rain, or a mix of these wintry forms of precipitation. Blizzards, the most dangerous of all winter storms, combine low temperatures, heavy snowfall, and winds of at least 35 miles per hour, reducing visibility to only a few yards. Ice storms occur when moisture falls and freezes immediately upon impact on trees, power lines, communication towers, structures, roads, and other hard surfaces. Winter storms and ice storms can down trees, cause widespread power outages, damage property, and cause fatalities and injuries to human life.	
HYDROLOGIC		
Drought	A prolonged period of less than normal precipitation such that the lack of water causes a serious hydrologic imbalance. Common effects of drought include crop failure, water supply shortages, and fish and wildlife mortality.	

HAZARD	DESCRIPTION	
Flood	The accumulation of water within a body of water, which results in the overflow of excess water onto adjacent lands, usually floodplains. The floodplain is the land adjoining the channel of a river, stream, ocean, lake, or other watercourse or water body that is susceptible to flooding. Most floods fall into the following three categories: riverine flooding, coastal flooding, and shallow flooding.	
OTHER		
Earthquake	An earthquake is the sudden, rapid, shaking of the earth, caused by the breaking and shifting of subterranean rock as it releases strain that has accumulated over a long time. Initial mild shaking may strengthen and become extremely violent within seconds.	
Wildfire	A wildfire is an uncontrolled fire burning in an area of vegetative fuels such as grasslands, brush, or woodlands. Heavier fuels with high continuity, steep slopes, high temperatures, low humidity, low rainfall, and high winds all work to increase the risk for people and property located within wildfire hazard areas or along the urban/wildland interface. Wildfires are part of the natural management of forest ecosystems, but most are caused by human factors.	
TECHNOLOGICAL		
Dam Failure	Dam failure is the collapse, breach, or other failure of a dam structure resulting in downstream flooding. In the event of a dam failure, the energy of the water stored behind even a small dam is capable of causing loss of life and severe property damage if development exists downstream of the dam.	

Hazards that weren't considered significant and were not included in the Plan are located in Table 4-2, along with the evaluation process used for determining the significance of each of these hazards. Hazards not identified for inclusion at this time may be addressed during future evaluations and updates.

Table 4-2. Other Hazards Deferred

HAZARD CONSIDERED	REASON FOR DETERMINATION
Coastal Erosion	The planning area is not located on the coast, therefore coastal erosion does not pose a risk.
Hurricane	The planning area is not located within 200 miles of the coast; therefore, hurricanes do not pose a risk. Any remnants of a hurricane or tropical storm system would only include thunderstorm winds and rainfall and would be covered under flood or thunderstorm wind mitigation measures.

HAZARD CONSIDERED	REASON FOR DETERMINATION
Land Subsidence	There are no historical occurrences of land subsidence for the planning area and it is located in an area where occurrences are considered rare. There is no history of impact to critical structures, systems, populations or other community assets or vital services as a result of land subsidence and none is expected in the future.
Expansive Soils	There is no history of impact to critical structures, systems, populations or other community assets or vital services as a result of expansive soils and none is expected in the future.

NATURAL HAZARDS AND CLIMATE CHANGE

Climate change is defined as a long-term hazard which can increase or decrease the risk of other weather hazards. It directly endangers property due to sea level rise and biological organisms due to habitat destruction.

Global climate change is expected to exacerbate the risks of certain types of natural hazards impacted through rising sea levels, warmer ocean temperatures, higher humidity, the possibility of stronger storms, and an increase in wind and flood damages due to storm surges. While sea level rise is a natural phenomenon and has been occurring for several thousand years, the general scientific consensus is that the rate has increased in the past 200 years, from 0.5 millimeters per year to 2 millimeters per year.

Texas is considered one of the more vulnerable states in the U.S. to both abrupt climate changes and to the impact of gradual climate changes to the natural and built environments. Mega-droughts can trigger abrupt changes to regional ecosystems and the water cycle, drastically increase extreme summer temperature and fire risk, and reduce availability of water resources, as Texas experienced during 2011-2012.

Paleoclimate records also show that the climate over Texas had large changes between periods of frequent mega-droughts and the periods of mild droughts that Texas is currently experiencing. While the cause of these fluctuations is unclear, it would be wise to anticipate that such changes could occur again, and may even be occurring now.

OVERVIEW OF HAZARD ANALYSIS

The methodologies utilized to develop the Risk Assessment are a historical analysis and a statistical approach. Both methodologies provide an estimate of potential impact by using a common, systematic framework for evaluation.

Records retrieved from National Centers for Environmental Information (NCEI) and National Oceanic and Atmospheric Administration (NOAA) were reported for participating jurisdictions within Archer County. Remaining records identifying the occurrence of hazard events in the planning area and the maximum recorded magnitude of each event were also evaluated.

The use of geographic information system (GIS) technology to identify and assess risks for Archer County, and evaluate community assets and their vulnerability to the hazards.

The four general parameters that are described for each hazard in the Risk Assessment include frequency of return, approximate annualized losses, a description of general vulnerability, and a statement of the hazard's impact.

Frequency of return was calculated by dividing the number of events in the recorded time period for each hazard by the overall time period that the resource database was recording events. Frequency of return statements are defined in Table 4-3, and impact statements are defined in Table 4-4 below.

Table 4-3. Frequency of Return Statements

PROBABILITY	DESCRIPTION
Highly Likely	Event is probable in the next year.
Likely	Event is probable in the next three years.
Occasional	Event is probable in the next five years.
Unlikely	Event is probable in the next ten years.

Table 4-4. Impact Statements

POTENTIAL SEVERITY	DESCRIPTION
Substantial	Multiple deaths. Complete shutdown of facilities for 30 days or more. More than 50 percent of property destroyed or with major damage.
Major	Injuries and illnesses resulting in permanent disability. Complete shutdown of critical facilities for at least two weeks. More than 25 percent of property destroyed or with major damage.
Minor	Injuries and illnesses do not result in permanent disability. Complete shutdown of critical facilities for more than one week. More than 10 percent of property destroyed or with major damage.
Limited	Injuries and illnesses are treatable with first aid. Shutdown of critical facilities and services for 24 hours or less. Less than 10 percent of property destroyed or with major damage.

Each of the hazard profiles includes a description of a general Vulnerability Assessment. Vulnerability is the total of assets that are subject to damages from a hazard, based on historic recorded damages. Assets in the region were inventoried and defined in hazard zones where appropriate. The total amount of damages, including property and crop damages, for each hazard is divided by the total number of assets (building value totals) in that community to determine the percentage of damage that each hazard can cause to the community.

To better understand how future growth and development in the Archer County region might affect hazard vulnerability, it is useful to consider population growth, occupied and vacant land, the potential for future development in hazard areas, and current planning and growth management efforts. Hazard vulnerability for all participating jurisdictions within Archer County was reviewed based on recent development changes that occurred throughout the planning area. Archer County has decreased slightly between 2010 and 2018 according to the U.S. Census Bureau, therefore there has been no significant factors or development trends with a consequential effect or increase in vulnerability to the population, infrastructure and buildings for hazards.

Once loss estimates and vulnerability were known, an impact statement was applied to relate the potential impact of the hazard on the assets within the area of impact.

SECTION 5: DROUGHT

Hazard Description	1
Location	
Extent	
Historical Occurrences	
Significant Events	
Probability of Future Events	
Vulnerability and Impact	
Assessment of Impacts	
ASSESSMENT OF IMPACTS	

HAZARD DESCRIPTION

Drought is a period of time without substantial rainfall that persists from one year to the next. Drought is a normal part of virtually all climatic regions, including areas with high and low average rainfall. Drought is the consequence of anticipated natural precipitation reduction over an extended period of time, usually a season or more in length. Droughts can be classified as meteorological, hydrologic, agricultural, and socioeconomic. Table 5-1 presents definitions for these different types of drought.



Droughts are one of the most complex of all natural hazards as it is difficult to determine their precise beginning or end. In addition, droughts can lead to other hazards such as extreme heat and wildfires. Their impact on wildlife and area farming is enormous, often killing crops, grazing land, edible plants, and even in severe cases, trees. A secondary hazard to drought is wildfire because dying vegetation serves as a prime ignition source. Therefore, a heat wave combined with a drought is a very dangerous situation.

Table 5-1. Drought Classification Definitions¹

METEOROLOGICAL DROUGHT	The degree of dryness or departure of actual precipitation from an expected average or normal amount based on monthly, seasonal, or annual time scales.
HYDROLOGIC DROUGHT	The effects of precipitation shortfalls on stream flows and reservoir, lake, and groundwater levels.
AGRICULTURAL DROUGHT	Soil moisture deficiencies relative to water demands of plant life, usually crops.
SOCIOECONOMIC DROUGHT	The effect of demands for water exceeding the supply as a result of a weather-related supply shortfall.

LOCATION

Droughts occur regularly throughout Texas and the Archer County planning area and are a normal condition. However, they can vary greatly in their intensity and duration. The Drought Monitor shows the planning area is currently experiencing normal conditions throughout the county (Figure 5-1). However, the planning area has experienced abnormally dry to exceptional drought conditions over the last twenty years (Figure 5-2). There is no distinct geographic boundary to drought; therefore, it can occur throughout the Archer County planning area equally, including all participating jurisdictions, Holliday ISD, and the NRPC.

_

¹ Source: Multi-Hazard Identification and Risk Assessment: A Cornerstone of the National Mitigation Strategy, FEMA

U.S. Drought Monitor March 26, 2019 (Released Thursday, Mar. 28, 2019) **Texas** Valid 8 a.m. EDT Drought Conditions (Percent Area) None D0-D4 D1-D4 61.92 38.08 11.44 2.38 0.00 Current 0.00 Dast Week 03-19-2019 69.05 30.95 9.67 0.90 0.00 0.00 3 Month's Ago 12-25-2018 90.02 9.98 0.80 0.00 0.00 0.00 Start of Calendar Year 01-01-2019 92.99 7.01 1.32 0.00 0.00 0.00 Start of Water Year 09-25-2018 20.19 57.46 42.54 7.03 0.96 0.00 One Year Ago 03-27-2018 73.81 15.08 1.21 26.19 64.23 28.30 Intensity: D0 Abnormally Dry D3 Extreme Drought D1 Moderate Drought D4 Exceptional Drought D2 Severe Drought The Drought Monitor focuses on broad-scale conditions. Local conditions may vary. See accompanying text summary for forecast statements. Author: Eric Luebehusen U.S. Department of Agriculture http://droughtmonitor.unl.edu/

Figure 5-1. U.S. Drought Monitor, March 2019

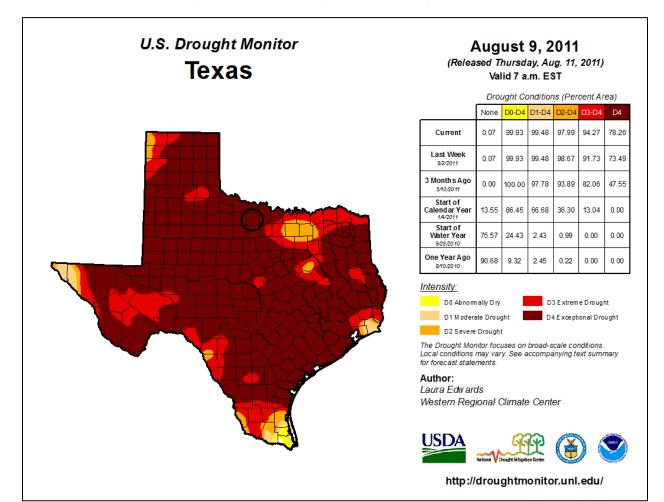


Figure 5-2. U.S. Drought Monitor, August 2011

EXTENT

The Palmer Drought Index is used to measure the extent of drought by measuring the duration and intensity of long-term drought-inducing circulation patterns. Long-term drought is cumulative, with the intensity of drought during the current month dependent upon the current weather patterns plus the cumulative patterns of previous months. The hydrological impacts of drought (e.g., reservoir levels, groundwater levels, etc.) take longer to develop. Table 5-2 depicts magnitude of drought, while Table 5-3 describes the classification descriptions.

Table 5-2. Palmer Drought Index

DROUGHT	DROUGHT CONDITION CLASSIFICATIONS						
INDEX	Extreme	Severe	Moderate	Normal	Moderately Moist	Very Moist	Extremely Moist
Z Index	-2.75 and below	-2.00 to -2.74	-1.25 to -1.99	-1.24 to +.99	+1.00 to +2.49	+2.50 to +3.49	n/a
Meteorological	-4.00 and below	-3.00 to -3.99	-2.00 to -2.99	-1.99 to +1.99	+2.00 to +2.99	+3.00 to +3.99	+4.00 and above
Hydrological	-4.00 and below	-3.00 to -3.99	-2.00 to -2.99	-1.99 to +1.99	+2.00 to +2.99	+3.00 to +3.99	+4.00 and above

Table 5-3. Palmer Drought Category Descriptions²

CATEGORY	DESCRIPTION	POSSIBLE IMPACTS	PALMER DROUGHT INDEX
D0	Abnormally Dry	Going into drought: short-term dryness slowing planting, growth of crops or pastures; fire risk above average. Coming out of drought: some lingering water deficits; pastures or crops not fully recovered.	-1.0 to -1.9
D1	Moderate Drought	Some damage to crops, pastures; fire risk high; streams, reservoirs, or wells low, some water shortages developing or imminent, voluntary water use restrictions requested.	-2.0 to -2.9
D2	Severe Drought	Crop or pasture losses likely; fire risk very high; water shortages common; water restrictions imposed.	-3.0 to -3.9
D3	Extreme Drought	Major crop/pasture losses; extreme fire danger; widespread water shortages or restrictions.	-4.0 to -4.9
D4	Exceptional Drought	Exceptional and widespread crop/pasture losses; exceptional fire risk; shortages of water in reservoirs, streams, and wells, creating water emergencies.	-5.0 or less

² Source: National Drought Mitigation Center

Drought is monitored nationwide by the National Drought Mitigation Center (NDMC). Indicators are used to describe broad scale drought conditions across the U.S. and correspond to the intensity of drought.

Based on the historical occurrences for drought and the location of the Archer County planning area, including all participating jurisdictions, Holliday ISD, and the NRPC, the area can anticipate a range of drought from abnormally dry to exceptional, or D0 to D4, based on the Palmer Drought Category.

HISTORICAL OCCURRENCES

The Archer County planning area may typically experience a severe drought. Table 5-4 and 5-5 list historical events that have occurred in the Archer County planning area as reported in the National Centers for Environmental Information (NCEI). Historical drought information shows drought activity across a multi-county forecast area for each event, the appropriate percentage of the total property and crop damage reported for the entire forecast area has been allocated to each county impacted by the event. Historical drought data for all participating jurisdictions in the Archer County planning area are provided on a county-wide basis per the NCEI database.

Table 5-4. Historical Drought Years, 1996-2018

DROUGHT YEAR
2000
2001
2005
2006
2009
2011
2012
2012-2015
2015
2017
2018
11 unique events

Table 5-5. Historical Drought Events, 1996-2018

JURISDICTION	DATE	DEATHS	INJURIES	PROPERTY DAMAGE	CROP DAMAGE
Archer County	8/1/2000	0	0	\$0	\$0
Archer County	7/4/2001	0	0	\$0	\$0
Archer County	12/1/2005	0	0	\$0	\$0
Archer County	1/1/2006	0	0	\$0	\$0
Archer County	2/1/2006	0	0	\$0	\$0
Archer County	3/1/2006	0	0	\$0	\$0
Archer County	4/1/2006	0	0	\$0	\$0
Archer County	5/1/2006	0	0	\$0	\$0
Archer County	8/1/2006	0	0	\$0	\$0
Archer County	9/1/2006	0	0	\$0	\$0
Archer County	2/1/2009	0	0	\$0	\$0
Archer County	3/1/2009	0	0	\$0	\$0
Archer County	4/1/2009	0	0	\$0	\$0
Archer County	5/1/2009	0	0	\$0	\$0
Archer County	3/1/2011	0	0	\$0	\$0
Archer County	4/1/2011	0	0	\$0	\$0
Archer County	5/1/2011	0	0	\$0	\$0
Archer County	6/1/2011	0	0	\$0	\$0
Archer County	7/1/2011	0	0	\$0	\$0
Archer County	8/1/2011	0	0	\$0	\$0
Archer County	9/1/2011	0	0	\$0	\$0
Archer County	10/1/2011	0	0	\$0	\$0
Archer County	11/1/2011	0	0	\$0	\$0
Archer County	2/1/2012	0	0	\$0	\$0
Archer County	3/1/2012	0	0	\$0	\$0
Archer County	5/1/2012	0	0	\$0	\$0

JURISDICTION	DATE	DEATHS	INJURIES	PROPERTY DAMAGE	CROP DAMAGE
Archer County	6/1/2012	0	0	\$0	\$0
Archer County	7/1/2012	0	0	\$0	\$0
Archer County	8/1/2012	0	0	\$0	\$0
Archer County	9/1/2012	0	0	\$0	\$0
Archer County	10/1/2012	0	0	\$0	\$0
Archer County	11/1/2012	0	0	\$0	\$0
Archer County	12/1/2012	0	0	\$0	\$0
Archer County	1/1/2013	0	0	\$0	\$0
Archer County	2/1/2013	0	0	\$0	\$0
Archer County	3/1/2013	0	0	\$0	\$0
Archer County	4/1/2013	0	0	\$0	\$0
Archer County	5/1/2013	0	0	\$0	\$0
Archer County	6/1/2013	0	0	\$0	\$0
Archer County	7/1/2013	0	0	\$0	\$0
Archer County	8/1/2013	0	0	\$0	\$0
Archer County	9/1/2013	0	0	\$0	\$0
Archer County	10/1/2013	0	0	\$0	\$0
Archer County	11/1/2013	0	0	\$0	\$0
Archer County	12/1/2013	0	0	\$0	\$0
Archer County	1/1/2014	0	0	\$0	\$0
Archer County	2/1/2014	0	0	\$0	\$0
Archer County	3/1/2014	0	0	\$0	\$0
Archer County	4/1/2014	0	0	\$0	\$0
Archer County	5/1/2014	0	0	\$165,000 ³	\$0
Archer County	6/1/2014	0	0	\$0	\$0

_

³ Damage estimate was provided by HISD.

JURISDICTION	DATE	DEATHS	INJURIES	PROPERTY DAMAGE	CROP DAMAGE
Archer County	7/1/2014	0	0	\$0	\$0
Archer County	8/1/2014	0	0	\$0	\$0
Archer County	9/1/2014	0	0	\$0	\$0
Archer County	10/1/2014	0	0	\$0	\$0
Archer County	11/1/2014	0	0	\$0	\$0
Archer County	12/1/2014	0	0	\$0	\$0
Archer County	1/1/2015	0	0	\$0	\$0
Archer County	2/1/2015	0	0	\$0	\$0
Archer County	3/1/2015	0	0	\$0	\$0
Archer County	4/1/2015	0	0	\$0	\$0
Archer County	5/1/2015	0	0	\$0	\$0
Archer County	9/15/2015	0	0	\$0	\$0
Archer County	10/1/2015	0	0	\$0	\$0
Archer County	1/1/2018	0	0	\$0	\$0
Archer County	2/1/2018	0	0	\$0	\$0
Archer County	3/1/2018	0	0	\$0	\$0
Archer County	7/1/2018	0	0	0	0
Archer County	8/1/2018	0	0	0	0
Archer County	9/1/2018	0	0	0	0
TOTALS		0	0	\$165,000	\$0

Significant Events

February 2009- May 2009

Dry conditions continued over much of the area, with well below average precipitation again in February. The dry conditions were having an effect on the young wheat crop, and farm ponds were running low, making it hard to keep cattle on grazing lands. In addition, the dry weather had a large effect on grass fires, with numerous fires reported over a large area. Many areas instituted burn bans for most of the month.

March 2011- October 2011

The exceptional drought that had plagued north Texas for several months continued through the month of October. Although rainfall events were a little more frequent, rainfall totals were still below normal. Several areas were still running as their driest period since October 1, 2010, with most locations having a deficit of 15 to 20 inches. Luckily, the intense heat calmed significantly by the end of October.

May 2012- May 2015

Extreme and severe drought persisted in western north Texas through over thirty-five months. A range of drought conditions persisted throughout the area ranging from dry conditions to exceptional drought. Dry conditions continued over much of the area, with well below average precipitation. The dry conditions were having an effect on the young wheat crop, and farm ponds were running low, making it hard to keep cattle on grazing lands. In addition, the dry weather had a large effect on grass fires, with numerous fires reported over a large area. Many areas instituted burn bans during dryer months. Due to record rainfall throughout the month of May, 2015, the drought was completely eradicated throughout western north Texas. Monetary damages estimates were not available.

The extreme drought restrictions throughout the area required excessive watering restrictions. Holliday ISD athletic fields were damaged and multiple trees on campus were lost. The Holliday ISD was forced to create an alternate water source. Several students were injured due to the field conditions. The total estimated damages resulting from this event are estimated at \$165,000.

PROBABILITY OF FUTURE EVENTS

Based on available records of historic events, there have been eleven extended time periods of drought (ranging in length from approximately 30 days to over 1,100 days) within a 23 year reporting period, which provides a probability of one event every two to three years. This frequency supports a likely probability of future events for the entire Archer County planning area, including Holliday ISD and participating jurisdictions. Participating jurisdiction events are included under the County. The NRPC is located in Wichita County, just 2.5 miles north of the north of the Archer County line. The NRPC facility is located in an area that also has a likely probability of future events with the same reported 11 periods of drought.

VULNERABILITY AND IMPACT

Loss estimates were based on 23 years of statistical data from the NCEI. A drought event frequency-impact was then developed to determine an impact profile on agriculture products and estimate potential losses due to drought in the area. Table 5-6 shows annualized exposure.

Table 5-6. Potential Annualized Losses for Archer County

JURISDICTION	PROPERTY & CROP LOSS	ANNUAL LOSS ESTIMATES
Archer County	\$165,000	\$7,174

Drought impacts large areas and crosses jurisdictional boundaries. All existing and future buildings, facilities, and populations are exposed to this hazard and could potentially be impacted. However,

drought impacts are mostly experienced in water shortages and crop/livestock losses on agricultural lands and typically have no impact on buildings.

In terms of vulnerability, population, agriculture, property, socioeconomics and environment are all vulnerable to drought in the Archer County planning area, including participating jurisdictions, Holliday ISD and the NRPC. Typical demand can deplete water resources during extreme drought conditions. As resources are depleted, potable water is in short supply and overall water quality can suffer, elevating health concerns for all residents but especially vulnerable populations – typically children, the elderly, and the ill. In addition, potable water is used for drinking, sanitation, patient care, sterilization, equipment, heating and cooling systems, and many other essential functions in medical facilities.

The average person will survive only a few days without potable water, and this timeframe can be drastically shortened for those people with more fragile health – typically children, the elderly, and the ill. Population over 65 in the Archer County planning area is estimated at 18.7% of the total population, and children under the age of 5 are estimated at 4.8% or an estimated total of 2,065⁴ potentially vulnerable residents in the planning area based on age. In addition, an estimated 8.8% of planning area population live below the poverty level (Table 5-7) which may contribute to overall health impacts of a drought.

Table 5-7. Populations at Greater Risk by Jurisdiction

JURISDICTION	POPULATION 65 AND OLDER	POPULATION UNDER 5	POPULATION BELOW POVERTY LEVEL
Archer County ⁵	1,647	418	774
City of Holliday	296	89	291
Holliday ISD ⁶	-	40	-
Town of Lakeside City	209	71	10
Town of Megargel	70	10	25
City of Scotland	59	48	62
Town of Windthorst	109	12	24

The population is also vulnerable to food shortages when drought conditions exist, and potable water is in short supply. Potable water is used for drinking, sanitation, patient care, sterilization, equipment, heating and cooling systems, and many other essential functions in medical facilities. All residents in the entire Archer County planning area could be adversely affected by drought conditions, which could limit water supplies and present health threats. During summer drought, or hot and dry conditions,

⁴ US Census Bureau 2017 data for Archer County

⁵ County totals includes all incorporated jurisdictions and unincorporated areas.

⁶ Holliday ISD populations are also included in the City of Holliday data.

elderly persons, small children, infants and the chronically ill who do not have adequate cooling units in their homes may become more vulnerable to injury and/or death.

Students and faculty in Holliday ISD are also vulnerable to drought, however, the elementary facility is considered more vulnerable due to their higher population of small children. Outdoor athletic activities or events at all campus facilities may increase the risk to participating students and faculty. The Holliday ISD includes 3 Athletic Fields that may have ongoing athletic activities that would need to be closely monitored during droughts.

Due to the nature and function of the NRPC, drought is not considered to pose a risk to employees. Impacts to the NRPC facility resulting from drought are considered negligible.

The economic impact of droughts can be significant as they produce a complex web of impacts that spans many sectors of the economy and reach well beyond the area experiencing physical drought. This complexity exists because water is integral to our ability to produce goods and provide services. If droughts extend over a number of years, the direct and indirect economic impact can be significant.

Habitat damage is a vulnerability of the environment during periods of drought for both aquatic and terrestrial species. The environment also becomes vulnerable during periods of extreme or prolonged drought due to severe erosion and land degradation.

Impact of droughts experienced in the Archer County planning area, including all participating jurisdictions, Holliday ISD, and the NRPC, has resulted in minor injuries and no fatalities supporting a "Limited" severity of impact meaning injuries and/or illnesses are treatable with first aid, shutdown of facilities and services for 24 hours or less, and less than 10% of property is destroyed or with major damage. Annualized loss over the 23-year reporting period in the Archer County planning area is \$7,174.

Assessment of Impacts

The Drought Impact Reporter was developed in 2005 by the University of Nebraska-Lincoln to provide a national database of drought impacts. Droughts can have an impact on: the agriculture; business and industry; energy; fire; plants and wildlife; relief, response, and restrictions; society and public health; tourism and recreation; and water supply and quality. The reports are submitted from individuals from Federal, State, and local agencies, as well as the general public. Table 5-8 lists the drought impacts to Archer County from 2005 through 2018 based on reports received by the Drought Impact Reporter.

Table 5-8. Drought Impacts, 2005-2018

DROUGHT IMPACTS 2005-2018				
Agriculture	67			
Business & Industry	0			
Energy	1			
Fire	11			
Plants & Wildlife	32			
Relief, Response & Restrictions	17			
Society & Public Health	8			
Tourism & Recreation	2			
Water Supply & Quality	17			

Drought has the potential to impact people in the Archer County planning area. While it is rare that drought, in and of itself, leads to a direct risk to the health and safety of people in the U.S., severe water shortages could result in inadequate supply for human needs. Drought also is frequently associated with a variety of impacts, including:

- > The number of health-related low-flow issues (e.g., diminished sewage flows, increased pollution concentrations, reduced firefighting capacity, and cross-connection contamination) will increase as the drought intensifies.
- Public safety from forest/range/wildfires will increase as water availability and/or pressure decreases.
- Respiratory ailments may increase as the air quality decreases.
- There may be an increase in disease due to wildlife concentrations (e.g., rabies, Rocky Mountain spotted fever, Lyme disease).
- Jurisdictions and residents may disagree over water use/water rights, creating conflict.
- > Political conflicts may increase between municipalities, counties, states, and regions.
- Water management conflicts may arise between competing interests.
- > Increased law enforcement activities may be required to enforce water restrictions.
- > Severe water shortages could result in inadequate supply for human needs as well as lower quality of water for consumption.
- Firefighters may have limited water resources to aid in firefighting and suppression activities, increasing risk to lives and property.
- > During drought there is an increased risk for wildfires and dust storms.
- > The community may need increased operational costs to enforce water restriction or rationing.
- > Prolonged drought can lead to increases in illness and disease related to drought.
- Utility providers can see decreases in revenue as water supplies diminish.

- Utilities providers may cut back energy generation and service to their customers to prioritize critical service needs.
- Hydroelectric power generation facilities and infrastructure would have significantly diminished generation capability. Dams simply cannot produce as much electricity from low water levels as they can from high water levels.
- Fish and wildlife food and habitat will be reduced or degraded over time during a drought and disease will increase, especially for aquatic life.
- Wildlife will move to more sustainable locations creating higher concentrations of wildlife in smaller areas, increasing vulnerability and further depleting limited natural resources.
- > Severe and prolonged drought can result in the reduction of a species, or cause the extinction of a species altogether.
- Plant life will suffer from long-term drought. Wind and erosion will also pose a threat to plant life as soil quality will decline.
- > Dry and dead vegetation will increase the risk of wildfire.
- Drought poses a significant risk to annual and perennial crop production and overall crop quality leading to higher food costs.
- Drought related declines in production may lead to an increase in unemployment.
- Drought may limit livestock grazing resulting in decreased livestock weight, potential increased livestock mortality, and increased cost for feed.
- Negatively impacted water suppliers may face increased costs resulting from the transport water or develop supplemental water resources.
- Long term drought may negatively impact future economic development.

The overall extent of damages caused by periods of drought is dependent on its extent and duration. The level of preparedness and pre-event planning done by government, businesses, and citizens will contribute to the overall economic and financial conditions in the aftermath of a drought event.

SECTION 6: EXTREME HEAT

Hazard Description	1
Location	1
Extent	1
Historical Occurrences	4
Probability of Future Events	6
Vulnerability and Impact	6
Assessment of Impacts	8

HAZARD DESCRIPTION

Extreme heat is a prolonged period of excessively high temperatures and exceptionally humid conditions. Extreme heat during the summer months is a common occurrence throughout the State of Texas, and Archer County is no exception. The entire planning area, including all participating jurisdictions, typically experience extended heat waves. A heat wave is an extended period of extreme heat and is often accompanied by high humidity.



Although heat can damage buildings and facilities, it presents a more significant threat to the safety and welfare of citizens. The major human risks associated with severe summer heat include: heat cramps; sunburn; dehydration; fatigue; heat exhaustion; and even heat stroke. The most vulnerable population to heat casualties are children and the elderly or infirmed who frequently live on low fixed incomes and cannot afford to run air-conditioning on a regular basis. This population is sometimes isolated, with no immediate family or friends to look out for their well-being.

LOCATION

While there have been no deaths reported from extreme heat in the Planning Area, there is no specific geographic scope to the extreme heat hazard. Extreme heat could occur anywhere within the Archer County planning area, including all participating jurisdictions, Holliday ISD and the NRPC.

EXTENT

The magnitude or intensity of an extreme heat event is measured according to temperature in relation to the percentage of humidity. According to the National Oceanic Atmospheric Administration (NOAA), this relationship is referred to as the "Heat Index" and is depicted in Figure 6-1. This index measures how hot it feels outside when humidity is combined with high temperatures.

Figure 6-1. Extent Scale for Extreme Summer Heat¹

		Temperatures (°F)	Temperatures (°F)		Temperatures (°F)			Temperatures (°F)	
	40	80 - 88: CAUTION	40	90 - 96: EXTREME CAUTION	40	98 - 106: DANGER	40	108 - 110: EXTREME DANGER	
	45	80 - 88: CAUTION	45	90 - 94: EXTREME CAUTION	45	96 - 104: DANGER	45	106 - 110: EXTREME DANGER	
	50	80 - 86: CAUTION	50	88 - 94: EXTREME CAUTION	50	96 - 102: DANGER	50	104 - 110: EXTREME DANGER	
(%)	55	80 - 86: CAUTION	_€ 55	88 - 92: EXTREME CAUTION	_€ 55	94 - 100: DANGER	_§ 55	102 - 110: EXTREME DANGER	
	60	80 - 84: CAUTION	_	86 - 90: EXTREME CAUTION		92 - 98: DANGER		100 - 110: EXTREME DANGER	
umidity	65	80 - 84: CAUTION	<u> </u>	86 - 90: EXTREME CAUTION	Ē 65	92 - 96: DANGER	<u>آق</u> 65	98 - 110: EXTREME DANGER	
ěΗ	70	80 - 84: CAUTION	ve Humidity 20	86 - 88: EXTREME CAUTION	Relative Humidity	90 - 94: DANGER	Relative Humidity	96 - 110: EXTREME DANGER	
Relative H	75	80 - 82: CAUTION	Relativ	84 - 88: EXTREME CAUTION	<u>la</u> 75	90 - 94: DANGER	75 <u>a</u>	96 - 110: EXTREME DANGER	
Re	80	80 - 82: CAUTION	æ 80	84 - 86: EXTREME CAUTION	80 ^څ	88 - 92: DANGER	80 ^س	94- 110: EXTREME DANGER	
	85	80 - 82: CAUTION	85	84 - 86: EXTREME CAUTION	85	88 - 90: DANGER	85	92- 110: EXTREME DANGER	
	90	80: CAUTION	90	82 - 84: EXTREME CAUTION	90	86 - 90: DANGER	90	92- 110: EXTREME DANGER	
	95	80: CAUTION	95	82 - 84: EXTREME CAUTION	95	86 - 88: DANGER	95	90- 110: EXTREME DANGER	
	100	80: CAUTION	100	82 - 84: EXTREME CAUTION	100	86 - 88: DANGER	100	90- 110: EXTREME DANGER	

Likelihood of Heat Disorders with Prolonged Exposure or Strenuous Activity

The Extent Scale in Figure 6-1 displays varying categories of caution depending on the relative humidity combined with the temperature. For example, when the temperature is at 90 degrees Fahrenheit (°F) or lower, caution should be exercised if the humidity level is at or above 40 percent.

The shaded zones on the chart indicate varying symptoms or disorders that could occur depending on the magnitude or intensity of the event. "Caution" is the first category of intensity, and it indicates when fatigue due to heat exposure is possible. "Extreme Caution" indicates that sunstroke, muscle cramps, or heat exhaustion are possible, and a "Danger" level means that these symptoms are likely. "Extreme Danger" indicates that heat stroke is likely. The National Weather Service (NWS) initiates alerts based on the Heat Index as shown in Table 6-1.

Table 6-1. Heat Index and Warnings

CATEGORY	HEAT INDEX	POSSIBLE HEAT DISORDERS	WARNING TYPE
Extreme Danger	125°F and higher	Heat stroke or sun stroke likely.	
Danger	103 – 124°F	Sunstroke, muscle cramps, and/or heat exhaustion are likely. Heatstroke possible with prolonged exposure and/or physical activity.	-

¹ Source: NOAA

_

CATEGORY	HEAT INDEX	POSSIBLE HEAT DISORDERS	WARNING TYPE
Extreme Caution	90 – 103°F	Sunstroke, muscle cramps, and/or heat exhaustion possible with prolonged exposure and/or physical activity.	An Excessive Heat Warning is issued if the Heat Index rises above 105°F at least 3 hours during the day or
Caution 80 – 90°F		Fatigue is possible with prolonged exposure and/or physical activity.	above 80°F at night.

Archer County's terrain is even to hilly. It comprises 925 square miles with an elevation range from 900 to 1,400 feet. The Big Wichita, the Little Wichita, the West Fork of the Trinity, and the Brazos rivers drain Archer County. The Big Wichita River touches the county's northwestern corner, and the diversion dam of the Wichita Valley irrigation system is located at this point. Lakes Wichita, Kickapoo, and Arrowhead furnish soft water for county towns as well as Wichita Falls. The average annual rainfall is 25.26 inches. Temperatures range from an average high of 98° F in July to an average low of 28° in January. The average growing season lasts 220 days.

Figure 6-2 displays the daily maximum heat index as derived from NOAA based on data compiled from 1838 to 2015. The white circle shows the Archer County planning area. The dark red and brown color indicates a daily maximum heat index of 95° to 105°F. Archer County, including all participating jurisdictions could experience extreme heat from 90° to 105°F and should mitigate to the extent of "extreme caution," which can include sunstroke, muscle cramps, and heat exhaustion.

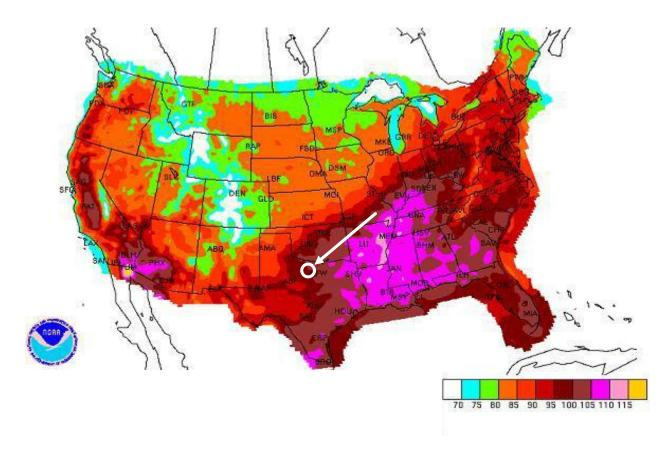


Figure 6-2. Average Daily Maximum Heat Index Days²

HISTORICAL OCCURRENCES

Every summer, the hazard of heat-related illness becomes a significant public health issue throughout much of the US. Mortality from all causes increases during heat waves, and excessive heat is an important contributing factor to deaths from other causes, particularly among the elderly. The United States Immigration and Naturalization Service reported that 51 foreign nationals died along the Texas/Mexico border though none of the reported deaths occurred in Archer County. Table 6-2 depicts historical occurrences of mortality from heat from 1994 to 2004 from the Texas Department of State Health Services and 2005 to 2018 from the NCEI database.

² Source: NRDC and the white circle indicates the Archer County planning area.

Table 6-2. Extreme Heat Related Deaths in Texas

YEAR	DEATHS
1994	1
1995	12
1996	10
1997	2
1998	66
1999	22
2000	71
2001	20
2002	1
2003	0
2004	3
2005	49
2006	2
2007	2
2008	7
2009	6
2010	4
2011	46
2012	3
2013	2
2014	0
2015	5
2016	6
2017	3
2018	2

Because the Texas Department of State Health Services reports on total events statewide, previous occurrences for extreme heat are derived from the NCEI database. According to heat related incidents located solely within Archer County, there is only one heat wave³ on record for the Archer County planning area (Table 6-3). Historical extreme heat information, as provided by the NCEI, shows extreme heat activity across a multi-county forecast area for each event, the appropriate percentage of the total property and crop damage reported for the entire forecast area has been allocated to each county impacted by the event. Historical extreme heat data for all participating jurisdictions are provided on a County-wide basis per the NCEI database. Only extreme heat events that have been reported have been factored into this Risk Assessment. It is highly likely additional extreme heat occurrences have gone unreported before and during the recording period. Due to the limited number of reported events, average high temperatures have been analyzed in order to determine the probability of future events.

CROP PROPERTY JURISDICTION DATE **DEATHS INJURIES DAMAGE DAMAGE** 7/11/2006 0 \$0 Archer County 0 \$0 **TOTALS** 0 0 \$0 \$0

Table 6-3. Historical Extreme Heat Events, 1996-2017

PROBABILITY OF FUTURE EVENTS

Average high temperatures for the planning area through the summer months indicate a probability of one event or more every year. This frequency supports a highly likely probability of future events.

VULNERABILITY AND IMPACT

There is no defined geographic boundary for extreme heat events. While the entire Archer County planning area, including all participating jurisdictions, Holliday ISD, and the NRPC is exposed to extreme temperatures, existing buildings, infrastructure, and critical facilities are not likely to sustain significant damage from extreme heat events. Therefore, any estimated property losses associated with the extreme heat hazard are anticipated to be minimal across the area.

Extreme temperatures do however present a significant threat to life and safety for the population of the County as a whole. Heat casualties for example are typically caused by a lack of adequate airconditioning or heat exhaustion. The most vulnerable population to heat casualties are the elderly or infirmed who frequently live on low fixed incomes and cannot afford to run air-conditioning on a regular basis. This population is sometimes isolated, with no immediate family or friends to look out for their well-being. In addition, populations living below the poverty level are unable to run air-conditioning on a regular basis and are limited in their ability to seek medical treatment. Another segment of the

³ Even though the County experiences heat waves each summer, NCEI data only records events reported. Based on reports, only one event is on record.

population at risk are those whose jobs consist of strenuous labor outdoors. Additionally, livestock and crops can become stressed, decreasing in quality or in production, during times of extreme heat.

Students in the Independent School District are also susceptible as sporting events and practices are often held outside during early fall or late spring when temperatures are at the highest. Approximately thirty faculty or staff work outdoors for portions of the school day. The Holliday ISD includes several Athletic Fields that may have ongoing athletic activities that would need to be closely monitored during extreme heat events.

The NRPC employees may be at risk during extreme heat events, particularly those whose jobs consist of outdoor activities such as maintenance or travel. The CTCOG employs 33 people, 28 of which are exposed to the elements during some of their duties.

The population over 65 in the Archer County planning area is estimated at 18.7% of the total population and children under the age of 5 are estimated at 4.8%, or an estimated total of 2,065⁴ potentially vulnerable residents in the planning area based on age. In addition, an estimated 8.8% of the planning area population live below the poverty level (Table 6-4). **Table 6-4. Populations at Greater Risk by Jurisdiction**

JURISDICTION	POPULATION 65 AND OLDER	POPULATION UNDER 5	POPULATION BELOW POVERTY LEVEL
Archer County	1,647	418	774
City of Holliday	296	89	291
Holliday ISD⁵	-	40	-
Town of Lakeside City	209	71	10
Town of Megargel	70	10	25
City of Scotland	59	48	62
Town of Windthorst	109	12	24

Extreme high temperatures can have significant secondary impacts, leading to droughts, water shortages, increased fire danger, and prompt excessive demands for energy. The possibility of rolling blackouts increases with unseasonably high temperatures in what is a normally mild month with low power demands.

Typically more than 12 hours of warning time would be given before the onset of an extreme heat event. Only minor property damage would result. The potential impact of excessive summer heat is

5.5. 55.1645 Barbaa 2517 data 1517 ti

⁴ U.S. Census Bureau 2017 data for Archer County

⁵ Holliday ISD populations are also included in the City of Holliday data.

considered "Minor" as injuries and/or illnesses do not result in permanent disability for the Archer County planning area, including all participating jurisdictions.

In terms of vulnerability to structures, the impact from extreme heat would be negligible. It is possible that critical facilities and infrastructure could be shut down for 24 hours if cooling units are running constantly, leading to a temporary power outage. Less than ten percent of residential and commercial property could be damaged if extreme heat events lead to structure fires.

The potential impact of extreme heat for the entire Archer County planning area can be considered "Minor," resulting in few injuries and minimal disruption to the quality of life. Based on historical records over a 23-year period, annualized losses for the Archer County planning area are negligible.

Assessment of Impacts

The greatest risk from extreme heat is to public health and safety. Potential impacts the community may include:

- Vulnerable populations, particularly the elderly and infants, can face serious or life-threatening health problems from exposure to extreme heat including hyperthermia, heat cramps, heat exhaustion, and heat stroke (or sunstroke).
- ➤ Response personnel, including utility workers, public works personnel, and any other professions where individuals are required to work outside, are more subject to extreme heat related illnesses since their exposure would typically be greater.
- ➤ High energy demand periods can outpace the supply of energy, potentially creating the need for rolling brownouts which would elevate the risk of illness to vulnerable residents.
- Highways and roads may be damaged by excessive heat causing asphalt roads to soften and concrete roads to shift or buckle.
- > Vehicles engines and cooling systems typically run harder during extreme heat events resulting in increases in mechanical failures.
- Extreme heat events during times of drought can exacerbate the environmental impacts associated with drought, decreasing water and air quality and further degrading wildlife habitat.
- > Extreme heat increases ground-level ozone (smog), increasing the risk of respiratory illnesses.
- Food suppliers can anticipate an increase in food costs due to increases in production costs and crop and livestock losses.
- Fisheries may be negatively impacted by extreme heat, suffering damage to fish habitats (either natural or man-made) and a loss of fish and/or other aquatic organisms due to decreased water flows or availability.
- Negatively impacted water suppliers may face increased costs resulting from the transport of water resources or development of supplemental water resources.
- Outdoor activities such as fishing, boating, and camping activities at Lake Kickapoo and Lake Olney may see an increase in injury or illness during extreme heat events.

The economic and financial impacts of extreme heat on the community will depend on the duration of the event, demand for energy, drought associated with extreme heat, and many other factors. The level of preparedness and the amount of planning done by the jurisdiction, local businesses, and citizens will impact the overall economic and financial conditions before, during, and after an extreme heat event.

SECTION 7: HAIL

Hazard Description	1
Location	1
Extent	1
Historical Occurrences	3
Significant Events	4
Probability of Future Events	5
Vulnerability and Impact	5
Assessment of Impacts	7

HAZARD DESCRIPTION



Hailstorm events are a potentially damaging outgrowth of severe thunderstorms. During the developmental stages of a hailstorm, ice crystals form within a low pressure front due to the rapid rising of warm air into the upper atmosphere, and the subsequent cooling of the air mass. Frozen droplets gradually accumulate into ice crystals until they fall as precipitation that is round or irregularly shaped masses of ice typically greater than 0.75 inches in diameter. The size of hailstones is a direct result of the size and severity of the storm. High velocity updraft winds are required to keep hail in suspension in thunderclouds. The strength of the updraft is a by-product of heating on the Earth's surface. Higher temperature gradients above Earth's surface result in increased suspension time and hailstone size.

LOCATION

Hailstorms are an extension of severe thunderstorms that could potentially cause severe damage. As a result, they are not confined to any specific geographic location and can vary greatly in size, location, intensity, and duration. Therefore, the Archer County planning area, including all participating jurisdictions, are equally at risk to the hazard of hail.

EXTENT

The National Weather Service (NWS) classifies a storm as "severe" if there is hail three-quarters of an inch in diameter (approximately the size of a penny) or greater, based on radar intensity or as seen by observers. The intensity category of a hailstorm depends on hail size and the potential damage it could cause, as depicted in the National Centers for Environmental Information (NCEI) Intensity Scale in Table 7-1.

Table 7-1. Hail Intensity and Magnitude¹

SIZE CODE	INTENSITY CATEGORY	SIZE (Diameter Inches)	DESCRIPTIVE TERM	TYPICAL DAMAGE
НО	Hard Hail	Up to 0.33	Pea	No damage
H1	Potentially Damaging	0.33 – 0.60	Marble	Slight damage to plants and crops
H2	Potentially Damaging	0.60 - 0.80	Dime	Significant damage to plants and crops
Н3	Severe	0.80 – 1.20	Nickel	Severe damage to plants and crops
H4	Severe	1.2 – 1.6	Quarter	Widespread glass and auto damage
H5	Destructive	1.6 – 2.0	Half Dollar	Widespread destruction of glass, roofs, and risk of injuries
Н6	Destructive	2.0 – 2.4	Ping Pong Ball	Aircraft bodywork dented and brick walls pitted
H7	Very Destructive	2.4 – 3.0	Golf Ball	Severe roof damage and risk of serious injuries
Н8	Very Destructive	3.0 – 3.5	Hen Egg	Severe damage to all structures
Н9	Super Hailstorms	3.5 – 4.0	Tennis Ball	Extensive structural damage, could cause fatal injuries
H10	Super Hailstorms	4.0 +	Baseball	Extensive structural damage, could cause fatal injuries

The intensity scale in Table 7-1 ranges from H0 to H10, with increments of intensity or damage potential in relation to hail size (distribution and maximum), texture, fall speed, speed of storm translation, and strength of the accompanying wind. Based on available data regarding the previous occurrences for the area, the Archer County planning area, including all participating jurisdictions, may experience hailstorms ranging from an H0 to an H10. The County can mitigate a storm from low risk or hard hail to a super hailstorm with baseball size hail that leads to severe structural damage and risk of serious injuries.

¹ NCEI Intensity Scale, based on the TORRO Hailstorm Intensity Scale.

Archer County | Hazard Mitigation Action Plan | Page 2

HISTORICAL OCCURRENCES

Historical evidence shown in Figure 7-1 demonstrates that the planning area is vulnerable to hail events overall, which typically result from severe thunderstorm activity. Historical events with reported damages, injuries, or fatalities are shown in Table 7-2. A total of 428 reported historical hail events impacted the Archer County planning area between 1955 through 2018 (Summary Table 7-3). These events were reported to NCEI and NOAA databases and may not represent all hail events to have occurred during the past 64 years. Only those events for the Archer County planning area with latitude and longitude available were plotted (Figure 7-1).

Historical hail data for the following are provided within a City-wide basis per the NCEI database: Holliday ISD is included in the City of Holliday.

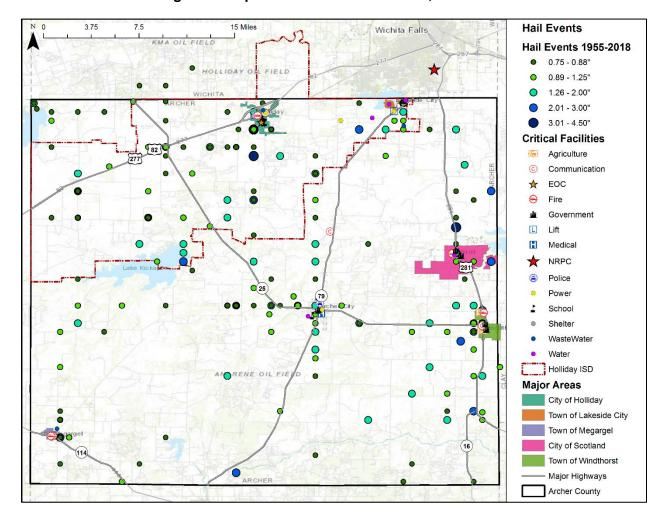


Figure 7-1. Spatial Historical Hail Events, 1955-2018

Table 7-2. Historical Hail Events, 1955-2018²

JURISDICTION	DATE	MAGNITUDE	INJURIES	FATALITIES	PROPERTY DAMAGE	CROP DAMAGE
Archer County	5/19/2001	2.75	0	0	\$72,366	\$0
City of Holliday	5/27/2000	1.75	0	0	\$374,911	\$0
Town of Windthorst	5/27/2000	1.75	0	0	\$374,911	\$0
Town of Windthorst	5/27/2000	2.75	0	0	\$374,911	\$0
TOTALS		(Max Extent)	0	0	\$1,197	,099

Table 7-3. Historical Hail Events Summary, 1955-2018

JURISDICTION	NUMBER of EVENTS	MAGNITUDE	INJURIES	FATALITIES	PROPERTY DAMAGE	CROP DAMAGE
Archer County	170	4.5 inches	0	0	\$72,366	\$0
City of Holliday	46	3.9 inches	0	0	\$374,911	\$0
Town of Lakeside City	18	1.75 inches	0	0	\$0	\$0
Town of Megargel	29	2.75 inches	0	0	\$0	\$0
City of Scotland	33	4.25 inches	0	0	\$0	\$0
Town of Windthorst	53	2.75 inches	0	0	\$749,822	\$0
NRPC ³	307	2.75 inches	0	0	\$0	\$0
TOTAL LOSSES		(Max Extent)	0	0	\$1,197	,099

Significant Events

May 27, 2000 - City of Holliday

Severe thunderstorms formed across portions of western north Texas during the afternoon of the 27th and moved southeastward. These storms resulted in areas of significant hail damage and 2 weak tornadoes. Hundreds of insurance claims were filed across Wichita, Archer, and Clay Counties due to hail damage, a total of approximately 1.8 million dollars.

² Only recorded events with fatalities, injuries, and/or damages are listed.

³ The NRPC is located 2.5 miles north of the Archer County line in the City of Wichita Falls. The summary data for the NRPC represents the number of events for the City of Wichita Falls as reported in the NCEI. Hail events are not available at the parcel or address level through the NECI or any other reliable source. The NRPC has no reported damages or impacts reported for their facilities or employees as a result of hail.

April 3, 2008 - City of Scotland

Several factors came into play for a significant severe weather event over Western North Texas. An upper level disturbance moved through the central plains, and a cold front moved into Oklahoma by mid-afternoon. An area of surface low pressure developed over southwest Oklahoma near the Red River, with a dry line extending to the south of this feature into Texas. Thunderstorms developed and quickly become severe, producing very large hail. The storms tracked east during the evening hours, with an additional line of storms also developing along the cold front that moved southeast during the evening hours.

PROBABILITY OF FUTURE EVENTS

Based on available records of historic events, 428 events in a 64 year reporting period for Archer County provides a probability of six to seven events per year. In addition, 307 events in a 64 year period were reported for the NRPC. This frequency supports a highly likely probability of future events for the Archer County planning area including all participating jurisdictions, Holliday ISD, and the NRPC.

VULNERABILITY AND IMPACT

Damage from hail approaches 1 billion dollars in the U.S. each year. Much of the damage inflicted by hail is to crops. Even relatively small hail can shred plants to ribbons in a matter of minutes. Vehicles, roofs of buildings and homes, and landscaping are most commonly damaged by hail.

Utility systems on roofs at school districts and critical facilities would be vulnerable and could be damaged. Hail could cause a significant threat to people as they could be struck by hail and falling trees and branches. Outdoor student activities and events may elevate the risk to students and faculty when a hailstorm strikes with little warning. Hail events during school hours could elevate the risk to students and faculty due to broken windows and flying debris. Portable buildings utilized by campuses within the school district would be more vulnerable to hail events than the typical site built structures. In addition, outdoor equipment at Holliday ISD campuses would be more vulnerable including Air Conditioning Units, and Athletic Fields equipped with operational infrastructure. Windows at all structures would be vulnerable and shattered glass may cause injury to students and faculty.

The Archer County planning area features mobile or manufactured home parks throughout the planning area, including all participating jurisdictions except the Town of Lakeside City. These parks are typically more vulnerable to hail events than typical site built structures. In addition, manufactured homes are located sporadically throughout the planning area including all participations which would also be more vulnerable. The US Census data indicates a total of 406 (9.8%) manufactured homes located in the Archer County planning area including all participating jurisdictions (Table 7-4). In addition, 52.7 (approximately 2,189 structures) of the single family residential (SFR) structures in the Archer County planning area were built before 1980. In addition, the NRPC Facility was built prior to 1980. These structures would typically be built to lower or less stringent construction standards than newer construction and may be more susceptible to damages during significant hail events.

Table 7-4. Structures at Greater Risk by Jurisdiction

JURISDICTION	MANUFACTURED HOMES	SFR STRUCTURES BUILT BEFORE 1980
Archer County ⁴	406	2,189
City of Holliday ⁵	77	375
Town of Lakeside City	0	154
Town of Megargel	11	120
City of Scotland	21	94
Town of Windthorst	32	99
NRPC	0	1

The following critical facilities would be vulnerable to hail events in each participating jurisdiction:

Table 7-5. Critical Facilities at Risk by Jurisdiction

JURISDICTION	CRITICAL FACILITIES
Archer County	None (County Government facilities are located within incorporated jurisdictional boundaries)
City of Holliday	1 Government Facility, 1 Police Station, 1 Fire Station, 1 Water Treatment Facility
Holliday ISD	8 School Facilities (including schools, support facilities, transportation facility, administration), 3 Athletic Fields
Town of Lakeside City	2 Water/Wastewater Treatment Facility, 1 Water Tower, 1 Water Ground Storage Facility, 2 Lift Stations, 1 Government Facility, 1 Generator (located at critical lift station)
Town of Megargel	1 Government Facility, 2 Fire Stations, 1 Evacuation Facility, 2 Water/Wastewater Treatment Facilities
City of Scotland	1 Fire Station, 1 Water Treatment Facility, 1 Government Facility
Town of Windthorst	1 Fire Station, 2 Government Facilities, 1 School, 1 Water Treatment Facility
NRPC	1 Office Building

Hail has been known to cause injury to humans and occasionally has been fatal. Overall, the average loss estimate of property and crops (in 2019 dollars) is \$1,197,099, having an approximate annual

⁴ County totals includes all incorporated jurisdictions and unincorporated areas.

⁵ Holliday ISD facilities are included under the City of Holliday.

loss estimate of \$18,705. Based on historic loss and damages, the impact of hail damages on the Archer County planning area, including all participating jurisdictions, Holliday ISD, and the NRPC can be considered "Limited" severity of impact meaning injuries and illness can be treated with first aid, county area facilities are shut down for 24 hours or less, and less than ten percent of property destroyed or with major damage.

Table 7-6. Potential Annualized Losses by Jurisdiction

JURISDICTION	PROPERTY & CROP LOSS	ANNUAL LOSS ESTIMATE
Archer County	\$72,366	\$1,131
City of Holliday	\$374,911	\$5,858
Town of Lakeside City	\$0	\$0
Town of Megargel	\$0	\$0
City of Scotland	\$0	\$0
Town of Windthorst	\$749,822	\$11,716
NRPC	\$0	\$0
Planning Area	\$1,197,099	\$18,705

Assessment of Impacts

Hail events have the potential to pose a significant risk to people and can create dangerous situations. Impacts to the planning area can include:

- ➤ Hail may create hazardous road conditions during and immediately following an event, delaying first responders from providing for or preserving public health and safety.
- > Individuals and first responders who are exposed to the storm may be struck by hail, falling branches, or downed trees resulting in injuries or possible fatalities.
- > Residential structures can be damaged by falling trees, which can result in physical harm to occupants.
- Large hail events will likely cause extensive roof damage to residential structures along with siding damage and broken windows, creating a spike in insurance claims and a rise in premiums.
- Automobile damage may be extensive depending on the size of the hail and length of the storm.
- ➤ Hail events can result in power outages over widespread areas increasing the risk to more vulnerable portions of the population who rely on power for health and/or life safety.
- Extended power outage can result in an increase in structure fires and/or carbon monoxide poisoning, as individuals attempt to cook or heat their home with alternate, unsafe cooking or heating devices, such as grills.
- First responders are exposed to downed power lines, damaged structures, hazardous spills, and debris that often accompany hail events, elevating the risk of injury to first responders and potentially diminishing emergency response capabilities.

- Downed power lines and large debris, such as downed trees, can result in the inability of emergency response vehicles to access areas of the community.
- > Hazardous road conditions may prevent critical staff from reporting for duty, limiting response capabilities.
- Economic disruption negatively impacts the programs and services provided by the community due to short and long term loss in revenue.
- Some businesses not directly damaged by the hail event may be negatively impacted while roads are cleared and utilities are being restored, further slowing economic recovery.
- > Businesses that are more reliant on utility infrastructure than others may suffer greater damages without a backup power source.
- Hazardous road conditions will likely lead to increases in automobile accidents, further straining emergency response capabilities.
- > Depending on the severity and scale of damage caused by large hail events, damage to power transmission and distribution infrastructure can require days or weeks to repair.
- A significant hail event could significantly damage agricultural crops, resulting in extensive economic losses for the community and surrounding area.
- Hail events may injure or kill livestock and wildlife.
- A large hail event could impact the accessibility of recreational areas and parks due to extended power outages or debris clogged access roads.

The economic and financial impacts of hail will depend entirely on the scale of the event, what is damaged, and how quickly repairs to critical components of the economy can be implemented. The level of preparedness and pre-event planning conducted by the community, local businesses, and citizens will contribute to the overall economic and financial conditions in the aftermath of any hail event.

SECTION 8: LIGHTNING

Hazard Description	1
Location	1
Extent	1
Historical Occurrences	3
Probability of Future Events	4
Vulnerability and Impact	4
Assessment of Impacts	6

HAZARD DESCRIPTION

Lightning is a discharge of electrical energy resulting from the buildup of positive and negative charges within a thunderstorm, creating a "bolt" when the buildup of charges becomes strong enough. This flash of light usually occurs within the clouds or between the clouds and the ground. A bolt of lightning can reach temperatures approaching 50,000 degrees Fahrenheit. Lightning rapidly heats the sky as it flashes but the surrounding air cools following the bolt. This rapid heating and cooling of the surrounding air causes the thunder which often accompanies lightning strikes. While most often affiliated with severe thunderstorms, lightning often strikes outside of heavy rain and might occur as far as 10 miles away from any rainfall.

According to FEMA, an average of 300 people are injured and 80 people are killed in the United States each year by lightning. Direct lightning strikes also have the ability to cause significant damage to buildings, critical facilities, and infrastructure. Lightning is also responsible for igniting wildfires that can result in widespread damages to property before firefighters have the ability to contain and suppress the resultant fire.

LOCATION

Lightning can strike in any geographic location and is considered a common occurrence in Texas. The Archer County planning area, including all participating jurisdictions, Holliday ISD, and the NRPC is located in a region of the country that is moderately susceptible to a lightning strike. Therefore, lightning could occur at any location within the entire planning area. It is assumed that the entire Archer County planning area is uniformly exposed to the threat of lightning.

EXTENT

According to the NOAA, the average number of cloud-to-ground flashes for the State of Texas between 2007 and 2016 was 11.3 flashes per square mile. Vaisala's U.S. National Lightning Detection Network lightning flash density map (Figure 8-1) shows a range of six to twenty cloud-to-ground lightning

flashes per square mile per year for the entire Archer County planning area. This rate equates to approximately 5,550 to 18,500 flashes per year for the entire planning area.

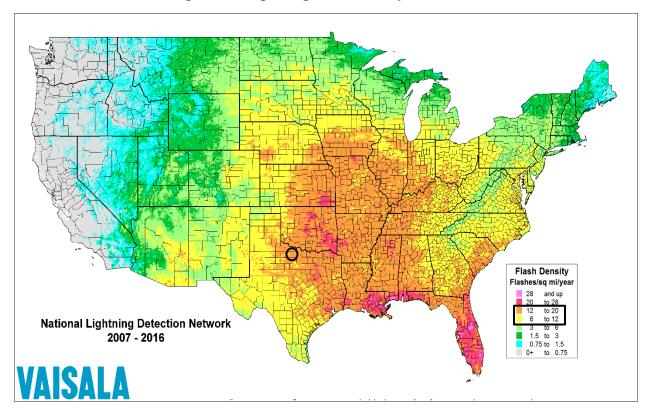


Figure 8-1. Lightning Flash Density, 2007-2016

The extent for lightning can be expressed in terms of the number of strikes in an interval. NOAA utilizes lightning activity levels (LALs) on a scale from 1-6. LAL rankings reflect the frequency of cloud-to-ground lightning either forecast or observed (Table 8-1).

Table 8-1. NOAA Lightning Activity Levels (LAL)

LAL	CLOUD & STORM DEVELOPMENT	LIGHTNING STRIKES/ 15 MIN
1	No thunderstorms.	-
2	Cumulus clouds are common but only a few reach the towering cumulus stage. A single thunderstorm must be confirmed in the observation area. The clouds produce mainly virga, but light rain will occasionally reach the ground. Lightning is very infrequent.	1-8
3	Towering cumulus covers less than two-tenths of the sky. Thunderstorms are few, but two to three must occur within the observation area. Light to moderate rain will reach the ground, and lightning is infrequent.	9-15
4	Towering cumulus covers two to three-tenths of the sky. Thunderstorms are scattered and more than three must occur	16-25

LAL	CLOUD & STORM DEVELOPMENT	LIGHTNING STRIKES/ 15 MIN
	within the observation area. Moderate rain is common and lightning is frequent.	
5	Towering cumulus and thunderstorms are numerous. They cover more than three-tenths and occasionally obscure the sky. Rain is moderate to heavy and lightning is frequent and intense.	>25
6	Similar to LAL 3 except thunderstorms are dry.	

The NCEI does not include the LAL for historical lightning events, therefore in order to determine the extent of lightning strikes, the yearly average range of estimated number of lightning strikes within the planning area (5,550 to 18,500 flashes) and a cloud-to-ground flash density of six to twenty per square mile were divided by the number¹ of thunderstorm events that occur annually in the planning area. Archer County, including all participating jurisdictions, should expect an average range of eleven to thirty-eight lightning strikes within 15 minutes at any given time during a lightning or combined lightning and thunderstorm event, indicating lightning strikes have an average LAL range of 3 to 6.

HISTORICAL OCCURRENCES

Since January 1996, there have been no recorded lightning events reported as having impacted the Archer County Planning Area², based upon NCEI records. Holliday ISD reported that one lightning struck the HVAC system at the Gymnasium, resulting in damages. It is highly likely multiple lightning occurrences have gone unreported before and during the recording period. The NCEI is a national data source organized under the National Oceanic and Atmospheric Administration, and considered a reliable resource for hazards. However, the flash density for the planning area along with input from local team members indicates regular lightning occurrences that simply have not been reported.

Table 8-2. Historical Hail Events, 1955-2018

JURISDICTION	DATE	INJURIES	FATALITIES	PROPERTY DAMAGE	CROP DAMAGE
Holliday ISD	2015	0	0	\$10,000	\$0
TOTAL LOSSES	(Max Extent)	0	0		

² The Archer County Planning Area includes the NRPC which is located 2.5 miles north of the Archer County line in the City of Wichita Falls. The risk analysis for the NRPC is considered similar to Archer County due to its proximity. The NRPC has no reported damages or impacts reported for their facilities or employees as a result of lightning.

¹ Analysis includes the highest number of events recorded in a given year during the reporting period in order to account for typical under reporting of thunderstorm and lightning events.

PROBABILITY OF FUTURE EVENTS

Based on historical records and input from the planning team the probability of occurrence for future lightning events in the Archer County planning area, including all participating jurisdictions, Holliday ISD, and the NRPC is considered highly likely, or an event probable in the next year. The planning team stated that lightning occurs regularly in the area. According to NOAA, the Archer County planning area is located in an area of the country that experiences six to twenty lightning flashes per square mile per year (approximately 5,550 to 18,500 flashes per year). Given this estimated probability of events, it can be expected that future lightning events will continue to threaten life and cause minor property damages throughout the planning area, including all participating jurisdictions, Holliday ISD, and the NRPC.

VULNERABILITY AND IMPACT

Vulnerability is difficult to evaluate since lightning events can occur at different strength levels, in random locations, and can create a broad range of damages depending on the strike location. Due to the randomness of these events, all existing and future structures and facilities in the entire Archer County planning area could potentially be impacted and remain vulnerable to possible injury and property loss from lightning strikes. The Archer County planning area hasn't had any reported lightning events, however the county, including all participating jurisdictions, Holliday ISD, and the NRPC are vulnerable and could be impacted by lightning.

The direct and indirect losses associated with these events include injury and loss of life, damage to structures and infrastructure, agricultural losses, utility failure (power outages), and stress on community resources. The entire population of the Archer County planning area, is considered exposed to the lightning hazard. The peak lightning season in the State of Texas is from June to August; however, the most fatalities occur in July. Fatalities occur most often when people are outdoors and/or participating in some form of recreation. Population located outdoors is considered at risk and more vulnerable to a lightning strike compared to being inside a structure. Students and faculty participating in outdoor functions at Holliday ISD would be more vulnerable. In addition, NRPC staff that travel or work intermittently outdoors may face more exposure to the hazard during extreme events. Moving to a lower risk location will decrease a person's vulnerability.

The entire general building stock and all infrastructure of the Archer County planning area, are considered exposed to the lightning hazard. Lightning can be responsible for damages to buildings, cause electrical, forest and/or wildfires, and damage infrastructure such as power transmission lines and communication towers. Agricultural losses can be extensive due to lightning and resulting fires.

The following critical facilities would be vulnerable to lightning events in each participating jurisdiction:

Table 8-3. Critical Facilities at Risk by Jurisdiction

JURISDICTION	CRITICAL FACILITIES
Archer County	None (County Government facilities are located within incorporated jurisdictional boundaries)
City of Holliday	1 Government Facility, 1 Police Station, 1 Fire Station, 1 Water Treatment Facility
Holliday ISD	8 School Facilities (including schools, support facilities, transportation facility, administration), 3 Athletic Fields
Town of Lakeside City	2 Water/Wastewater Treatment Facility, 1 Water Tower, 1 Water Ground Storage Facility, 2 Lift Stations, 1 Government Facility, 1 Generator (located at critical lift station)
Town of Megargel	1 Government Facility, 2 Fire Stations, 1 Evacuation Facility, 2 Water/Wastewater Treatment Facilities
City of Scotland	1 Fire Station, 1 Water Treatment Facility, 1 Government Facility
Town of Windthorst	1 Fire Station, 2 Government Facilities, 1 School, 1 Water Treatment Facility
NRPC	1 Office Building

Impact of lightning experienced in the Archer County planning area has resulted in no injuries or fatalities. Impact of lightning events experienced in the Archer County planning area, including all participating jurisdictions, Holliday ISD, and the NRPC would be "Limited," and injuries and illnesses would be treatable with first aid. The quality of life lost would be minor, and facilities would be shut down for 24 hours or less. Overall, the average loss estimate for the entire Archer County planning area is negligible.

Table 8-4. Potential Annualized Losses by Jurisdiction³

JURISDICTION	PROPERTY & CROP LOSS	ANNUAL LOSS ESTIMATE
Archer County	\$0	\$0
City of Holliday	\$0	\$0
Holliday ISD	\$10,000	\$435
Town of Lakeside City	\$0	\$0
Town of Megargel	\$0	\$0

Archer County | Hazard Mitigation Action Plan | Page 5

³ Damage values are in 2019 dollars.

JURISDICTION	PROPERTY & CROP LOSS	ANNUAL LOSS ESTIMATE
City of Scotland	\$0	\$0
Town of Windthorst	\$0	\$0
NRPC	\$0	\$0

Assessment of Impacts

Lightning events have the potential to pose a significant risk to people and can create dangerous and difficult situations for public health and safety officials. Impacts to the planning area can include:

- Individuals exposed to the storm can be directly struck, posing significant health risks and potential death.
- > Structures can be damaged or crushed by falling trees damaged by lightning, which can result in physical harm to the occupants.
- Lightning strikes can result in widespread power outages increasing the risk to more vulnerable portions of the population who rely on power for health and/or life safety.
- Extended power outage often results in an increase in structure fires and carbon monoxide poisoning as individuals attempt to cook or heat their homes with alternate, unsafe cooking or heating devices, such as grills.
- Lightning strikes can be associated with structure fires and wildfires, creating additional risk to residents and first responders.
- ➤ Emergency operations and services may be significantly impacted due to power outages and/or loss of communications.
- > City or county departments may be damaged, delaying response and recovery efforts for the entire community.
- Economic disruption due to power outages and fires negatively impacts the programs and services provided by the community due to short and long term loss in revenue.
- Some businesses not directly damaged by lightning events may be negatively impacted while utilities are being restored, further slowing economic recovery.
- > Businesses that are more reliant on utility infrastructure than others may suffer greater damages without a backup power source.

The economic and financial impacts of lightning on the area will depend entirely on the scale of the event, what is damaged, and how quickly repairs to critical components of the economy can be implemented. The level of preparedness and pre-event planning done by the county, communities, local businesses, and citizens will also contribute to the overall economic and financial conditions in the aftermath of any lightning event.

SECTION 9: THUNDERSTORM WIND

Hazard Description	1
Location	
Extent	2
Historical Occurrences	3
Significant Events	6
Probability of Future Events	
Vulnerability and Impact	7
Assessment of Impacts	9

HAZARD DESCRIPTION

Thunderstorms create extreme wind events which includes straight line winds. Wind is the horizontal motion of the air past a given point, beginning with differences in air pressures. Pressure that is higher at one place than another sets up a force pushing from the high toward the low pressure; the greater the difference in pressures, the stronger the force. The distance between the area of high pressure and the area of low pressure also determines how fast the moving air is accelerated.

Thunderstorms are created when heat and moisture near the Earth's surface are transported to the upper levels of the atmosphere. By-products of this process are the clouds, precipitation, and wind that become the thunderstorm.

According to the National Weather Service (NWS), a thunderstorm occurs when thunder accompanies rainfall. Radar observers use the intensity of radar echoes to distinguish between rain showers and thunderstorms.



Straight line winds are responsible for most thunderstorm wind damages. One type of straight line wind, the downburst, is a small area of rapidly descending air beneath a thunderstorm. A downburst can cause damage equivalent to a strong tornado and make air travel extremely hazardous.

LOCATION

Thunderstorms wind events can develop in any geographic location, and are considered a common occurrence in Texas. Therefore a thunderstorm wind event could occur at any location within Archer County's planning area, including all participating jurisdictions, Holliday ISD, and the NRPC, as these storms develop randomly and are not confined to any geographic area within the County. It is assumed that the entire Archer County planning area is uniformly exposed to the threat of thunderstorms winds.

EXTENT

The extent or magnitude of a thunderstorm wind event is measured by the Beaufort Wind Scale. Table 9-1 describes the different intensities of wind in terms of speed and effects, from calm to violent and destructive.

Table 9-1. Beaufort Wind Scale¹

FORCE	WIND (MHP)	WMO CLASSIFICATION	APPEARANCE OF WIND EFFECTS
0	Less than 1	Calm	Calm, smoke rises vertically
1	1-3	Light Air	Smoke drift indicates wind direction, still wind vanes
2	4-8	Light Breeze	Wind felt on face, leaves rustle, vanes begin to move
3	9-14	Gentle Breeze	Leaves and small twigs constantly moving, light flags extended
4	15-21	Moderate Breeze	Dust, leaves and loose paper lifted, small tree branches move
5	22-28	Fresh Breeze	Small trees in leaf begin to sway
6	29-36	Strong Breeze	Larger tree branches moving, whistling in wires
7	37-44	Near Gale	Whole trees moving, resistance felt walking against wind
8	45-53	Gale	Whole trees in motion, resistance felt walking against wind
9	54-62	Strong Gale	Slight structural damage occurs, slate blows off roofs
10	63-72	Storm	Seldom experienced on land, trees broken or uprooted, "considerable structural damage"
11	73-83	Violent Storm	If experienced on land, widespread damage
12	84+	Hurricane	Violence and destruction

Figure 9-1 displays the wind zones as derived from NOAA.

¹ Source: World Meteorological Organization

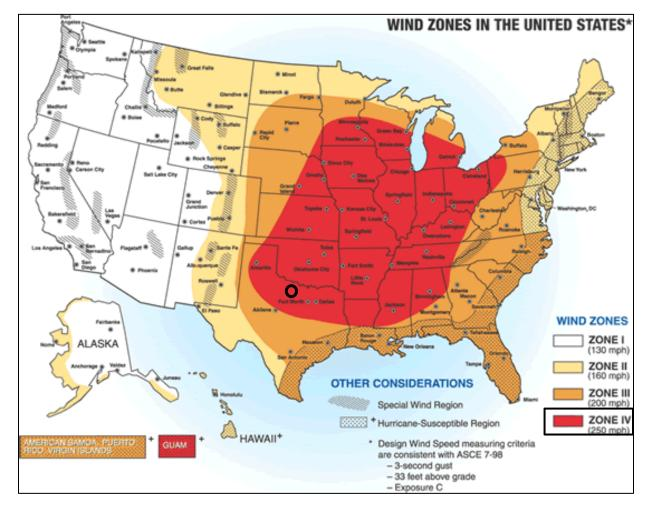


Figure 9-1. Wind Zones in the United States²

On average, the planning area experiences one to two thunderstorm wind events every year. The planning area is located in Zone IV, meaning they can experience winds up to 250 mph. Archer County has experienced a significant wind event or an event with winds in the range of "Force 11" on the Beaufort Wind Scale with winds at or above 73 mph.

HISTORICAL OCCURRENCES

Tables 9-2, 9-3, and 9-4 depict historical occurrences of thunderstorm wind events for the Archer County planning area according to the National Centers for Environmental Information (NCEI) data. Since January 1955, 96 thunderstorm wind events are known to have impacted the Archer County planning area, based upon NCEI records. Table 9-3 presents information on known historical events impacting the Archer County planning area with resulting damages, injuries or fatalities. It is important

² Archer County is indicated by the circle.

to note that high wind events associated with other hazards, such as tornadoes, are not accounted for in this section.

The NCEI is a national data source organized under the National Oceanic and Atmospheric Administration. The NCEI is the largest archive available for climate data; however, it is important to note that the only incidents recorded are those that are reported to the NCEI from 1955 to 2018 have been factored into this risk assessment. In the tables that follow throughout this section, some occurrences seem to appear multiple times in one table. This is due to reports from various locations throughout the County. In addition, property damage estimates are not always available. Where an estimate has been provided in a table for losses, the dollar amounts have been altered to indicate the damage in 2019 dollars.

Historical thunderstorm wind data for the all participating jurisdictions are provided on a County-wide basis per the NCEI database. Holliday ISD is included in the City of Holliday.

Table 9-2. Historical Thunderstorm Wind Events with Reported Damages, 1955-2018

MAXIMUM WIND SPEED RECORDED (MPH)	NUMBER OF REPORTED EVENTS
0-30	17
31-40	0
41-50	3
51-60	45
61-70	15
71-80	2
81-90	0
91-100	0
Unknown	14

Table 9-3. Historical Thunderstorm Wind Events, 1955-2018³

JURISDICTION	DATE	TIME	MAGNITUDE (MPH)	DEATHS	INJURIES	PROPERTY DAMAGE	CROP DAMAGE
Archer County	4/9/1990	8:30 PM	Unknown	0	12	\$0	\$0
Town of Windthorst	4/17/1995	7:00 PM	Unknown	0	0	\$8,466	\$0
Archer County	5/23/1995	5:45 PM	2	0	0	\$84,490	\$0

³ Only recorded events with fatalities, injuries or damages are listed. Magnitude is listed when available. Damage values are in 2019 dollars.

JURISDICTION	DATE	TIME	MAGNITUDE (MPH)	DEATHS	INJURIES	PROPERTY DAMAGE	CROP DAMAGE
Archer County	9/23/1996	8:30 PM	Unknown	0	0	\$326	\$0
Archer County	5/8/1997	6:45 PM	Unknown	0	0	\$803	\$0
Archer County	5/8/1997	7:00 PM	Unknown	0	0	\$161	\$0
City of Scotland	5/30/1997	3:40 AM	Unknown	0	0	\$8,032	\$0
Archer County	6/16/1997	8:30 PM	Unknown	0	0	\$6,418	\$0
Archer County	6/16/1997	9:00 PM	52	0	0	\$160	\$0
Archer County	5/8/1998	6:25 PM	Unknown	0	0	\$16,588	\$0
Town of Windthorst	6/19/1998	7:40 PM	Unknown	0	0	\$1,578	\$0
Archer County	4/12/1999	11:15 PM	Unknown	0	0	\$23,212	\$0
City of Holliday	3/7/2000	5:45 PM	Unknown	0	0	\$3,756	\$0
City of Holliday	4/13/2002	9:30 AM	Unknown	0	0	\$28,608	\$0
City of Holliday	6/15/2002	9:18 PM	Unknown	0	0	\$35,741	\$0
Town of Windthorst	10/18/2002	10:00 PM	Unknown	0	0	\$14	\$0
City of Scotland	4/5/2003	9:40 PM	56	0	0	\$700	\$0
Archer County	3/4/2004	12:54 PM	69	0	0	\$686,203	\$0
City of Holliday	3/4/2004	1:03 PM	69	0	0	\$343,102	\$0
City of Holliday (Holliday ISD) ⁴	3/4/2004	1:03 PM	69	0	0	\$1,600,000	\$0
Town of Megargel	3/4/2004	12:40 PM	61	0	0	\$41,172	\$0
City of Holliday	6/12/2004	9:46 PM	52	0	0	\$4,745	\$0
Town of Lakeside City	8/15/2006	5:30 PM	52	0	0	\$63	\$0
City of Scotland	5/8/2007	6:20 PM	52	0	0	\$3,710	\$0
City of Scotland	5/21/2007	4:40 PM	61	0	0	\$247	\$0
Archer County	5/1/2011	3:56 AM	56	0	0	\$11,382	\$0
Town of Windthorst	8/16/2013	3:35 AM	61	0	0	\$164,951	\$0
City of Scotland	8/16/2013	3:25 AM	52	0	0	\$5,498	\$0

⁴ Information provided by the Holliday ISD.

JURISDICTION	DATE	TIME	MAGNITUDE (MPH)	DEATHS	INJURIES	PROPERTY DAMAGE	CROP DAMAGE
Town of Lakeside City	6/23/2014	3:25 AM	56	0	0	\$5,395	\$0
City of Scotland	5/6/2015	6:10 PM	52	0	0	\$1,082	\$0
City of Holliday	5/28/2015	5:21 PM	56	0	0	\$2,163	\$0
Town of Lakeside City	9/19/2017	4:15 PM	56	0	0	\$8,336	\$0
Town of Windthorst	5/2/2018	7:25 PM	70	0	0	\$10,223	\$0

Table 9-4. Summary of Historical Thunderstorm Wind Events, 1955-2018

JURISDICTION	NUMBER OF EVENTS	MAGNITUDE	DEATHS	INJURIES	PROPERTY DAMAGE	CROP DAMAGE
Archer County	33	69 mph	0	12	\$829,743	\$0
City of Holliday	11	78 mph	0	0	\$418,115	\$0
Holliday ISD	1	78 mph	0	0	\$1,600,000	\$0
Town of Lakeside City	8	61 mph	0	0	\$13,795	\$0
Town of Megargel	5	61 mph	0	0	\$41,172	\$0
City of Scotland	7	61 mph	0	0	\$19,269	\$0
Town of Windthorst	11	70 mph	0	0	\$185,232	\$0
NRPC ⁵	72	74 mph	0	0	\$0	\$0
TOTAL LOSSES		(Max Extent)	0	12	\$3,107	7,325

Significant Events

March 4, 2004 Archer County/City of Holliday

Damages were reported in the City of Holliday and the Archer County area on the north side of the lake. All of the siding was ripped off one home, while the roof on a new two-story home flew off and destroyed a shed. Boats were scattered along the roadside in places far from the lake. A boat dock was also moved many yards and power lines were downed. In all it was estimated that 31 homes sustained damage, mostly to the rooftops.

A Holliday ISD school sustained heavy damage. The south wall of the gym collapsed and a building that was used to store football equipment was destroyed. The restroom next to the football field also

⁵ The NRPC is located 2.5 miles north of the Archer County line in the City of Wichita Falls. The summary data for the NRPC represents the number of events for the City of Wichita Falls as reported in the NCEI. Thunderstorm Wind events are not available at the parcel or address level through the NECI or any other reliable source. The NRPC has no reported damages or impacts reported for their facilities or employees as a result of Thunderstorm Wind.

lost part of its roof. Extensive damage was seen on the softball field and debris scattered across the parking lot damaging student and faculty vehicles.

August 16, 2013 - City of Windthorst

Structural damage was reported in Windthorst with numerous downed trees, power lines and poles.

December 26, 2018- Town of Lakeside City

The Fire department reported 2 barns destroyed, a house with all windows blown out by debris, a barn wrapped in power lines, and 4 power poles down.

PROBABILITY OF FUTURE EVENTS

Most thunderstorm winds occur during the months of March, April, May, and September. Based on available records of historic events, there have been 96 events in a 64 year reporting period. In addition, 72 events in a 64 year period were reported for the NRPC. This frequency supports a probability of one to two events every year. Even though the intensity of thunderstorm wind events is not always damaging for the Archer County planning area, the frequency of occurrence for a thunderstorm wind event is highly likely. This means that an event is probable within the next year for the Archer County planning area, including all participating jurisdictions, Holliday ISD, and the NRPC.

VULNERABILITY AND IMPACT

Vulnerability is difficult to evaluate since thunderstorm wind events can occur at different strength levels, in random locations, and can create relatively narrow paths of destruction. Due to the randomness of these events, all existing and future structures and facilities in the Archer County planning area, including all participating jurisdictions, could potentially be impacted and remain vulnerable to possible injury and property loss from strong winds.

Trees, power lines and poles, signage, manufactured housing, radio towers, concrete block walls, storage barns, windows, garbage recepticles, brick facades, and vehicles, unless reinforced, are vulnerable to thunderstorm wind events. More severe damage involves windborne debris; in some instances, patio furniture and other lawn items have been reported to have been blown around by wind and, very commonly, debris from damaged structures in turn have caused damage to other buildings not directly impacted by the event. In numerous instances roofs have been reported as having been torn off of buildings. The portable buildings used at various locations within Holliday ISD, locations would be more vulnerable to thunderstorm wind events than typical site built structures and could potentially pose a greater risk for wind-blown debris. In addition, some of the ISD structures feature roof top Air Conditioning Units that would be vulnerable to high winds flying debris. These structures would also be more vulnerable. These units would also pose the additional threat of contributing to flying debris, causing additional damages to campus structures.

The US Census data indicates a total of 406 manufactured homes (approximately 9.8%) located in the Archer County planning area, including all participating jurisdictions, (Table 9-5). In addition, 52.7% (approximately 2,189 structures) of the residential structures in the Archer County planning area were built before 1980. In addition, while the NRPC structure is not a manufactured home, it was built prior

to 1980. These structures would typically be built to lower or less stringent construction standards than newer construction and may be more susceptible to damages during significant wind events.

Table 9-5. Structures at Greater Risk by Jurisdiction

JURISDICTION	MANUFACTURED HOMES	SFR STRUCTURES BUILT BEFORE 1980
Archer County ⁶	406	2,189
City of Holliday ⁷	77	375
Town of Lakeside City	0	154
Town of Megargel	11	120
City of Scotland	21	94
Town of Windthorst	32	99
NRPC	0	1

The following critical facilities would be vulnerable to thunderstorm wind events in each participating jurisdiction:

Table 9-6. Critical Facilities at Risk by Jurisdiction

JURISDICTION	CRITICAL FACILITIES
Archer County	None (County Government facilities are located within incorporated jurisdictional boundaries)
City of Holliday	1 Government Facility, 1 Police Station, 1 Fire Station, 1 Water Treatment Facility
Holliday ISD	8 School Facilities (including schools, support facilities, transportation facility, administration), 3 Athletic Fields
Town of Lakeside City	2 Water/Wastewater Treatment Facility, 1 Water Tower, 1 Water Ground Storage Facility, 2 Lift Stations, 1 Government Facility, 1 Generator (located at critical lift station)
Town of Megargel	1 Government Facility, 2 Fire Stations, 1 Evacuation Facility, 2 Water/Wastewater Treatment Facilities
City of Scotland	1 Fire Station, 1 Water Treatment Facility, 1 Government Facility

⁶ County totals includes all jurisdictions and unincorporated areas within the county.

⁷ Holliday ISD facilities are included under the City of Holliday.

JURISDICTION	CRITICAL FACILITIES
Town of Windthorst	1 Fire Station, 2 Government Facilities, 1 School, 1 Water Treatment Facility
NRPC	1 Office Building

A thunderstorm wind event can also result in traffic disruptions, injuries and in rare cases, fatalities. Impact of thunderstorms winds experienced in the Archer County planning area has resulted in twelve injuries and no fatalities. Impact of thunderstorm wind events experienced in the entire Archer County planning area would be "Minor," and injuries and illnesses would be treatable with first aid, ten percent or more of property damaged or destroyed, and facilities would be shut down for up to one week. Overall, the average loss estimate (in 2019 dollars) is \$3,107,325, having an approximate annual loss estimate of \$48,552 (Table 9-7).

Table 9-7. Potential Annualized Losses by Jurisdiction

JURISDICTION	PROPERTY & CROP LOSS	ANNUAL LOSS ESTIMATES
Archer County	\$829,743	\$12,965
City of Holliday	\$418,115	\$6,533
Holliday ISD	\$1,600,000	\$25,000
Town of Lakeside City	\$13,794	\$216
Town of Megargel	\$41,172	\$643
City of Scotland	\$19,269	\$301
Town of Windthorst	\$185,232	\$2,894
NRPC	\$0	\$0
Planning Area	\$3,107,325	\$48,552

Assessment of Impacts

Thunderstorm wind events have the potential to pose a significant risk to people and can create dangerous and difficult situations for public health and safety officials. Impacts to the planning area can include:

- Individuals exposed to the storm can be struck by flying debris, falling limbs, or downed trees causing serious injury or death.
- Structures can be damaged or crushed by falling trees, which can result in physical harm to the occupants.
- > Significant debris and downed trees can result in emergency response vehicles being unable to access areas of the community.

- > Downed power lines may result in roadways being unsafe for use, which may prevent first responders from answering calls for assistance or rescue.
- During exceptionally heavy wind events, first responders may be prevented from responding to calls, as the winds may reach a speed in which their vehicles and equipment are unsafe to operate.
- > Thunderstorm wind events often result in widespread power outages increasing the risk to more vulnerable portions of the population who rely on power for health and/or life safety.
- Extended power outage often results in an increase in structure fires and carbon monoxide poisoning, as individuals attempt to cook or heat their homes with alternate, unsafe cooking or heating devices, such as grills.
- First responders are exposed to downed power lines, unstable and unusual debris, hazardous materials, and generally unsafe conditions.
- > Emergency operations and services may be significantly impacted due to damaged facilities and/or loss of communications.
- Critical staff may be unable to report for duty, limiting response capabilities.
- City or county departments may be damaged, delaying response and recovery efforts for the entire community.
- ➤ Private sector entities that the City and its residents rely on, such as utility providers, financial institutions, and medical care providers may not be fully operational and may require assistance from neighboring communities until full services can be restored.
- Economic disruption negatively impacts the programs and services provided by the community due to short and long term loss in revenue.
- > Some businesses not directly damaged by thunderstorm wind events may be negatively impacted while roads are cleared and utilities are being restored, further slowing economic recovery.
- Older structures built to less stringent building codes may suffer greater damage as they are typically more vulnerable to thunderstorm winds.
- Large scale wind events can have significant economic impact on the affected area, as it must now fund expenses such as infrastructure repair and restoration, temporary services and facilities, overtime pay for responders, and normal day-to-day operating expenses.
- > Businesses that are more reliant on utility infrastructure than others may suffer greater damages without a backup power source.
- Activities at locations such as Lake Kickapoo and Lake Olney attract tourism including hiking, camping, boating, and fishing throughout the year. A large thunderstorm wind event could impact recreational activities, placing visitors in imminent danger, potentially requiring emergency services or evacuations.
- > Recreational areas and parks may be damaged or inaccessible due to downed trees or debris, causing temporary impacts to area businesses.

The economic and financial impacts of thunderstorm winds on the area will depend entirely on the scale of the event, what is damaged, and how quickly repairs to critical components of the economy can be implemented. The level of preparedness and pre-event planning done by the community, local businesses, and citizens will also contribute to the overall economic and financial conditions in the aftermath of any thunderstorm wind event.

SECTION 10: TORNADO

Hazard Description	1
Location	
Extent	2
Historical Occurrences	5
Significant Events	7
Probability of Future Events	
Vulnerability and Impact	8
Assessment of Impacts	10

HAZARD DESCRIPTION



Tornadoes are among the most violent storms on the planet. A tornado is a rapidly rotating column of air extending between, and in contact with, a cloud and the surface of the earth. The most violent tornadoes are capable of tremendous destruction and have wind speeds of 250 miles per hour or more. In extreme cases, winds may approach 300 miles per hour. Damage paths can be in excess of one mile wide and 50 miles long.

The most powerful tornadoes are produced by "Supercell Thunderstorms." These thunderstorms are created when horizontal wind shears (winds moving in different directions at different altitudes) begin to rotate the storm. This horizontal rotation can be tilted vertically by violent updrafts, and the rotation radius can shrink, forming a vertical column of very quickly swirling air. This rotating air can eventually reach the ground, forming a tornado.

Table 10-1. Variations among Tornadoes

WEAK TORNADOES	STRONG TORNADOES	VIOLENT TORNADOES
 69% of all tornadoes Less than 5% of tornado deaths Lifetime 1-10+ minutes Winds less than 110 mph 	 29% of all tornadoes Nearly 30% of all tornado deaths May last 20 minutes or longer Winds 110 – 205 mph 	 2% of all tornadoes 70% of all tornado deaths Lifetime can exceed one hour Winds greater than 205 mph

LOCATION

Tornadoes do not have any specific geographic boundary and can occur throughout the Archer County planning area uniformly. It is assumed that the entire Archer County planning area including all participating jurisdictions, Holliday ISD, and the NRPC, are uniformly exposed to tornado activity. The entire Archer County planning area is located in Wind Zone IV (Figure 10-1), where tornado winds can be as high as 250 mph.

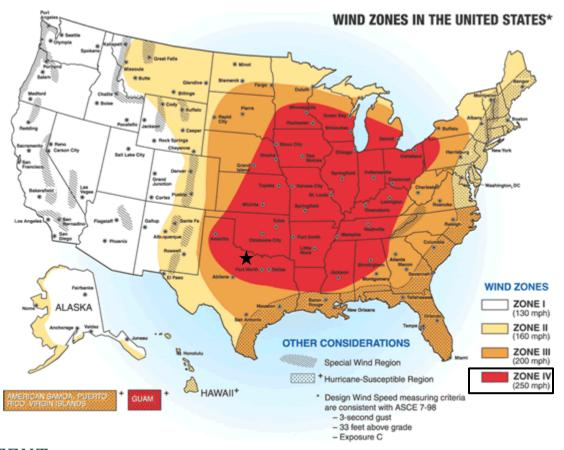


Figure 10-1. FEMA Wind Zones in the United States¹

EXTENT

The destruction caused by tornadoes ranges from light to inconceivable, depending on the intensity, size, and duration of the storm. Typically, tornadoes cause the greatest damage to structures of light construction, such as residential homes (particularly mobile homes).

¹ Archer County is indicated by the star.

Table 10-2. The Fujita Tornado Scale²

F-SCALE NUMBER	INTENSITY	WIND SPEED (MPH)	TYPE OF DAMAGE DONE	PERCENT OF APPRAISED STRUCTURE VALUE LOST DUE TO DAMAGE
F0	Gale Tornado	40 – 72	Some damage to chimneys; breaks branches off trees; pushes over shallow-rooted trees; damages sign boards.	None Estimated
F1	Moderate Tornado	73 – 112	The lower limit is the beginning of hurricane wind speed; peels surface off roofs; mobile homes pushed off foundations or overturned; moving autos pushed off roads; attached garages may be destroyed.	0% – 20%
F2	Significant Tornado	113 – 157	Considerable damage. Roofs torn off frame houses; mobile homes demolished; boxcars pushed over; large trees snapped or uprooted; light object missiles generated.	50% – 100%
F3	Severe Tornado	158 – 206	Roofs and some walls torn off well-constructed houses; trains overturned; most trees in forest uprooted.	100%
F4	Devastating Tornado	207 – 260	Well-constructed homes leveled; structures with weak foundations blown off some distance; cars thrown and large missiles generated.	100%
F5	Incredible Tornado	261 – 318	Strong frame houses lifted off foundations and carried considerable distances to disintegrate; automobile sized missiles flying through the air in excess of 330 yards; trees debarked; steel reinforced concrete badly damaged.	100%

_

² Source: http://www.tornadoproject.com/fscale/fscale.htm

Tornado magnitudes prior to 2005 were determined using the traditional version of the Fujita Scale (Table 10-2). Since February 2007, the Fujita Scale has been replaced by the Enhanced Fujita Scale (Table 10-3), which retains the same basic design and six strength categories as the previous scale. The newer scale reflects more refined assessments of tornado damage surveys, standardization, and damage consideration to a wider range of structures.

Table 10-3. Enhanced Fujita Scale for Tornadoes

STORM CATEGORY	DAMAGE LEVEL	3 SECOND GUST (MPH)	DESCRIPTION OF DAMAGES	PHOTO EXAMPLE
EF0	Gale	65 – 85	Some damage to chimneys; breaks branches off trees; pushes over shallow-rooted trees; damages sign boards.	The latest and the la
EF1	Weak	86 – 110	The lower limit is the beginning of hurricane wind speed; peels surface off roofs; mobile homes pushed off foundations or overturned; moving autos pushed off roads; attached garages may be destroyed.	
EF2	Strong	111 – 135	Considerable damage; roofs torn off frame houses; mobile homes demolished; boxcars pushed over; large trees snapped or uprooted; light object missiles generated.	
EF3	Severe	136 – 165	Roof and some walls torn off well-constructed houses; trains overturned; most trees in forest uprooted.	
EF4	Devastating	166 – 200	Well-constructed homes leveled; structures with weak foundations blown off some distance; cars thrown and large missiles generated.	
EF5	Incredible	200+	Strong frame houses lifted off foundations and carried considerable distances to disintegrate; automobile sized missiles flying through the air in excess of 330 yards; trees debarked; steel reinforced concrete badly damaged.	

Both the Fujita Scale and Enhanced Fujita Scale should be referenced in reviewing previous occurrences since tornado events prior to 2007 will follow the original Fujita Scale. The largest

magnitude reported within the planning area is an F4 on the Fujita Scale, a "Devastating Tornado." Based on the planning areas location in Wind Zone IV, the planning area could experience anywhere from an EF0 to EF5 depending on the wind speed.

The events in Archer County have been between EF0 and EF5 (Table 10-4). Therefore, the range of intensity that the Archer County planning area, including all participating jurisdictions, would be expected to mitigate is a tornado event that would be a low to incredible risk, an EF0 to EF5.

HISTORICAL OCCURRENCES

Only reported tornadoes were factored into the Risk Assessment. It is likely that a high number of occurrences have gone unreported over the past 69 years. Historical tornado data for the county, all participating jurisdictions, Holliday ISD, and the NRPC is provided within a jurisdiction-wide basis per the NCEI database.

Figure 10-2 identifies the locations of previous occurrences in the Archer County planning area from 1950 through 2018. A total of 30 events have been recorded by the Storm Prediction Center (NOAA) and NCEI databases for the entire Archer County planning area.

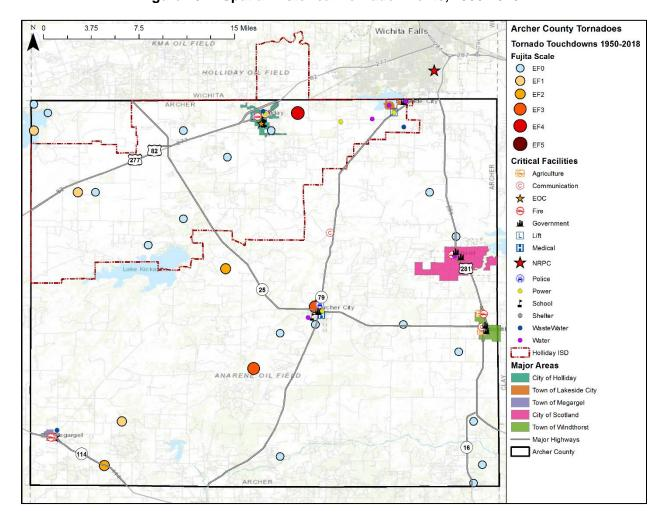


Figure 10-2. Spatial Historical Tornado Events, 1950-2018³

Table 10-4. Historical Tornado Events, 1950-2018⁴

JURISDICTION	DATE	TIME	MAGNITUDE	DEATHS	INJURIES	PROPERTY DAMAGE	CROP DAMAGE
Archer County	4/25/1957	4:05 PM	F0	0	0	\$277	\$0
Archer County	4/8/1961	3:00 PM	F3	0	1	\$0	\$0
Archer County	4/10/1979	5:50 PM	F4	0	0	\$9,107	\$0
Archer County	5/12/1982	7:30 PM	F1	0	0	\$81	\$0
Archer County	4/21/1985	6:36 PM	F2	0	0	\$601,471	\$0

³ Source: NOAA Records

⁴ Only recorded events with fatalities, injuries or damages are listed. Magnitude is listed when available. Damage values are in 2019 dollars.

JURISDICTION	DATE	TIME	MAGNITUDE	DEATHS	INJURIES	PROPERTY DAMAGE	CROP DAMAGE
Archer County	5/14/1986	6:30 PM	F3	0	4	\$5,904,245	\$0
Archer County	9/2/1986	11:30 AM	F0	0	0	\$58,346	\$0
Archer County	4/26/1994	12:27 PM	F2	0	0	\$872,418	\$0
Archer County	5/27/2000	12:28 PM	F0	0	0	\$3,749	\$0

Table 10-5. Summary of Historical Events, 1950-2018⁵

JURISDICTION	Number of Events	MAGNITUDE	DEATHS	INJURIES	PROPERTY DAMAGE	CROP DAMAGE
Archer County	21	EF5	0	5	\$7,449,694	\$0
City of Holliday	1	EF0	0	0	\$0	\$0
Town of Lakeside City	0	NA	NA	NA	NA	NA
Town of Megargel	0	NA	NA	NA	NA	NA
City of Scotland	1	EF0	0	0	\$0	\$0
Town of Windthorst	4	EF0	0	0	\$0	\$0
NRPC ⁶	4	EF5	0	0	\$0	\$0
TOTAL LOSSES	30	(Max Extent)	0	5	\$7,449	,694

Significant Events

May 14, 1986 - Archer County

Golf ball size hail fell one mile west of Archer City and moved east- northeast through the south side of Windthorst and then into Clay County to Midway. The tornado destroyed several mobile homes and damaged several houses near Windthorst. Four people were injured in Windthorst. Damages amounted to \$1.5 million in Archer County.

May 6, 2015 - Archer County

A tornado was reported east of Lake Kickapoo. The tornado initially moved east crossing State Highway 25 about 5.5 miles northwest of Archer County. The tornado began to curve northeast as it approached State Highway 79 and crossed the highway about 4 miles north of Archer City and then turned north and downed transmission lines.

⁵ Damages reported in 2019 dollars.

⁶ The NRPC is located 2.5 miles north of the Archer County line in the City of Wichita Falls. The summary data for the NRPC represents the number of events for the City of Wichita Falls as reported in the NCEI. Tornado events are not available at the parcel or address level through the NECI or any other reliable source. The NRPC has no reported damages or impacts reported for their facilities or employees as a result of tornados.

PROBABILITY OF FUTURE EVENTS

Tornadic storms can occur at any time of year and at any time of day, but they are typically more common in the spring months during the late afternoon and evening hours. A smaller, high frequency period can emerge in the fall during the brief transition between the warm and cold seasons. According to historical records, Archer County, including all participating jurisdictions, can experience a tornado touchdown approximately once every two to three years. This frequency supports a likely probability of future events for Archer County, including all participating jurisdictions, Holliday ISD, and the NRPC.

VULNERABILITY AND IMPACT

Because tornadoes often cross jurisdictional boundaries, all existing and future buildings, facilities, and populations in the entire Archer County planning area, including all participating jurisdictions, Holliday ISD, and the NRPC, are considered to be exposed to this hazard and could potentially be impacted. The damage caused by a tornado is typically a result of high wind velocity, wind-blown debris, lightning, and large hail.

The average tornado moves from southwest to northeast, but tornadoes have been known to move in any direction. Consequently, vulnerability of humans and property is difficult to evaluate since tornadoes form at different strengths, in random locations, and create relatively narrow paths of destruction. Although tornadoes strike at random, making all buildings vulnerable, three types of structures are more likely to suffer damage:

- Manufactured Homes:
- > Homes on crawlspaces (more susceptible to lift); and
- > Buildings with large spans, such as shopping malls, gymnasiums, and factories.

Tornadoes can cause a significant threat to people as they could be struck by flying debris, falling trees/branches, utility lines, and poles. Blocked roads could prevent first responders to respond to calls. Tornadoes commonly cause power outages which could cause health and safety risks to residents and visitors, as well as to patients in hospitals.

The Archer County planning area features multiple mobile or manufactured home parks throughout the planning area, including all participation jurisdictions except the Town of Lakeside City. These parks are typically more vulnerable to tornado events than typical site built structures. In addition, manufactured homes are located sporadically throughout the planning area including all participating jurisdictions and unincorporated areas of the county which would also be more vulnerable.

The portable buildings used at various locations within Holliday ISD, locations would be more vulnerable to tornado events than typical site built structures and could potentially pose a greater risk for wind-blown debris. In addition, some of the ISD structures feature roof top Air Conditioning Units that would be vulnerable to high winds flying debris. These structures would also be more vulnerable. These units would also pose the additional threat of contributing to flying debris, causing additional damages to campus structures.

The US Census data indicates a total of 406 manufactured homes located in the Archer County planning area (9.8%), including all participating jurisdictions and unincorporated areas of the county (Table 10-6). In addition, 52.7% (approximately 2,189 structures) of the single family residential (SFR) structures in the entire planning area were built before 1980. In addition, the NRPC Facility was built prior to 1980. These structures would typically be built to lower or less stringent construction standards than newer construction and may be more susceptible to damages during significant tornado events.

Table 10-6. Structures at Greater Risk by Jurisdiction

JURISDICTION	MANUFACTURED HOMES	SFR STRUCTURES BUILT BEFORE 1980
Archer County ⁷	406	2,189
City of Holliday ⁸	77	375
Town of Lakeside City	0	154
Town of Megargel	11	120
City of Scotland	21	94
Town of Windthorst	32	99
NRPC	0	1

The following critical facilities would be vulnerable to tornado events in each participating jurisdiction:

Table 10-7. Critical Facilities at Risk by Jurisdiction

JURISDICTION	CRITICAL FACILITIES
Archer County	None (County Government facilities are located within incorporated jurisdictional boundaries)
City of Holliday	1 Government Facility, 1 Police Station, 1 Fire Station, 1 Water Treatment Facility
Holliday ISD	8 School Facilities (including schools, support facilities, transportation facility, administration), 3 Athletic Fields
Town of Lakeside City	2 Water/Wastewater Treatment Facility, 1 Water Tower, 1 Water Ground Storage Facility, 2 Lift Stations, 1 Government Facility, 1 Generator (located at critical lift station)
Town of Megargel	1 Government Facility, 2 Fire Stations, 1 Evacuation Facility, 2 Water/Wastewater Treatment Facilities

⁷ County totals includes all incorporated jurisdictions and unincorporated areas.

⁸ Holliday ISD facilities are included under the City of Holliday.

JURISDICTION	CRITICAL FACILITIES
City of Scotland	1 Fire Station, 1 Water Treatment Facility, 1 Government Facility
Town of Windthorst	1 Fire Station, 2 Government Facilities, 1 School, 1 Water Treatment Facility
NRPC	1 Office Building

The Holliday Independent School District faces additional risk from tornado damages. District building damages or power outages could make the schools unsafe for students to attend. Holliday ISD would also have to consider the safety of the students during transportation to and from the schools, especially if widespread road closures result from the debris produced by tornadoes.

NRPC employees traveling during a tornado event could risk serious injury. A complete building assessment would have to be conducted at the NRPC facility before employees could safely return to work immediately after an event.

The average loss estimate of property and crop is \$749,694 (in 2019 dollars), having an approximate annual loss estimate of \$107,967 (Table 10-8). Based on historic loss and damages, the impact of tornado on the Archer County planning area, including all participating jurisdictions, can be considered "Limited," with less than 10 percent of property expected to be destroyed, injuries that are treatable with first aid, and critical facilities shut down for 24 hours or less.

Annualized losses are not included for Holliday ISD as there have not been events or losses to affect the Independent School District separate and apart from a historical occurrence for the City of Holliday.

Table 10-8. Potential Annualized Losses by Jurisdiction

JURISDICTION	PROPERTY & CROP LOSS	ANNUAL LOSS ESTIMATES
Archer County	\$7,449,694	\$107,967
City of Holliday	\$0	\$0
Town of Lakeside City	N/A	\$0
Town of Megargel	N/A	\$0
City of Scotland	\$0	\$0
Town of Windthorst	\$0	\$0
NRPC	\$0	\$0
Planning Area	\$7,449,694	\$107,967

Assessment of Impacts

Tornadoes have the potential to pose a significant risk to the population and can create dangerous situations. Often times, providing and preserving public health and safety is difficult. Impacts to the planning area can include:

- Individuals exposed to the storm can be struck by flying debris, falling limbs, or downed trees causing serious injury or death.
- > Structures can be damaged or crushed by falling trees, which can result in physical harm to the occupants.
- Manufactured homes may suffer substantial damage as they would be more vulnerable than typical site built structures.
- > Significant debris and downed trees can result in emergency response vehicles being unable to access areas of the community.
- > Downed power lines may result in roadways being unsafe for use, which may prevent first responders from answering calls for assistance or rescue.
- > Tornadoes often result in widespread power outages increasing the risk to more vulnerable portions of the population who rely on power for health and/or life safety.
- Extended power outages can result in an increase in structure fires and/or carbon monoxide poisoning as individuals attempt to cook or heat their home with alternate, unsafe cooking or heating devices, such as grills.
- > Tornadoes can destroy or make residential structures uninhabitable, requiring shelter or relocation of residents in the aftermath of the event.
- First responders must enter the damage area shortly after the tornado passes to begin rescue operations and to organize cleanup and assessments efforts, therefore they are exposed to downed power lines, unstable and unusual debris, hazardous materials, and generally unsafe conditions, elevating the risk of injury to first responders and potentially diminishing emergency response capabilities.
- > Emergency operations and services may be significantly impacted due to damaged facilities, loss of communications, and damaged emergency vehicles and equipment.
- > City or county departments may be damaged or destroyed, delaying response and recovery efforts for the entire community.
- Private sector entities that the City and its residents rely on, such as utility providers, financial institutions, and medical care providers may not be fully operational and may require assistance from neighboring communities until full services can be restored.
- Economic disruption negatively impacts the programs and services provided by the community due to short and long term loss in revenue.
- > Damage to infrastructure may slow economic recovery since repairs may be extensive and lengthy.
- > Some businesses not directly damaged by the tornado may be negatively impacted while roads and utilities are being restored, further slowing economic recovery.
- When the community is affected by significant property damage it is anticipated that funding would be required for infrastructure repair and restoration, temporary services and facilities, overtime pay for responders, and normal day-to-day operating expenses.
- Displaced residents may not be able to immediately return to work, further slowing economic recovery.

- Residential structures destroyed by a tornado may not be rebuilt for years, reducing the tax base for the community.
- Large or intense tornadoes may result in a dramatic population fluctuation, as people are unable to return to their homes or jobs and must seek shelter and/or work outside of the affected area.
- > Businesses that are uninsured or underinsured may have difficulty reopening, which results in a net loss of jobs for the community and a potential increase in the unemployment rate.
- Recreation activities may be unavailable and tourism can be unappealing for years following a large tornado, devastating directly related local businesses.

The economic and financial impacts of a tornado event on the community will depend on the scale of the event, what is damaged, costs of repair or replacement, lost business days in impacted areas, and how quickly repairs to critical components of the economy can be implemented. The level of preparedness and pre-event planning done by government, businesses, and citizens will contribute to the overall economic and financial conditions in the aftermath of a tornado event.

SECTION 11: WILDFIRE

Hazard Description	1
Location	
Extent	8
Historical Occurrences	17
Probability of Future Events	19
Vulnerability and Impact	19
Assessment of Impacts	29

HAZARD DESCRIPTION

A wildfire event can rapidly spread out of control and occurs most often in the summer when the brush is dry and flames can move unchecked through a highly vegetative area. Wildfires can start as a slow burning fire along the forest floor, killing and damaging trees. The fires often spread more rapidly as they reach the tops of trees with wind carrying the flames from tree to tree. Usually, dense smoke is the first indication of a wildfire.

A wildfire event often begins unnoticed and spreads quickly, lighting brush, trees, and homes on fire. For example, a wildfire may be started by a campfire that was not doused properly, a tossed cigarette, burning debris, or arson.

Texas has seen a significant increase in the number of wildfires in the past 30 years, which included wildland, interface, or intermix fires. Wildland fires are fueled almost exclusively by natural vegetation, while interface or intermix fires are urban/wildland fires in which vegetation and the built-environment provide the fuel.

LOCATION

A wildfire event can be a potentially damaging consequence of drought. Wildfires can vary greatly in terms of size, location, intensity, and duration. While wildfires are not confined to any specific geographic location, they are most likely to occur in open grasslands. The threat to people and property from a wildfire event is greater in the fringe areas where developed areas meet open grass lands, such as the WUI. (Figures 11-1 through 11-7). It is estimated that 82.7 percent of the total population in Archer County live within the WUI. However, the entire Archer County planning area is at risk for wildfires. The NRPC facility is located outside of the WUI, approximately 2.5 miles north of the Archer County line.

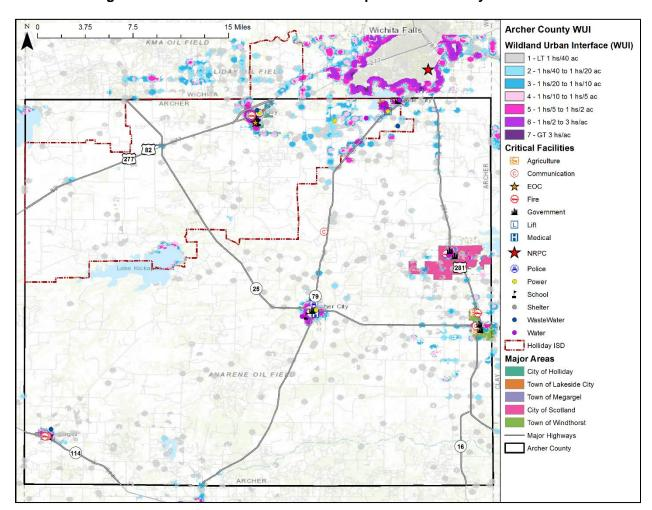


Figure 11-1. Wildland Urban Interface Map – Archer County and NRPC

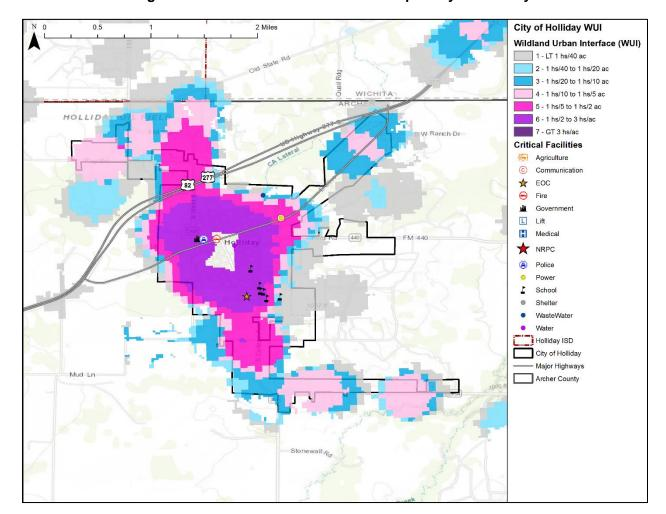


Figure 11-2. Wildland Urban Interface Map - City of Holliday

It is estimated that 93.7 percent of the total population in the City of Holliday live within the WUI. However, the entire City of Holliday is at risk for wildfires.

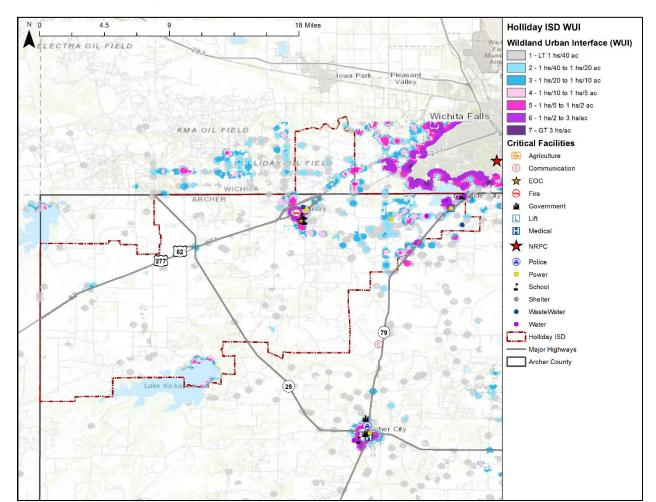


Figure 11-3. Wildland Urban Interface Map - Holliday ISD

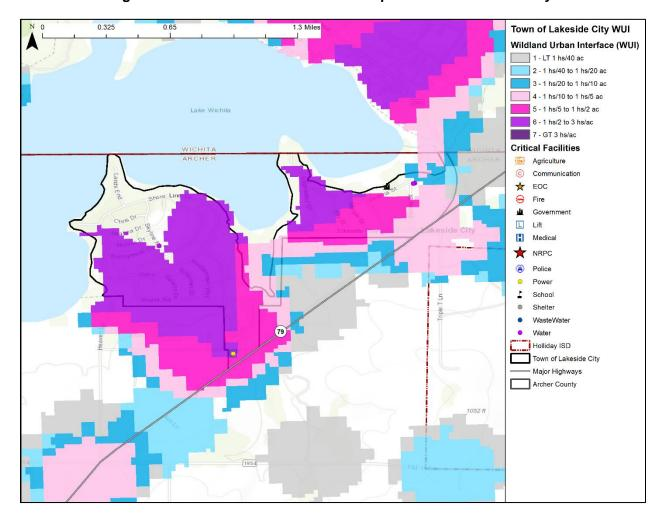


Figure 11-4. Wildland Urban Interface Map - Town of Lakeside City

It is estimated that 78.7 percent of the total population in the Town of Lakeside City live within the WUI. However, the entire Town of Lakeside City is at risk for wildfires.

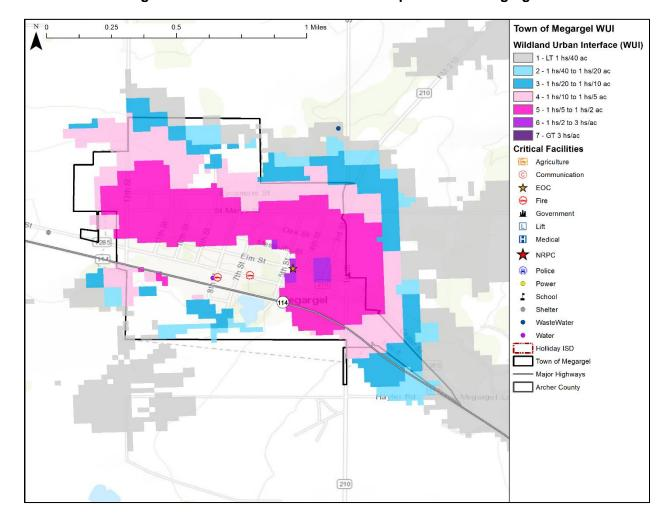


Figure 11-5. Wildland Urban Interface Map - Town of Megargel

It is estimated that 81.5 percent of the total population in the Town of Megargel live within the WUI. However, the entire Town of Megargel is at risk for wildfires.

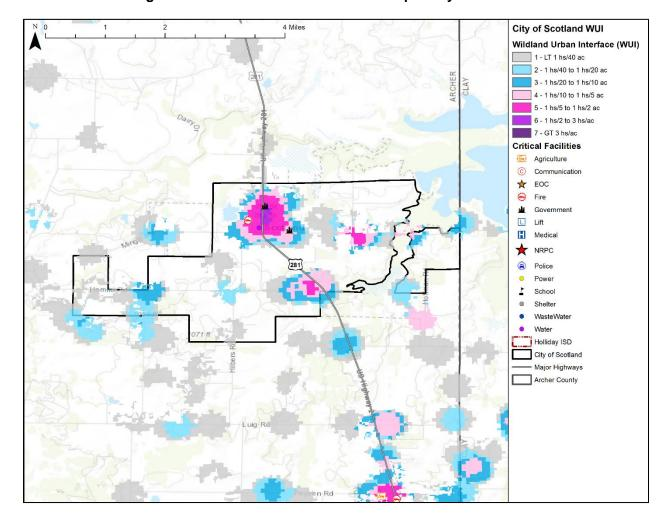


Figure 11-6. Wildland Urban Interface Map - City of Scotland

It is estimated that 98.2 percent of the total population in the City of Scotland live within the WUI. However, the entire City of Scotland is at risk for wildfires.

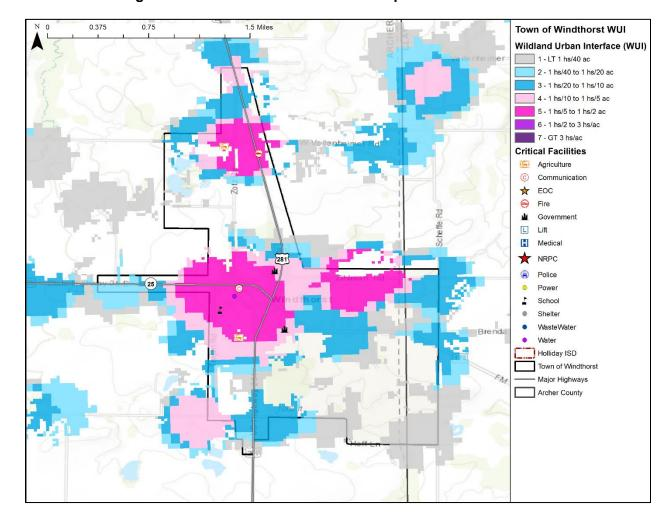


Figure 11-7. Wildland Urban Interface Map - Town of Windthorst

It is estimated that 93.4 percent of the total population in the Town of Windthorst live within the WUI. However, the entire Town of Windthorst is at risk for wildfires.

EXTENT



Risk for a wildfire event is measured in terms of magnitude and intensity using the Keetch Byram Drought Index (KBDI), a mathematical system for relating current and recent weather conditions to potential or expected fire behavior. The KBDI determines forest fire potential based on a daily water balance, derived by balancing a drought factor with precipitation and soil moisture (assumed to have a maximum storage capacity of eight inches), and is expressed in hundredths of an inch of soil moisture depletion.

Keetch-Byram Drought Index (County Average Value) Estimated for 02/18/2019 Amarillo Lubbock Wichita F Texarkana DFW • Tyler o Longview Midland ⊚ El Paso Odessa Waco San Angelo BCS Austin Beaumont Houston San Antonio **KBDI Value** Victoria o 0 - 200 200 - 300 300 - 400 Laredo 400 - 500 500 - 600 100 Miles 600 - 700 700 - 800 SellivenwerE

Figure 11-8. Keetch-Byram Drought Index (KBDI) for the State of Texas, 2019¹

¹ Archer County is located within the black circle.

Fire behavior can be categorized at four distinct levels on the KBDI:

- ▶ 0 -200: Soil and fuel moisture are high. Most fuels will not readily ignite or burn. However, with sufficient sunlight and wind, cured grasses and some light surface fuels will burn in spots and patches.
- 200 -400: Fires more readily burn and will carry across an area with no gaps. Heavier fuels will not readily ignite and burn. Expect smoldering and the resulting smoke to carry into and possibly through the night.
- ➤ 400 -600: Fires intensity begins to significantly increase. Fires will readily burn in all directions exposing mineral soils in some locations. Larger fuels may burn or smolder for several days creating possible smoke and control problems.
- ▶ 600 -800: Fires will burn to mineral soil. Stumps will burn to the end of underground roots and spotting will be a major problem. Fires will burn through the night and heavier fuels will actively burn and contribute to fire intensity.

The KBDI is a good measure of the readiness of fuels for a wildfire event. It should be referenced as the area experiences changes in precipitation and soil moisture, while caution should be exercised in dryer, hotter conditions.

The range of intensity for the Archer County planning area in a wildfire event is within 143 to 603. The average extent to be mitigated for the Archer County planning area, including all participating jurisdictions, is a KBDI of 385. At this level fires more readily burn and will carry across an area with no gaps.

The Texas Forest Service's Fire Intensity Scale identifies areas where significant fuel hazards and associated dangerous fire behavior potential exist based on weighted average of four percentile weather categories. Archer County is between a potential limited to low wildfire intensities. Figures 11-9 through 11-15 identify the wildfire intensity for the Archer County planning area.

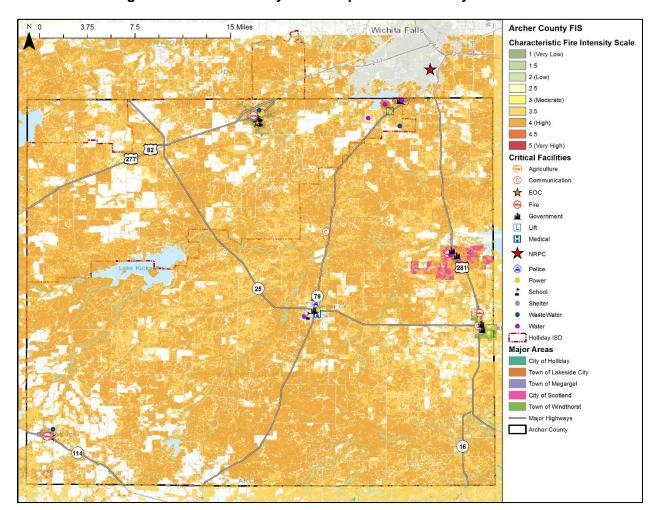


Figure 11-9. Fire Intensity Scale Map – Archer County and NRPC

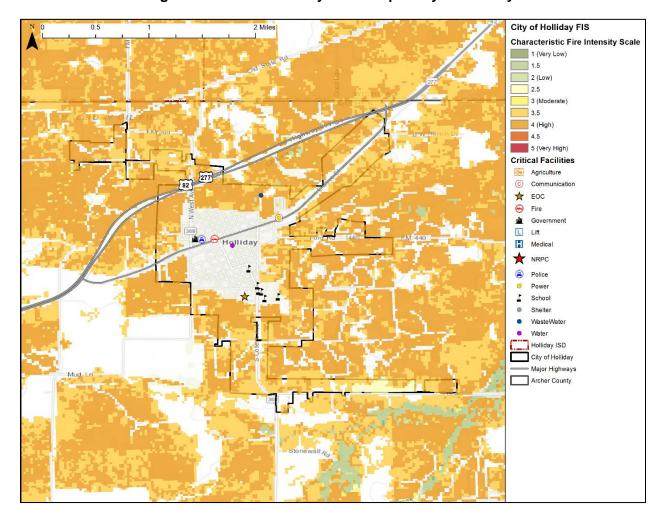


Figure 11-10. Fire Intensity Scale Map - City of Holliday

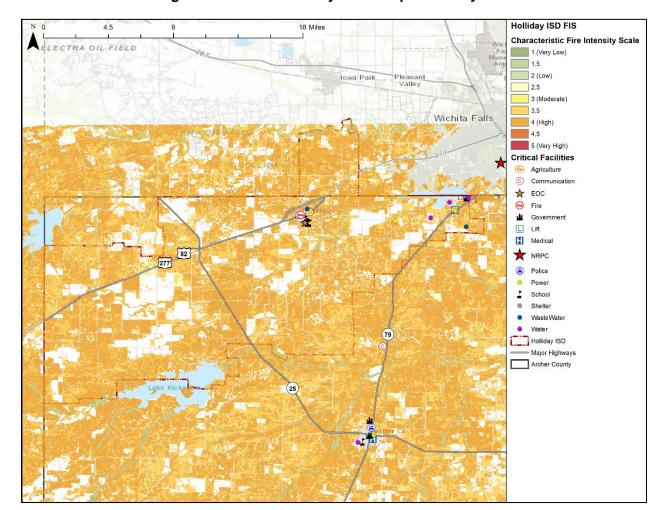


Figure 11-11. Fire Intensity Scale Map - Holliday ISD

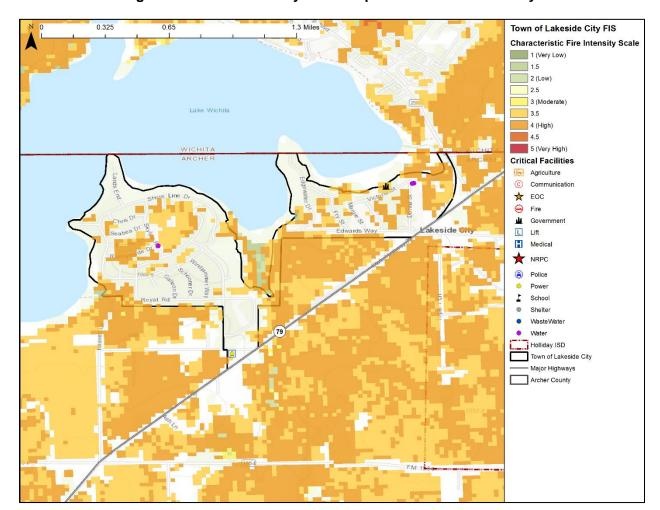


Figure 11-12. Fire Intensity Scale Map - Town of Lakeside City

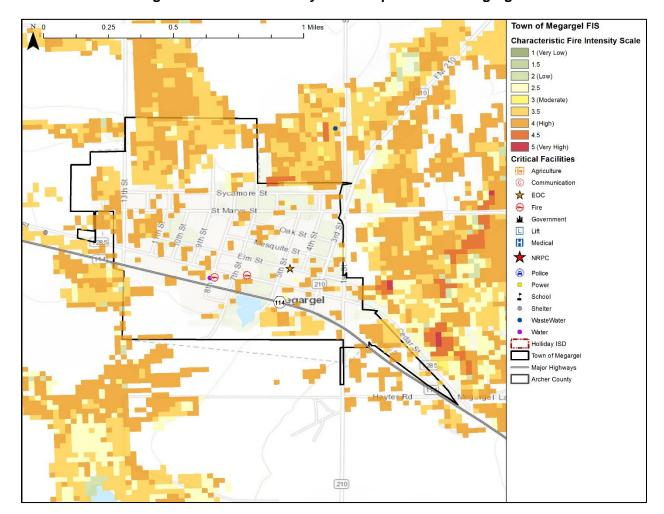


Figure 11-13. Fire Intensity Scale Map – Town of Megargel

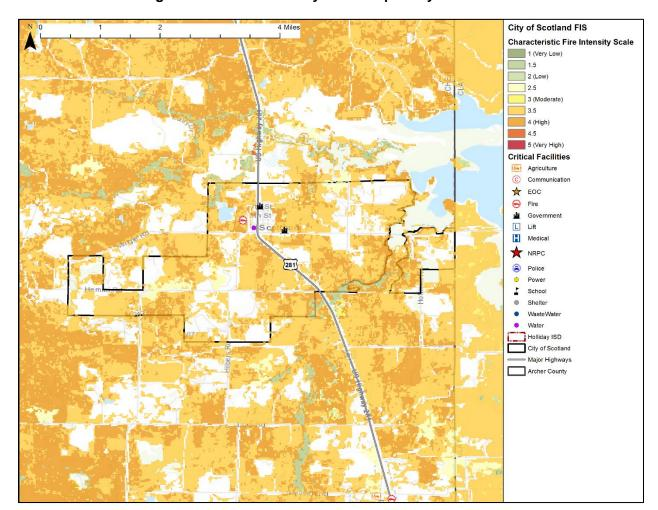


Figure 11-14. Fire Intensity Scale Map - City of Scotland

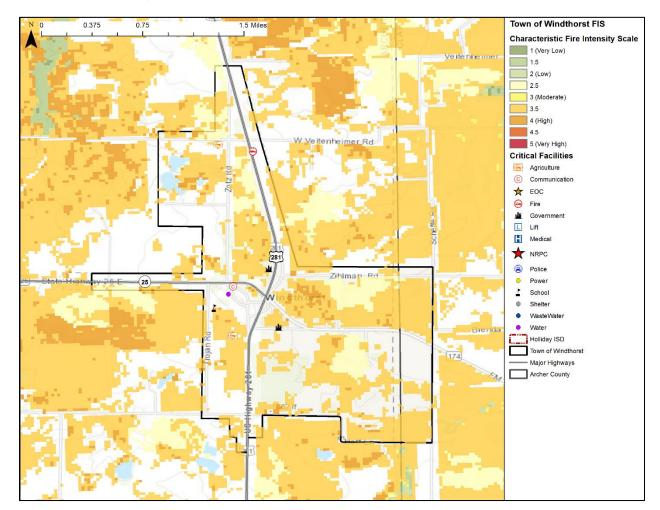


Figure 11-15. Fire Intensity Scale Map - Town of Windthorst

HISTORICAL OCCURRENCES

The Texas Forest Service reported 874 wildfire events between 2005 and 2015. The National Center for Environmental Information (NCEI) did not have any reported events from 1996 through 2018. Due to a lack of recorded data for wildfire events prior to 2005 and after 2015², frequency calculations are based on an eleven-year period using only data from recorded years. The map below shows approximate locations of wildfires, which can be grass or brushfires of any size (Figure 11-16). Table 11-1 identifies the number of wildfires by jurisdiction and total acreage burned.

Historical wildfire data for the Holliday ISD are provided within a City-wide basis per the NCEI database. NRPC wildfire data is provided within a one mile radius of the facility location.

² The Texas Forest Service data is currently only available through 2015.

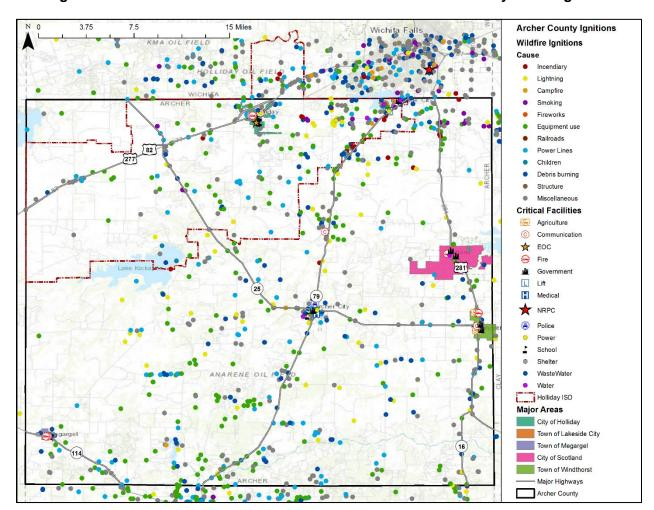


Figure 11-16. Location and Historic Wildfire Events for Archer County Planning Area

Table 11-1. Historical Wildfire Events Summary

JURISDICTION	NUMBER OF EVENTS	ACRES BURNED
Archer County	779	15,229
Holliday	33	3,093
Lakeside City	23	564
Megargel	3	4
Scotland	5	101
Windthorst	14	40
NRPC	17	153

Table 11-2. Acreage of Suppressed Wildfire by Year

JURISDICTION	2005	2006	2007	2008	2009	2010	2011	2012	2013	2014	2015
Archer County	5,120	148	0	100	0	0	8,478	595	152	574	62
Holliday	0	220	0	0	0	0	2,589	228	56	0	0
Lakeside City	0	1	0	3	0	0	558	2	0	0	0
Megargel	0	1	0	0	0	0	1	0	0	0	2
Scotland	0	0	0	75	0	6	10	10	0	0	0
Windthorst	0	7	3	2	5	0	23	0	0	0	0
NRPC	0	0	0	0	0	0	1	151	1	0	0

PROBABILITY OF FUTURE EVENTS

Wildfires can occur at any time of the year. As the jurisdictions within the county move into wildland, the potential area of occurrence of wildfire increases. With 874 events in an 11 year period, an event within Archer County, including all participating jurisdictions, is highly likely, meaning an event is probable within the next year.

VULNERABILITY AND IMPACT

Periods of drought, dry conditions, high temperatures, and low humidity are factors that contribute to the occurrence of a wildfire event. Areas along railroads and people whose homes are in woodland settings have an increased risk of being affected by wildfire.

The heavily populated, urban areas of Archer County are not likely to experience large, sweeping fires. Areas in the unincorporated areas of Archer County are vulnerable, including rural areas along Interstate 281 north of Scotland, Highway 79 between Lakeside City and Archer City. Unoccupied buildings and open spaces that have not been maintained have the greatest vulnerability to wildfire. The overall level of concern for wildfires is located mostly along the perimeter of the study area where wildland and urban areas interface. Figures 11-1 through 11-7 illustrate the areas that are the most vulnerable to wildfire throughout the planning area.

The following critical facilities are located in the WUI and are more susceptible to wildfire in each participating jurisdiction:

Table 11-3. Critical Facilities Located in WUI by Jurisdiction

JURISDICTION	CRITICAL FACILITIES
Alcher County	2 Water Treatment Facilities, 1 Government Facility, 2 Power Facilities, 1 School, 1 Sheriff Office

JURISDICTION	CRITICAL FACILITIES
Holliday	1 Government Facility, 1 Police Station, 1 Water Treatment Facility, 1 Communication Facility, 1 Power Facility
Holliday ISD	6 School Facilities (including schools, support facilities, transportation facility, administration)
Lakeside City	1 Lift Station, 1 Generator (located at critical lift station)
Megargel	1 Government Facility, 1 Water/Wastewater Treatment Facility
Scotland	1 Fire Station, 1 Water Treatment Facility, 1 Government Facility
Windthorst	1 Fire Station, 2 Government Facilities, 1 School, 1 Water Treatment Facility,1 Agriculture Facility, 1 Communication Facility
NRPC	None

Within Archer County, a total of 885 fire events were reported from 2005 to 2015. All of these events were suspected wildfires. Historic loss and annualized estimates due to wildfires are presented in Table 11-4 below. The frequency is approximately 79 events every year.

Annualized losses are not included for Holliday ISD as there have not been events or losses to affect the Independent School District separate and apart from a historical occurrence for the City of Holliday. The NRPC has not been impacted by any historical wildfire events, resulting in zero annualized losses for the NRPC facility.

Table 11-4. Potential Annualized Losses by Jurisdiction³

JURISDICTION	ACRES BURNED	ANNUAL ACRE LOSSES
Archer County	15,229	1,384
Holliday	3,093	281
Lakeside City	564	51
Megargel	4	0
Scotland	101	9
Windthorst	40	4
NRPC	0	0
Planning Area	19,031	1,730

Figures 11-17 through 11-23 show Archer County and the threat of wildfire to the County and all participating jurisdictions.

_

³ Events divided by 11 years of data.

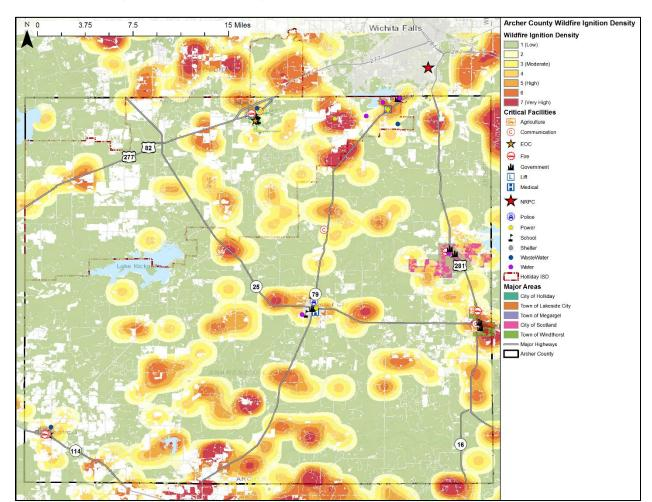


Figure 11-17. Wildfire Ignition Density – Archer County and NRPC

Figure 11-18. Wildfire Ignition Density – City of Holliday

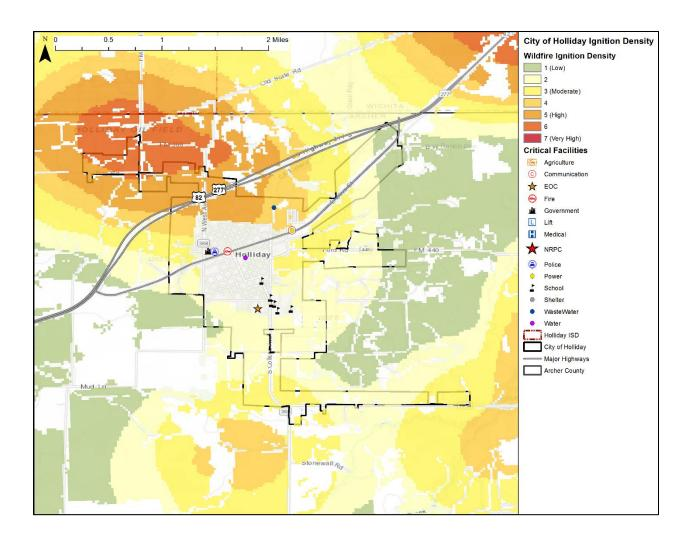


Figure 11-19. Wildfire Ignition Density – Holliday ISD

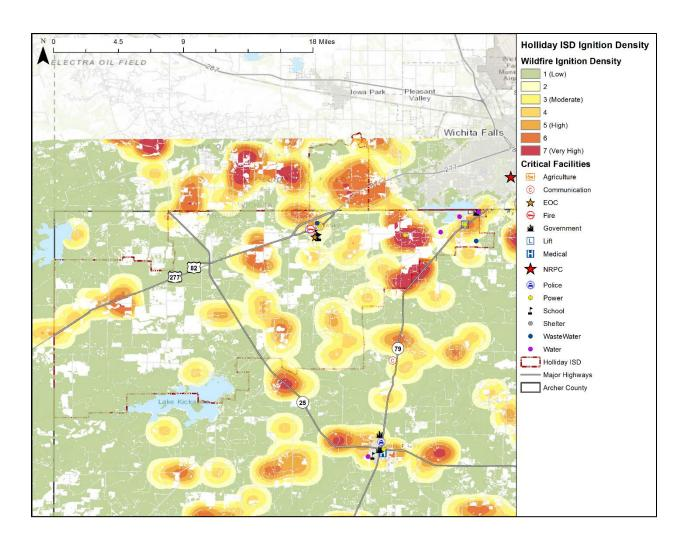


Figure 11-20. Wildfire Ignition Density – Town of Lakeside City

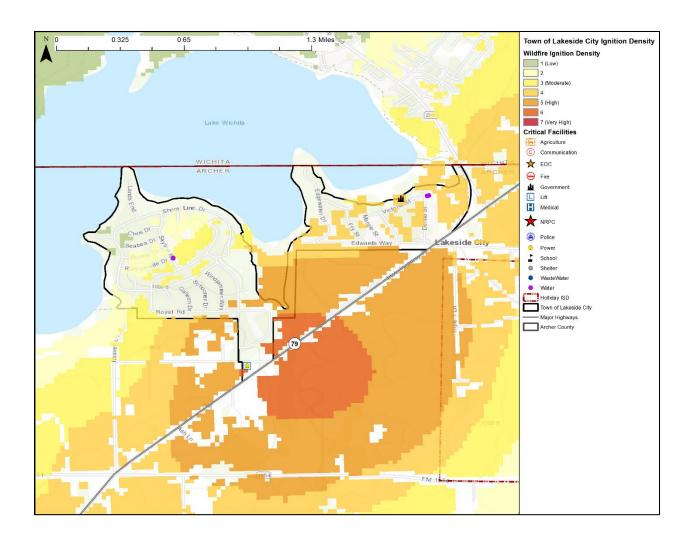


Figure 11-21. Wildfire Ignition Density – Town of Megargel

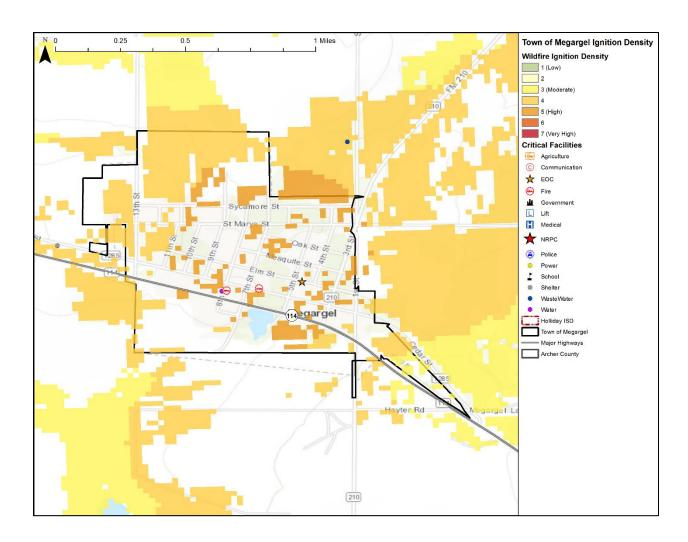


Figure 11-22. Wildfire Ignition Density - City of Scotland

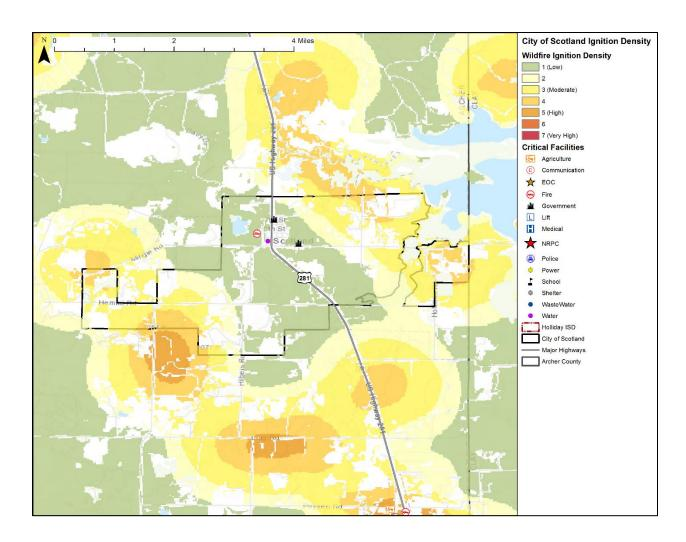
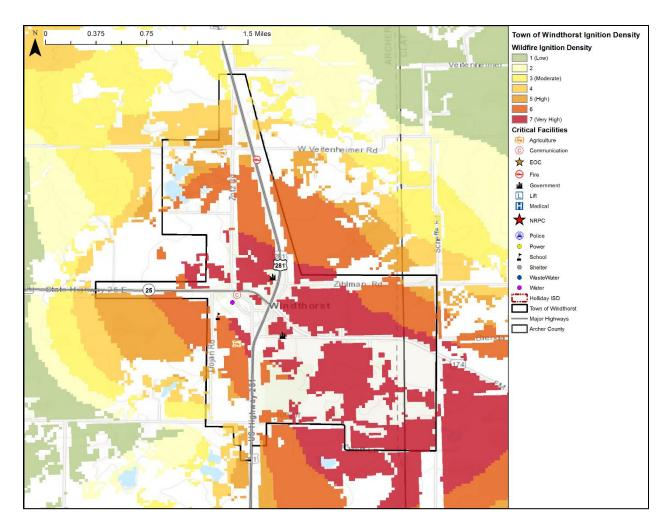


Figure 11-23. Wildfire Ignition Density – Town of Windthorst



Diminished air quality is an environmental impact that can result from a wildfire event and pose a potential health risk. The smoke plumes from wildfires can contain potentially inhalable carcinogenic matter. Fine particles of invisible soot and ash that are too small for the respiratory system to filter can cause immediate and possibly long term health effects. The elderly or those individuals with compromised respiratory systems may be more vulnerable to the effects of diminished air quality after a wildfire event.

Climatic conditions such as severe freezes and drought can significantly increase the intensity of wildfires since these conditions kill vegetation, creating a prime fuel source for wildfires. The intensity and rate at which wildfires spread are directly related to wind speed, temperature, and relative humidity.

The severity of impact from major wildfire events can be substantial. Such events can cause multiple deaths, shut down facilities for 30 days or more, and cause more than 50 percent of affected properties to be destroyed or suffer major damage. Severity of impact is gauged by acreage burned, homes and structures lost, and the number of resulting injuries and fatalities.

For the Archer County planning area, the impact from a wildfire event can be considered "Limited," meaning injuries and/or illnesses are treatable with first aid, shutdown of facilities and services for 24

hours or less, and less than 10 percent of property is destroyed or with major damage. Severity of impact is gauged by acreage burned, homes and structures lost, injuries and fatalities. Based on this, impact for each participating jurisdiction is listed below in Table 11-5.

Table 11-5. Impact by Jurisdiction

JURISDICTION	IMPACT	DESCRIPTION
Archer County	Minor	Archer County has an estimated 8,895 people or 82.7 percent of the total population that live within the Wildland Urban Interface (WUI). Archer County, including citizens in unincorporated areas, could be injured or suffer illnesses, but not permanent disability. Critical facilities could be shut down for a week, and 10 percent of total property could be damaged.
City of Holliday	Minor	The largest population in the City of Holliday live in an area that is semi-dense (1-3 houses per 1 acre) in the WUI, and the City has a low to moderate wildfire threat. Citizens could be injured or suffer illnesses, but not permanent disability. Critical facilities could be shut down for a week, and 10 percent of total property could be damaged.
Holliday ISD	Minor	The Holliday ISD facilities are all located in close proximity. All of the ISD facilities are located at the fringe or within the WUI and have a low threat to wildfire based on their location. Therefore, students and staff could be injured or suffer illnesses, but not permanent disability. Critical facilities could be shut down for a week, and 10 percent of total property could be damaged.
Town of Lakeside City	Limited	The largest population in the City of Lakeside City live in an area that is semi-dense (1-3 houses per 1 acre) in the WUI, and the City has a low to moderate wildfire threat. Citizens may suffer minor injuries treatable with first aid. Critical facilities could be shut down for 24 hours of less, and less than 10 percent of total property could be damaged.
Town of Megargel	Minor	The largest population in the Town of Megargel live in an area that is semi-rural (1 house per 2-5 acre) in the WUI, and the City has a low to moderate wildfire threat. Citizens could be injured or suffer illnesses, but not permanent disability. Critical facilities could be shut down for a week, and 10 percent of total property could be damaged.

JURISDICTION	IMPACT	DESCRIPTION
City of Scotland	Minor	The largest population in the City of Scotland live in an area that is mostly rural (1 house per 5-10) in the WUI, and the City has a low to moderate wildfire threat. Citizens could be injured or suffer illnesses, but not permanent disability. Critical facilities could be shut down for a week, and 10 percent of total property could be damaged.
Town of Windthorst	Minor	The largest population in the Town of Windthorst live in an area that is semi-rural (1 house per 2-5 acre) in the WUI, and the City has a low to moderate wildfire threat. Citizens could be injured or suffer illnesses, but not permanent disability. Critical facilities could be shut down for a week, and 10 percent of total property could be damaged.
NRPC	Minor	The NRPC facility is located in close proximity to the WUI and has a low threat to wildfire based on its location. Therefore, staff could be injured or suffer illnesses, but not permanent disability. The facility could be shut down for a week, and 10 percent of total property could be damaged.

Assessment of Impacts

A Wildfire event poses a potentially significant risk to public health and safety, particularly if the wildfire is initially unnoticed and spreads quickly. The impacts associated with a wildfire are not limited to the direct damages. Potential impacts for the planning area include:

- Persons in the area at the time of the fire are at risk for injury or death from burns and/or smoke inhalation.
- First responders are at greater risk of physical injury since they are in close proximity to the hazard while extinguishing flames, protecting property or evacuating residents in the area.
- First responders can experience heart disease, respiratory problems, and other long term related illnesses from prolonged exposure to smoke, chemicals, and heat.
- > Emergency services may be disrupted during a wildfire if facilities are impacted, roadways are inaccessible, or personnel are unable to report for duty.
- > Critical city and/or county departments may not be able to function and provide necessary services depending on the location of the fire and the structures or personnel impacted.
- Non-critical businesses may be directly damaged, suffer loss of utility services, or be otherwise inaccessible, delaying normal operations and slowing the recovery process.
- > Displaced residents may not be able to immediately return to work, further slowing economic recovery.
- > Roadways in or near the WUI could be damaged or closed due to smoke and limited visibility.
- > Older homes are generally exempt from modern building code requirements, which may require fire suppression equipment in the structure.
- > Some high density neighborhoods feature small lots with structures close together, increasing the potential for fire to spread rapidly.
- Air pollution from smoke may exacerbate respiratory problems of vulnerable residents.

- Charred ground after a wildfire cannot easily absorb rainwater, increasing the risk of flooding and potential mudflows.
- Wildfires can cause erosion, degrading stream water quality.
- Wildlife may be displaced or destroyed.
- Historical or cultural resources may be damaged or destroyed.
- > Tourism can be significantly disrupted, further delaying economic recovery for the area.
- Vegetated dunes can be stripped, significantly damaging the function of the dunes to protect inland areas from the destructive forces of wind and waves.
- Economic disruption negatively impacts the programs and services provided by the community due to short and long term loss in revenue.
- Fire suppression costs can be substantial, exhausting the financial resources of the community.
- Residential structures lost in a wildfire may not be rebuilt for years, reducing the tax base for the community.
- At locations like the Brazos River and area lakes such as Lake Kickapoo and Lake Olney, recreation and tourism can be unappealing for years following a large wildfire, devastating directly related businesses.
- Direct impacts to municipal water supply may occur through contamination of ash and debris during the fire, destruction of aboveground delivery lines, and soil erosion or debris deposits into waterways after the fire.

The economic and financial impacts of a wildfire event on local government will depend on the scale of the event, what is damaged, costs of repair or replacement, lost business days in impacted areas, and how quickly repairs to critical components of the economy can be implemented. The level of preparedness and pre-event planning done by government, businesses, and citizens will contribute to the overall economic and financial conditions in the aftermath of a wildfire event.

SECTION 12: DAM FAILURE

Hazard Description	1
Location	2
Extent	4
Historical Occurrences	6
Probability of Future Events	6
Vulnerability and Impact	6
Assessment of Impacts	7

HAZARD DESCRIPTION

Dams are water storage, control, or diversion structures that impound water upstream in reservoirs. Dam failure can take several forms, including a collapse of or breach in the structure. While most dams have storage volumes small enough that failures have few or no repercussions, dams storing large amounts can cause significant flooding downstream. Dam failures can result from any one or a combination of the following causes:

- Prolonged periods of rainfall and flooding, which cause most failures;
- > Inadequate spillway capacity, resulting in excess overtopping of the embankment;
- Internal erosion caused by embankment or foundation leakage or piping;
- Improper maintenance, including failure to remove trees, repair internal seepage problems, or maintain gates, valves, and other operational components;
- Improper design or use of improper construction materials;
- Failure of upstream dams in the same drainage basin;
- Landslides into reservoirs, which cause surges that result in overtopping;
- > High winds, which can cause significant wave action and result in substantial erosion;
- Destructive acts of terrorism; and,
- Earthquakes, which typically cause longitudinal cracks at the tops of the embankments, leading to structural failure.

Benefits provided by dams include water supplies for drinking; irrigation and industrial uses; flood control; hydroelectric power; recreation; and navigation. At the same time, dams also represent a risk to public safety. Dams require ongoing maintenance, monitoring, safety inspections, and sometimes even rehabilitation to continue safe service.

In the event of a dam failure, the energy of the water stored behind the dam is capable of causing rapid and unexpected flooding downstream, resulting in loss of life and substantial property damage. A devastating effect on water supply and power generation could be expected as well. The terrorist attacks of September 11, 2001 generated increased focus on protecting the country's infrastructure, including ensuring the safety of dams.

One major issue with the safety of dams is their age. The average age of America's 84,000 dams is 52 years. According to statistics released in 2009 by the Association of State Dam Safety Officials¹, more than 2,000 dams near population centers are in need of repair. In addition to the continual aging of dams, there have not been significant increases in the number of safety inspectors resulting in haphazard maintenance and inspection.

The Association of State Dam Safety Officials estimate that \$16 billion will be needed to repair all high-hazard dams, but the total for all state dam-safety budgets is less than \$60 million². The current maintenance budget does not match the scale of America's long-term modifications of its watersheds. Worse still, more people are moving into risky areas. As the American population grows, dams that once could have failed without major repercussions are now upstream of cities and development.



LOCATION

The State of Texas has 7,413 dams, all regulated by the Texas Commission on Environmental Quality (TCEQ). The National Dam Safety Review Board (in coordination with FEMA) and the National Inventory of Dams (NID) lists a total of twenty eight dams in or near the Archer County planning area, including all participating jurisdictions (complete list located in Appendix D). Each of these dams were analyzed individually by location, volume, elevation, and condition (where available) when determining the risk, if any, for each dam. Each dam site was further analyzed for potential risks utilizing FEMA's National Flood Hazard Layer to map locations and fully understand development near the dam and topographical variations that may increase risk. Most of the dams listed were embankments for

¹ Association of State Dam Safety Officials, Journal of Dam Safety

² Source: www.damsafety.org

typically dry detention drainage areas or shored up stream embankments. These types of structures are utilized for flood control and do not pose a dam failure risk. Other dams in the planning area feature such limited storage capacity that they pose no risk to structures, infrastructure, or citizens. Dams that were deemed to pose no past, current, or future risk to the planning area are not profiled in the plan as no loss of life or impact to critical facilities or infrastructure is expected in the event of a breach. Based on this detailed analysis, the planning team was able to determine that only three of the twentyeight dams pose a risk to the planning area. The only jurisdiction profiling dam failure is Archer County. These dams, listed in Table 12-1, are profiled in detail in the Extent section of this hazard profile. Figure 12-1 illustrates the general location for the critical dams in the planning area. While inundation maps are not available for the profiled dams, an estimated inundation radius has been included on the location map for each profiled dam (indicated by the red circle). For dams with a maximum storage capacity of 100,000 acre-feet or more, all structures within five miles are considered to be at risk to potential dam failure hazards. For dams with a maximum storage capacity between 10,000 and 100,000 acre-feet, all structures within three miles are considered to be at risk to potential dam failure hazards. For dams with a maximum storage capacity of less than 10,000 acre-feet, all structures within one mile are considered to be at risk to potential dam failure hazards.

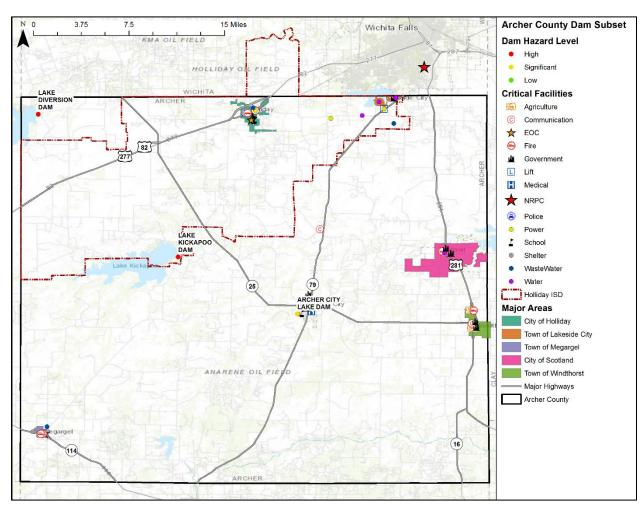


Figure 12-1. Archer County Critical Dam Locations

Table 12-1. Archer County Dam Survey

JURISDICTION	DAM NAME	HEIGHT (Ft.)	STORAGE (Acre Ft.)	CONDITION	PROFILED
Archer County	Archer City Lake Dam	24	614	Not Rated	Yes
Archer County	Lake Diversion Dam	58.9	144,162	Not Rated	Yes
Archer County	Lake Kickapoo Dam	62	202,000	Not Rated	Yes

EXTENT

The extent or magnitude of a dam failure event is described in terms of the classification of damages that could result from a dam's failure, not the probability of failure. For dams with a maximum storage capacity of 100,000 acre-feet or more, all census blocks within five miles are considered to be at risk to potential dam failure hazards. For dams with a maximum storage capacity between 10,000 and 100,000 acre-feet, all census blocks within three miles are considered to be at risk to potential dam failure hazards. For dams with a maximum storage capacity of less than 10,000 acre-feet, all census blocks within one mile are considered to be at risk to potential dam failure hazards.

Archer City Lake Dam:

Archer City Lake Dam is located in unincorporated Archer County on a tributary to the South Fork Little Wichita River. The dam was constructed in 1911 and is used primarily for recreational purposes. It is owned by the City of Archer City. The area located near the dam is semi-densely populated within a one-mile radius. A breach should follow the path of the tributary but it is anticipated that the water released by the breach could temporarily exceed the capacity and overflow the banks of the river for approximately one mile. Several hundred structures are located within one mile of the dam including an elementary school and high school and could be impacted by a breach. A dam failure could cause limited infrastructure damages, power outages, and utility systems disruptions. In the event of a breach, it is estimated the average breach width would be 104.7 feet with a maximum breach flow of 23,032 cubic feet per second according to the National Weather Service (NWS) Dam Break Equation. A dam breach could result in an estimated depth up to 10 feet with the highest depth in the immediate area of the dam breach.

Lake Diversion Dam:

Lake Diversion Dam is located in unincorporated Archer County on the Wichita River. The dam was constructed in 1924. The dam is owned by the City of Wichita Falls and is used primarily for recreational purposes. The area located near the dam is rural with limited development within a five-mile radius. A breach should follow the path of the Wichita River but it is anticipated that the water released by the breach could temporarily exceed the capacity and overflow the banks of the river for approximately five miles. Approximately 50 residential structures could be impacted by a breach. The greatest impact in the event of a breach would be to agricultural land within a five-mile radius. A dam failure could cause limited infrastructure damages, power outages, and utility systems disruptions. In the event of a breach, it is estimated the average breach width would be 512.8 feet with a maximum breach flow of 409,361 cubic feet per second according to the National Weather Service (NWS) Dam

Break Equation. A dam breach could result in an estimated depth up to 25 feet with the highest depth in the immediate area of the dam breach.

Lake Kickapoo Dam:

Lake Kickapoo Dam is located in unincorporated Archer County on the North Fork Little Wichita River. Construction was completed in 1945. It is owned by the City of Wichita Falls. The area located near the dam is rural with limited development within a five-mile radius. A breach should follow the path of the North Fork Little Wichita River but it is anticipated that the water released by the breach could temporarily exceed the capacity and overflow the banks of the river for approximately five miles. Approximately 12 residential structures, and several country roads could be impacted by a breach. A dam failure could cause moderate infrastructure damages, power outages, and utility systems disruptions. In the event of a breach, it is estimated the average breach width would be 565.1 feet with a maximum breach flow of 578,216 cubic feet per second according to the National Weather Service (NWS) Dam Break Equation. A dam breach could result in an estimated depth up to 25 feet with the highest depth in the immediate area of the dam breach.

Table 12-2 represents the extent or magnitude of a dam failure event that could be expected for the Archer County planning area for each profiled dam.

Table 12-2. Extent by Jurisdiction

JURISDICTION	PROFILED DAM	EXTENT (FLOW DEPTH)	LEVEL OF INTENSITY TO MITIGATE
Archer County	Archer City Lake Dam	0-10 Feet	Dam failure presents a low threat for the County and City. Loss of life is not expected. While multiple structures could be impacted, the greatest threat in the event of a breach would be localized flooding. Critical facilities would not be impacted. Some infrastructure and utilities could be minimally impacted. Economic loss would be minimal.
Archer County	Lake Diversion Dam	0-25 Feet	Dam failure presents a low to moderate threat for the County. Loss of life is not expected. While a number of residential structures could be impacted, the greatest threat in the event of a breach would be localized flooding. Critical facilities would not be impacted. Some infrastructure and utilities could be significantly impacted. Economic loss would be moderate due to agriculture losses.
Archer County	Lake Kickapoo Dam	0-25 Feet	Dam failure presents a low to moderate threat for the County. Loss of life is not expected. While a number of residential structures could be impacted, the greatest threat in the event of a breach would be

JURISDICTION	PROFILED DAM	EXTENT (FLOW DEPTH)	LEVEL OF INTENSITY TO MITIGATE
			localized flooding. Critical facilities would not be impacted. Some infrastructure and utilities could be significantly impacted. Economic loss would be moderate due to agriculture losses.

HISTORICAL OCCURRENCES

There are approximately 84,000 dams in the United States today.³ Catastrophic dam failures have occurred frequently throughout the past century. Between 1918 and 1958, 33 major U.S. dam failures caused 1,680 deaths. From 1959 to 1965, nine major dams failed worldwide. Some of the largest disasters in the U.S. have resulted from dam failures. More than 90 dam incidents, including 23 dam failures, were reported in the past ten years to the National Performance of Dams Program, which collects and archives information on dam performance from state and federal regulatory agencies and dam owners.

The State of Texas has not experienced loss of life or extensive economic damage due to a dam failure since the first half of the twentieth century. However, there may be many incidents that are not reported and, therefore, the actual number of incidents is likely to be greater.

There has not been a recorded dam failure event for any of the participating jurisdictions in the Archer County Planning Area.

PROBABILITY OF FUTURE EVENTS

No historical events of dam failure have been recorded in the Archer County Planning Area, though the risk of dam failure is monitored closely. Due to the lack of historical occurrences, the probability of a future event is unlikely for those jurisdictions profiling dam failure as a hazard, meaning an event is possible in the next ten years.

VULNERABILITY AND IMPACT

There are twenty-eight dams in or near the Archer County planning area. All dams were evaluated indepth to determine the risk, if any, associated with each dam. This analysis indicated one dam in the planning area that presents a risk to structures or infrastructure in the planning area.

Flooding is the most prominent effect of dam failure. If the dam failure is extensive, a large amount of water would enter the downstream waterways forcing them out of their banks. There may be significant environmental effects, resulting in flooding that could disperse debris and hazardous materials downstream that can damage local ecosystems. If the event is severe, debris carried downstream can block traffic flow, cause power outages, and disrupt local utilities, such as water and wastewater, which

³ Federal Emergency Management Agency, Dam Safety Program, available at: http://www.fema.gov/hazards/damsafety/

could result in school closures. For specific vulnerability, please refer to the narrative for each dam under the Extent section of this profile.

Annualized loss-estimates for dam failure are not available; neither is there a breakdown of potential dollar losses for critical facilities, infrastructure and lifelines, or hazardous-materials facilities. If a major dam should fail, however, the severity of impact could be substantial.

The severity of impact from a dam breach would be "Minor," meaning it could result in injuries with facilities being shut down for more than one week and more than 10% of the property in the estimated breach inundation area destroyed or with major damage. For these reasons, creating mitigation actions to remove or protect people and structures from the path of destruction is necessary in order to minimize impact from dam failure.

Assessment of Impacts

Any individual dam has a very specific area that will be impacted by a catastrophic failure. Dams identified as high or significant hazard can directly threaten the lives of individuals living or working in the inundation zone below the dam. The impact from any catastrophic failure would be similar to that of a flash flood. Potential impacts for the planning area include:

- Lives could be lost.
- There could be injuries from impacts with debris carried by the flood.
- Swift-water rescue of individuals trapped by the water puts the immediate responders at risk for their own lives.
- Individuals involved in the cleanup may be at risk from the debris left behind.
- > Continuity of operations for any jurisdiction outside the direct impact area could be very limited.
- Roads and bridges could be destroyed.
- > Homes and businesses could be damaged or destroyed.
- > Emergency services may be temporarily unavailable.
- Disruption of operations and the delivery of services in the impacted area.
- A large dam with a high head of water could effectively scour the terrain below it for miles, taking out all buildings and other infrastructure.
- > Scouring force could erode soil and any buried pipelines.
- > Scouring action of a large dam will destroy all vegetation in its path.
- > Wildlife and wildlife habitat caught in the flow will likely be destroyed.
- Fish habitat will likely be destroyed.
- > Topsoil will erode, slowing the return of natural vegetation.
- The destructive high velocity water flow may include substantial debris and hazardous materials, significantly increasing the risks to life and property in its path.
- > Debris and hazardous material deposited downstream may cause further pollution of areas far greater than the inundation zone.
- Destroyed businesses and homes may not be rebuilt, reducing the tax base and impacting long term economic recovery.
- Historical or cultural resources may be damaged or destroyed.
- Recreational activities and tourism may be temporarily unavailable or unappealing, slowing economic recovery.

The economic and financial impacts of dam failure on the area will depend entirely on the location of the dam, scale of the event, what is damaged, and how quickly repairs to critical components of the economy can be implemented. The level of preparedness and pre-event planning done by the community, local businesses, and citizens will also contribute to the overall economic and financial conditions in the aftermath of any dam failure event.

SECTION 13: FLOOD

Hazard Description	1
Location	1
Extent	g
Historical Occurrences	11
Significant Events	12
Probability of Future Events	13
Vulnerability and Impact	13
Assessment of Impacts	15
National Flood Insurance Program (NFIP) Participation	16
NFIP Compliance and Maintenance	18
Repetitive Loss	18

HAZARD DESCRIPTION

Floods generally result from excessive precipitation. The severity of a flood event is determined by a combination of several major factors, including: stream and river basin topography and physiography; precipitation and weather patterns; recent soil moisture conditions; and the degree of vegetative clearing and impervious surface. Typically, floods are long-term events that may last for several days.

The primary types of general flooding are inland and coastal flooding. Inland or riverine flooding is a result of excessive precipitation levels and water runoff volumes within the watershed of a stream or river. Inland or riverine flooding is overbank flooding of rivers and streams, typically resulting from large-scale weather systems that generate prolonged rainfall over a wide geographic area, thus it is a naturally occurring and inevitable event. Some river floods occur seasonally when winter or spring rainfalls fill river basins with too much water, too quickly. Torrential rains from decaying hurricanes or tropical systems can also produce river flooding.

LOCATION

The Digital Flood Insurance Rate Map (DFIRM) data provided by FEMA for Archer County shows the following flood hazard areas:

Zone A: Areas subject to inundation by the 1-percent-annual-chance flood event generally determined using approximate methodologies. Because detailed hydraulic analyses have not been performed, no Base Flood Elevations (BFEs) or flood depths are shown. Mandatory flood insurance requirements and floodplain management standards apply.

- Zone AE: Areas subject to inundation by 1-percent-annual-chance shallow flooding. It is the base floodplain where base flood elevations are provided. AE zones are now used on new format FIRMs instead of A1-30 zones.
- Zone X: Moderate risk areas within the 0.2-percent-annual-chance floodplain, areas of 1-percent-annual-chance flooding where average depths are less than 1 foot, areas of 1-percent-annual-chance flooding where the contributing drainage area is less than 1 square mile, and areas protected from the 1-percent-annual-chance flood by a levee. No BFEs or base flood depths are shown within these zones.

Locations of flood zones in Archer County and the NRPC based on the digital Flood Insurance Rate Map (DFIRM) from FEMA are illustrated in Figures 13-1 to 13-7. It should be noted that the City of Holliday, including the Holliday ISD, and the Town of Megargel currently have no FEMA designated Special Flood Hazard Areas. In addition, the Town of Windthorst is not currently mapped. However, the entire planning area features preliminary DFIRM maps that show SFHSs for all jurisdictions. Maps for incorporated jurisdictions in the planning area do not include base flood elevations however, some of the unincorporated county floodplains do include base flood elevations.

The NRPC office building is not located in a SFHA. The facility has no history of flood damages and none are anticipated in the future.

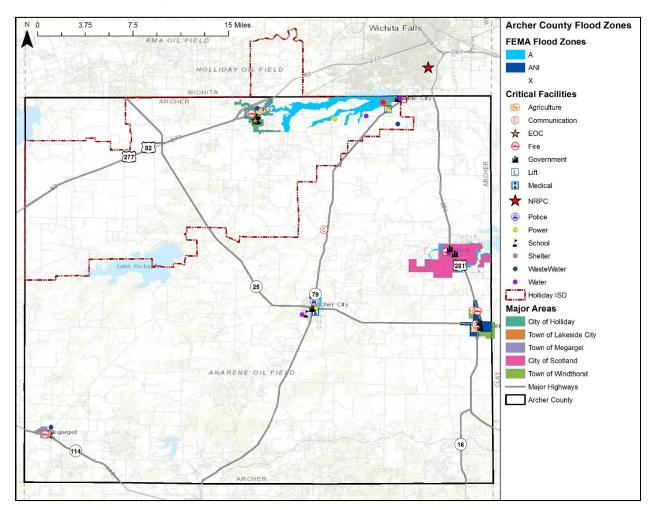


Figure 13-1. Estimated Flood Zones in Archer County

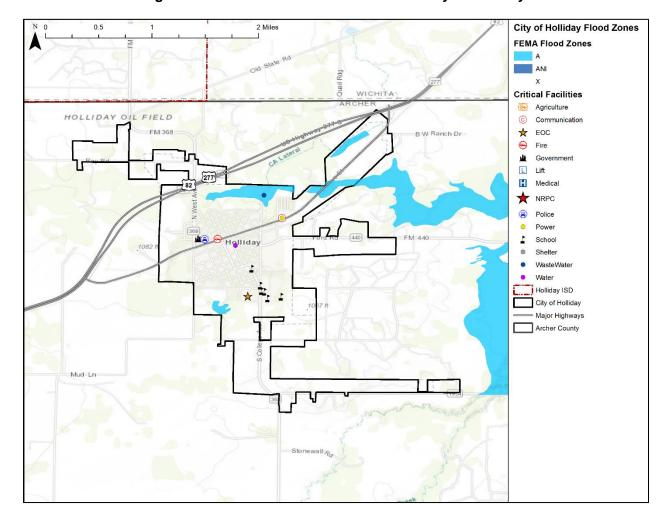


Figure 13-2. Estimated Flood Zones in the City of Holliday

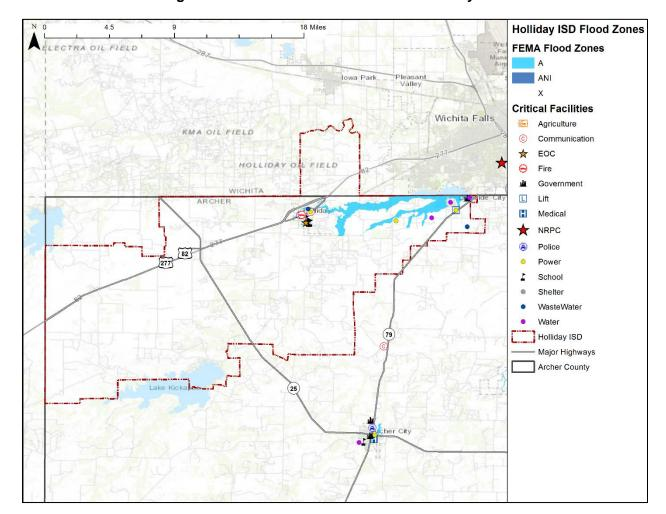


Figure 13-3. Estimated Flood Zones in Holliday ISD

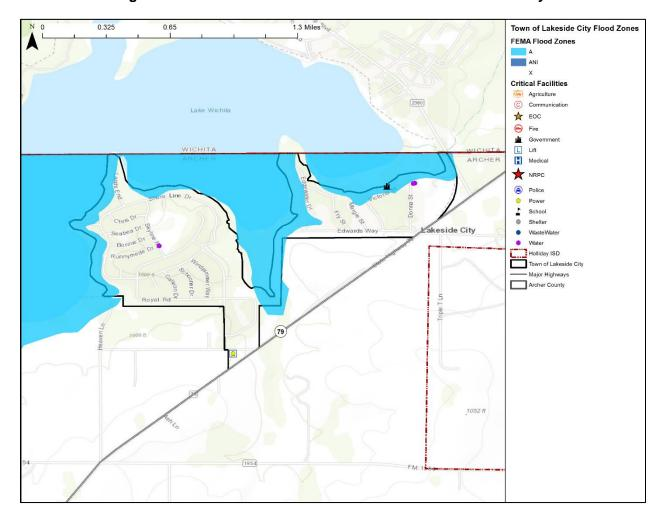


Figure 13-4. Estimated Flood Zones in the Town of Lakeside City

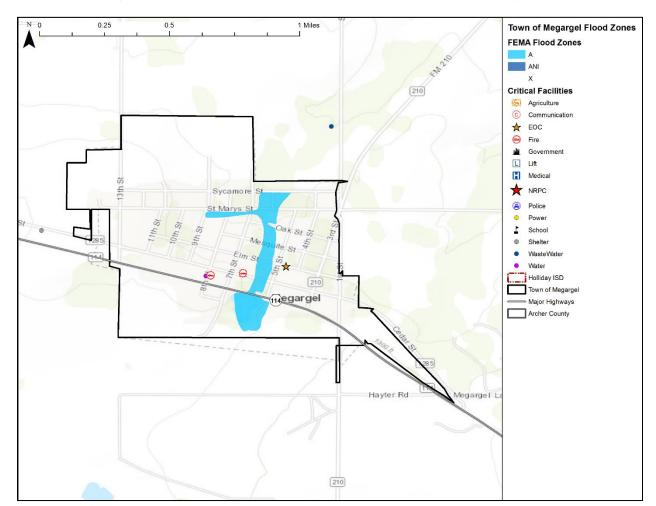


Figure 13-5. Estimated Flood Zones in the City of Town of Megargel

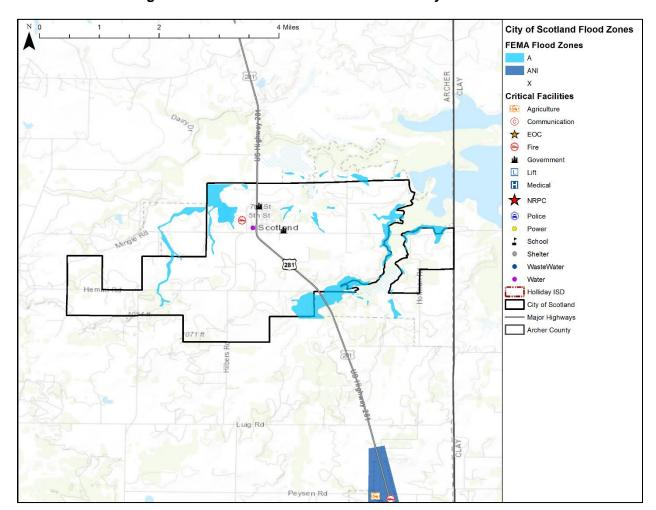


Figure 13-6. Estimated Flood Zones in the City of Scotland

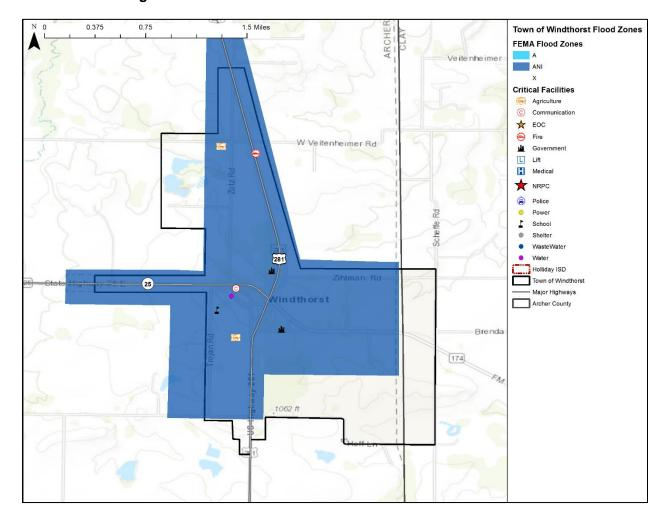


Figure 13-7. Estimated Flood Zones in the Town of Windthorst

EXTENT

The severity of a flood event is determined by a combination of several factors including: stream and river basin topography and physiography; precipitation and weather patterns; recent soil moisture conditions; and degree of vegetative clearing and impervious surface. Typically, floods are long-term events that may last for several days.

Determining the intensity and magnitude of a flood event is dependent upon the flood zone and location of the flood hazard area in addition to depths of flood waters. Extent of flood damages can be expected to be more damaging in the areas that will convey a base flood. FEMA categorizes areas on the terrain according to how the area will convey flood water. Flood zones are the categories that are mapped on Flood Insurance Rate Maps. Table 13-1 provides a description of FEMA flood zones and the flood impact in terms of severity or potential harm. Flood Zones A, AE and X are the only hazard areas mapped in the region. Figures 13-1 through 13-7 should be read in conjunction with the extent for flooding in Tables 13-1 and 13-2 to determine the intensity of a potential flood event.

Table 13-1. Flood Zones

INTENSITY	ZONE	DESCRIPTION					
HIGH	ZONE A	Areas with a one percent annual chance of flooding and a 26 percent chance of flooding over the life of a 30-year mortgage. Because detailed analyses are not performed for such areas, no depths base flood elevations are shown within these zones.					
	ZONE A1-30	These are known as numbered A Zones (e.g., A7 or A14). Thi the base floodplain where the FIRM shows a Base Flood Eleva (BFE) (old format).					
	ZONE AE	The base floodplain where base flood elevations are provided. A Zones are now used on the new format FIRMs instead of A1-A3 Zones.					
	ZONE AO	River or stream flood hazard areas and areas with a one percent greater chance of shallow flooding each year, usually in the form sheet flow, with an average depth ranging from one to three fee These areas have a 26 percent chance of flooding over the life of 30-year mortgage. Average flood depths derived from details analyses are shown within these zones.					
	ZONE AH	Areas with a one percent annual chance of shallow flooding, usually in the form of a pond, with an average depth ranging from one to three feet. These areas have a 26 percent chance of flooding over the life of a 30-year mortgage. Base flood elevations derived from detailed analyses are shown at selected intervals within these zones.					
	ZONE A99	Areas with a one percent annual chance of flooding that will be protected by a federal flood control system where construction has reached specified legal requirements. No depths or base flood elevations are shown within these zones.					
	ZONE AR	Areas with a temporarily increased flood risk due to the building or restoration of a flood control system (such as a levee or a dam). Mandatory flood insurance purchase requirements will apply, but rates will not exceed the rates for unnumbered A zones if the structure is built or restored in compliance with Zone AR floodplain management regulations.					
HIGH COASTAL	ZONE VE, V1-30	Coastal areas with a 1% or greater chance of flooding and an additional hazard associated with storm waves. These areas have a 26 percent chance of flooding over the life of a 30-year mortgage. No base flood elevations are shown within these zones.					
MODERATE to LOW	ZONE X 500	An area inundated by 500-year flooding; an area inundated by 100-year flooding with average depths of less than one foot or with drainage areas less than one square mile; or an area protected by levees from 100-year flooding.					

Zone A is interchangeably referred to as the 100-year flood, the one-percent-annual chance flood, the Special Flood Hazard Area (SFHA), or more commonly, the base flood. This is the area that will convey

the base flood and constitutes a threat to the planning area. The impact from a flood event can be more damaging in areas that will convey a base flood.

Structures built in the SFHA are subject to damage by rising waters and floating debris. Moving flood water exerts pressure on everything in its path and causes erosion of soil and solid objects. Utility systems, such as heating, ventilation, air conditioning, fuel, electrical systems, sewage maintenance systems and water systems, if not elevated above base flood elevation, may also be damaged.

The intensity and magnitude of a flood event is also determined by the depth of flood waters. Table 13-2 describes the stream gauge data provided by the United States Geological Survey (USGS).

JURISDICTION ²	PEAK FLOOD EVENT
Archer County	Little Wichita River near Archer City, Archer County, Texas reached an overflow elevation of 27.03 feet in May of 1989. The average peak flow for the Wichita River is 19.95 feet.
Archer County	North Fork Little Wichita River near Archer City, Archer County, Texas reached an overflow elevation of 5.67 feet in September of 1966. The average peak flow for the Wichita River is 3.72 feet.

Table 13-2. Extent for Archer County¹

The range of flood intensity that the County can experience is high, or Zone A. Based on historical occurrences, the planning area, including the Holliday ISD, all participating jurisdictions, and the NRPC, could expect to experience up to 6.1 inches of rainfall within a 35 hour period, resulting in flash flooding.

The data described in Tables 13-1 and 13-2, together with Figures 13-1 and 13-7, and historical occurrences for the area, provides an estimated potential magnitude and severity for the County. For example Archer County, as shown in Figure 13-1, has areas designated as Zone A. Reading this figure in conjunction with Table 13-1 means the area is an area of high risk for flood. It is noted that the NRPC is not located in a special flood hazard area and has no known localized flood risk. In addition, the Holliday ISD facilities are located outside of the SFHA and have no known localized flood risk.

HISTORICAL OCCURRENCES

Historical evidence indicates that areas within the planning area, including all participating jurisdictions, are susceptible to flooding, especially in the form of flash flooding. It is important to note that only flood events that have been reported have been factored into this risk assessment, therefore it is likely that additional flood occurrences have gone unreported before and during the recording period. Table 13-3 identifies historical flood events that resulted in damages, injuries, or fatalities within

¹ Severity estimated by averaging floods at certain stage level over the history of flood events. Severity and peak events are based on U.S. Geological Survey data.

² Severity is provided for jurisdictions where peak data was provided.

the Archer County planning area, including all participating jurisdictions. Table 13-4 provides the historical flood event summary by jurisdiction. Historical data is provided by the Storm Prediction Center (NOAA), NCEI database for Archer County.

Historical flood data for the Holliday ISD are provided within the Holliday City-wide events per the NCEI database.

Table 13-3. Historical Flood Events, 1996-2018³

JURISDICTION	DATE	TIME	DEATHS	INJURIES	PROPERTY DAMAGE	CROP DAMAGE
Town of Megargel	8/16/2005	6:40 AM	0	0	\$6,548	\$0
Archer County	6/26/2007	1:47 PM	0	0	\$12,344	\$0

Table 13-4. Summary of Historical Flood Events, January 1996-2018

JURISDICTION	NUMBER OF EVENTS	DEATHS	INJURIES	PROPERTY DAMAGE	CROP DAMAGE
Archer County	18	0	0	\$12,344	\$0
City of Holliday ⁴	5	0	0	\$0	\$0
Town of Lakeside City	2	0	0	\$0	\$0
Town of Megargel	1	0	0	\$6,548	\$0
City of Scotland	0	NA	NA	NA	NA
Town of Windthorst	0	NA	NA	NA	NA
NRPC ⁵	12	0	0	\$0	\$0
TOTAL LOSSES	38	0	0	\$18,892	

Significant Events

Flash Flood on August 16, 2005 - Town of Megargel

A round of numerous thunderstorms and showers moved over western north Texas during the morning hours of August 16, and dropped rainfall totals of 2.5 to 6 inches. Heavy runoff from these storms generated flash flooding through the mid-afternoon hours of August 16 and river flooding of several

³ Only recorded events with fatalities, injuries, and/or damages are listed, values are in 2019 dollars.

⁴ Includes the Holliday ISD

⁵ NRPC events were taken from the NCEI database as reported for the City of Wichita Falls. None of the events have resulted in damages or injuries to the NRPC facility or staff.

rivers in the area. A local law enforcement official reported that a car was stalled in high water on Texas State Highway 114, one mile southeast of Megargel.

Flash Flood on June 26, 2007 - Archer County

Waves of intense showers and thunderstorms moved north through northern Texas. The heavy rainfall and already saturated ground helped create more flash flooding through the morning and early afternoon hours. Two houses on Coleman Road were evacuated due to continued high water.

PROBABILITY OF FUTURE EVENTS

Based on recorded historical occurrences and extent within the Archer County planning area, including all participating jurisdictions, flooding is highly likely and an event will likely occur within the next year. The NRPC and the Holliday ISD facilities have no history of flood events and an event directly impacting either entity is unlikely.

VULNERABILITY AND IMPACT

A property's vulnerability to a flood depends on its location and proximity to the floodplain. Structures that lie along banks of a waterway are the most vulnerable and are often repetitive loss structures. The County and all participating jurisdictions encourage development outside of the floodplain, and the impact for flood for the entire planning area is limited as facilities and services would be shut down for 24 hours or less, depending on the scale of the storm.

Table 13-5 includes the critical facilities identified in Appendix C that were determined to be located within the SFHA by FIRM mapping and further by each participating jurisdiction.

Table 13-5. Critical Facilities in the Floodplain by Jurisdiction

JURISDICTION	CRITICAL FACILITIES
Archer County	None (County Government facilities are located within incorporated jurisdictional boundaries)
City of Holliday	1 Water Treatment Facility
Holliday ISD	None
Town of Lakeside City	1 Government Facility
Town of Megargel	None
City of Scotland	1 Fire Station, 1 Water Treatment Facility, 1 Government Facility
Town of Windthorst	1 Fire Station, 2 Government Facilities, 1 School, 1 Water Treatment Facility, 2 Agriculture Facilities, 1 Communication Facility
NRPC	None

Historic loss estimates due to flood are presented in Table 13-6 below. Considering 38 flood events over a 23-year period, frequency is approximately one to two events every year.

Annualized losses are not included for the Holliday ISD as there have not been events or losses to affect the Independent School District separate and apart from a historical occurrence for the City of Holliday.

Table 13-6. Potential Annualized Losses by Jurisdiction

JURISDICTION	PROPERTY & CROP LOSS	ANNUAL LOSS ESTIMATES
Archer County	\$12,344	\$537
City of Holliday	\$0	\$0
Holliday ISD	\$0	\$0
Town of Lakeside City	\$0	\$0
Town of Megargel	\$6,548	\$285
City of Scotland	\$0	\$0
Town of Windthorst	\$0	\$0
NRPC	\$0	\$0
Planning Area	\$18,892	\$822

The severity of a flooding event varies depending on the relative risk to citizens and structures located within each city. Table 13-7 depicts the level of impact for Archer County and each participating jurisdiction.

Table 13-7. Impact by Jurisdiction

JURISDICTION	IMPACT	DESCRIPTION
Archer County	Minor	It is anticipated that Archer County could anticipate an impact of "minor" with critical facilities would be shut down for 24 hours or less and less than 10 percent of property would be destroyed or damaged.
City of Holliday	Minor	It is anticipated that the City of Holliday could anticipate an impact of "minor" with critical facilities would be shut down for 24 hours or less and less than 10 percent of property would be destroyed or damaged.
Holliday ISD	Minor	It is anticipated that the Holliday ISD could anticipate an impact of "minor" with critical facilities would be shut down for 24 hours or less and less than 10 percent of property would be destroyed or damaged.
Town of Lakeside City	Minor	It is anticipated that the Town of Lakeside City could anticipate an impact of "minor" with critical facilities would be shut down for 24 hours or less and less than 10 percent of property would be destroyed or damaged.

JURISDICTION	IMPACT	DESCRIPTION
Town of Megargel	Minor	It is anticipated that the Town of Megargel could anticipate an impact of "minor" with critical facilities would be shut down for 24 hours or less and less than 10 percent of property would be destroyed or damaged.
City of Scotland	Minor	It is anticipated that the City of Scotland could anticipate an impact of "minor" with critical facilities would be shut down for 24 hours or less and less than 10 percent of property would be destroyed or damaged.
Town of Windthorst	Minor	It is anticipated that the Town of Windthorst could anticipate an impact of "minor" with critical facilities would be shut down for 24 hours or less and less than 10 percent of property would be destroyed or damaged.
NRPC	Minor	It is anticipated that the NRPC could anticipate an impact of "minor" with critical facilities would be shut down for 24 hours or less and less than 10 percent of property would be destroyed or damaged.

Assessment of Impacts

Flooding is the deadliest natural disaster that occurs in the U.S. each year, and it poses a constant and significant threat to the health and safety of the people in the Archer County planning area. Impacts to the planning area can include:

- Flood-related rescues may be necessary at swift and low water crossings or in flooded neighborhoods where roads have become impassable, placing first responders in harm's way.
- Evacuations may be required for entire neighborhoods because of rising floodwaters, further taxing limited response capabilities and increasing sheltering needs for displaced residents.
- Health risks and threats to residents are elevated after the flood waters have receded due to contaminated flood waters (untreated sewage and hazardous chemicals) and mold growth typical in flooded buildings and homes.
- > Significant flood events often result in widespread power outages increasing the risk to more vulnerable portions of the population who rely on power for health and/or life safety.
- Extended power outage can result in an increase in structure fires and/or carbon monoxide poisoning as individuals attempt to cook or heat their home with alternate, unsafe cooking or heating devices, such as grills.
- > Floods can destroy or make residential structures uninhabitable, requiring shelter or relocation of residents in the aftermath of the event.
- First responders are exposed to downed power lines, contaminated and potentially unstable debris, hazardous materials, and generally unsafe conditions, elevating the risk of injury to first responders and potentially diminishing emergency response capabilities.
- > Emergency operations and services may be significantly impacted due to damaged facilities.
- Significant flooding can result in the inability of emergency response vehicles to access areas of the community.
- Critical staff may suffer personal losses or otherwise impacted by a flood event and unable to report for duty, limiting response capabilities.
- City or county departments may be flooded, delaying response and recovery efforts for the entire community.

- ➤ Private sector entities that the jurisdiction and its residents rely on, such as utility providers, financial institutions, and medical care providers may not be fully operational and may require assistance from neighboring communities until full services can be restored.
- Damage to infrastructure may slow economic recovery since repairs may be extensive and lengthy.
- Some businesses not directly damaged by the flood may be negatively impacted while utilities are being restored or water recedes, further slowing economic recovery.
- When the community is affected by significant property damage it is anticipated that funding would be required for infrastructure repair and restoration, temporary services and facilities, overtime pay for responders, and normal day-to-day operating expenses.
- Displaced residents may not be able to immediately return to work, further slowing economic recovery.
- Residential structures substantially damaged by a flood may not be rebuilt for years and uninsured or underinsured residential structures may never be rebuilt, reducing the tax base for the community.
- Large floods may result in a dramatic population fluctuation, as people are unable to return to their homes or jobs and must seek shelter and/or work outside of the affected area.
- > Businesses that are uninsured or underinsured may have difficulty reopening, which results in a net loss of jobs for the community and a potential increase in the unemployment rate.
- Recreation activities such as fishing, boating, and camping activities at Lake Kickapoo or Lake Olney may be unavailable and tourism can be unappealing for years following a large flood event, devastating directly related local businesses and negatively impacting economic recovery.
- Flooding may cause significant disruptions of clean water and sewer services, elevating health risks and delaying recovery efforts.
- > The psycho-social effects on flood victims and their families can traumatize them for long periods of time, creating long term increases in medical treatment and services.
- > Extensive or repetitive flooding can lead to decreases in property value for the affected community.
- > Flood poses a potential catastrophic risk to annual and perennial crop production and overall crop quality leading to higher food costs.
- > Flood related declines in production may lead to an increase in unemployment.
- Large floods may result in loss of livestock, potential increased livestock mortality due to stress and water borne disease, and increased cost for feed.

The overall extent of damages caused by floods is dependent on the extent, depth and duration of flooding, and the velocities of flows in the flooded areas. The level of preparedness and pre-event planning done by government, businesses, and citizens will contribute to the overall economic and financial conditions in the aftermath of a flood event.

NATIONAL FLOOD INSURANCE PROGRAM (NFIP) PARTICIPATION

Flood insurance offered through the National Flood Insurance Program (NFIP) is the best way for home and business owners to protect themselves financially against the flood hazard. Archer County, the City of Holliday, the Town of Lakeside City, the Town of Megargel, and the City of Scotland are currently participating in the NFIP and are in good standing. The Town of Windthorst is not currently mapped and the community does not participate in the NFIP. The Holliday ISD and the NRPC are not eligible entities for participation in the NFIP and both are located outside of the SFHA.

All participating jurisdictions currently have in place minimum NFIP standards for new construction and substantial improvements of structures. These jurisdictions are considering adopting additional higher regulatory NFIP standards to limit floodplain development. The flood hazard areas throughout the planning area are subject to periodic inundation, which may result in loss of life and property, health and safety hazards, disruption of commerce and governmental services, and extraordinary public expenditures for flood protection and relief, of which adversely affect public safety.

These flood losses are created by the cumulative effect of obstructions in floodplains which cause an increase in flood heights and velocities, and by the occupancy of flood hazard areas by uses vulnerable to floods and hazardous to other lands because they are inadequately elevated, flood-proofed or otherwise protected from flood damage. Mitigation actions are included to address flood maintenance issues as well, including routinely clearing debris from drainage systems and bridges and expanding drainage culverts and storm water structures to more adequately convey flood waters.

It is the purpose of Archer County and all participating jurisdictions to continue to promote the public health, safety and general welfare by minimizing public and private losses due to flood conditions in specific areas. All of the NFIP participating jurisdictions in the Plan are guided by their local Flood Damage Prevention Ordinance. These communities will continue to comply with NFIP requirements through their local permitting, inspection, and record-keeping requirements for new and substantially developed construction. Further, the NFIP program for all of the participating jurisdictions promotes sound development in floodplain areas and includes provisions designed to:

- Protect human life and health;
- Minimize expenditure of public money for costly flood control projects;
- Minimize the need for rescue and relief efforts associated with flooding and generally undertaken at the expense of the general public;
- Minimize prolonged business interruptions;
- Minimize damage to public facilities and utilities such as water and gas mains, electric, telephone and sewer lines, streets, and bridges located in floodplains;
- Help maintain a stable tax base by providing for the sound use and development of floodprone areas in such a manner as to minimize future flood blight areas; and
- > Ensure that potential buyers are notified that property is in a flood area.

In order to accomplish these tasks, Archer County and all participating jurisdictions seek to follow these guidelines to achieve flood mitigation by:

- Restrict or prohibit uses that are dangerous to health, safety, or property in times of flood, such as filling or dumping, that may cause excessive increases in flood heights and/or velocities;
- Require that uses vulnerable to floods, including facilities, which serve such uses, be protected against flood damage at the time of initial construction as a method of reducing flood losses;

- Control the alteration of natural floodplains, stream channels, and natural protective barriers, which are involved in the accommodation of floodwaters:
- Control filling, grading, dredging, and other development, which may increase flood damage; and
- Prevent or regulate the construction of flood barriers which will unnaturally divert floodwaters or which may increase flood hazards to other lands.

NFIP COMPLIANCE AND MAINTENANCE

As mentioned, Archer County and all participating jurisdictions have developed mitigation actions that relate to either NFIP maintenance or compliance. Compliance and maintenance actions can be found in Section 17.

Flooding was identified by the majority of participating communities as a moderate risk hazard during hazard ranking activities at the Risk Assessment Workshop. As such, many of the mitigation actions were developed with flood mitigation in mind. A majority of these flood actions address compliance with the NFIP and implementing flood awareness programs. Participating jurisdictions recognize the need and are working towards adopting higher NFIP regulatory standards to further minimize flood risk in their community. In addition, each jurisdiction is focusing on NFIP public awareness activities. This includes promoting the availability of flood insurance by placing NFIP brochures and flyers in public libraries or public meeting places.

All participating jurisdictions in the NFIP have a designated floodplain administrator. All floodplain administrators in the planning area will continue to maintain compliance with the NFIP including continued floodplain administration, zoning ordinances, and development regulation. The floodplain ordinance adopted by each participating jurisdiction outlines the minimum requirements for development in special flood hazard areas.

REPETITIVE LOSS

The Severe Repetitive Loss (SRL) Grant Program under FEMA provides federal funding to assist states and communities in implementing mitigation measures to reduce or eliminate the long-term risk of flood damage to severe repetitive loss residential structures insured under the NFIP. The Texas Water Development Board (TWDB) administers the SRL grant program for the State of Texas. One of the goals of the FMA program is to reduce the burden of repetitive loss and severe repetitive loss properties on the NFIP through mitigation activities that significantly reduce or eliminate the threat of future flood damages.

Repetitive Loss properties are defined as structures that are:

- Any insurable building for which 2 or more claims of more than \$1,000 each, paid by the National Flood Insurance Program (NFIP) within any 10-year period, since 1978;
- May or may not be currently insured under the NFIP.

Severe Repetitive Loss properties are defined as residential properties that are:

- Covered under the NFIP and have at least four flood related damage claim payments (building and contents) over \$5,000.00 each, and the cumulative amount of such claims payments exceed \$20,000; or
- At least two separate claim payments (building payments only) have been made with the cumulative amount of the building portion of such claims exceeding the market value of the building.

In either scenario, at least two of the referenced claims must have occurred within any ten-year period, and must be greater than 10 days apart. None of the participating jurisdictions currently have any repetitive loss properties.

⁶ Source: Texas Water Development Board

SECTION 14: WINTER STORM

Hazard Description	1
Location	3
Extent	3
Historical Occurrences	4
Significant Events	6
Probability of Future Events	6
Vulnerability and Impact	6
Assessment of Impacts	8

HAZARD DESCRIPTION



A severe winter storm event is identified as a storm with snow, ice, or freezing rain. This type of storm can cause significant problems for area residents. Winter storms are associated with freezing or frozen precipitation such as freezing rain, sleet, snow, and the combined effects of winter precipitation and strong winds. Wind chill is a function of temperature and wind. Low wind chill is a product of high winds and freezing temperatures.

Winter storms that threaten Archer County planning area usually begin as powerful cold fronts that push south from central Canada. Although the county is at risk to ice hazards, extremely cold temperatures, and snow, the effects and frequencies of winter storm events are generally mild and short-lived. As indicated in Figure 14-1, on average, the Archer County planning area, including all participating jurisdictions, Holliday ISD, and the NRPC, typically experience approximately 18-24 extreme cold days a year, meaning up to 24 days are at or around freezing temperatures. During times of ice and snow accumulation, response times will increase until public works road crews are able to make major roads passable. Table 14-1 describes the types of winter storms possible to occur in the Archer County planning area, including all participating jurisdictions, Holliday ISD, and the NRPC.

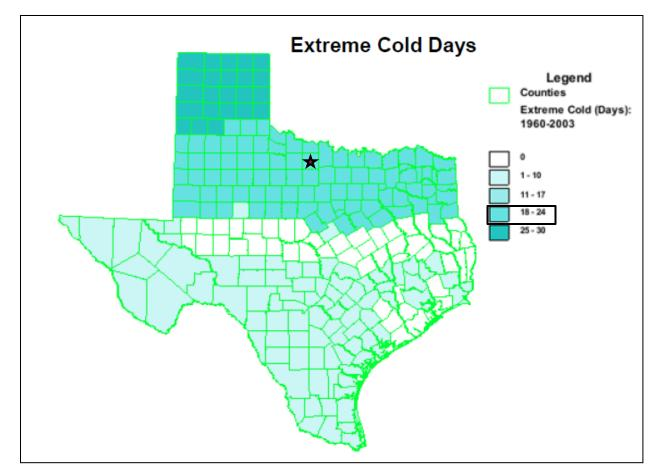


Figure 14-1. Extreme Cold Days, 1960-2003¹

Table 14-1. Types of Winter Storms

TYPE OF WINTER STORM	DESCRIPTION
Winter Weather Advisory	This alert may be issued for a variety of severe conditions. Weather advisories may be announced for snow, blowing or drifting snow, freezing drizzle, freezing rain, or a combination of weather events.
Winter Storm Watch	Severe winter weather conditions may affect your area (freezing rain, sleet, or heavy snow may occur separately or in combination).
Winter Storm Warning	Severe winter weather conditions are imminent.
Freezing Rain or Freezing Drizzle	Rain or drizzle is likely to freeze upon impact, resulting in a coating of ice glaze on roads and all other exposed objects.

¹ Source: National Weather Service. Archer County indicated by star.

TYPE OF WINTER STORM	DESCRIPTION
Sleet	Small particles of ice usually mixed with rain. If enough sleet accumulates on the ground, it makes travel hazardous.
Blizzard Warning	Sustained wind speeds of at least 35 mph are accompanied by considerable falling or blowing snow. This alert is the most perilous winter storm with visibility dangerously restricted.
Frost/Freeze Warning	Below freezing temperatures are expected and may cause significant damage to plants, crops, and fruit trees.
Wind Chill	A strong wind combined with a temperature slightly below freezing can have the same chilling effect as a temperature nearly 50 degrees lower in a calm atmosphere. The combined cooling power of the wind and temperature on exposed flesh is called the wind-chill factor.

LOCATION

Winter storm events are not confined to specific geographic boundaries. Therefore, all existing and future buildings, facilities, and populations in the Archer County planning area, including all participating jurisdictions, Holliday ISD, and the NRPC, are considered to be exposed to a winter storm hazard and could potentially be impacted.

EXTENT

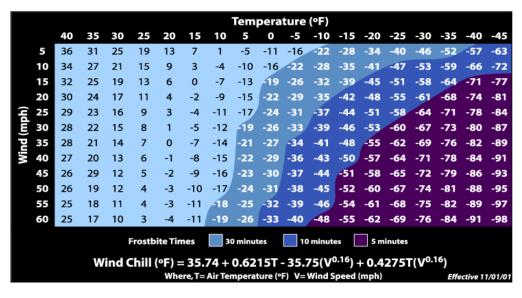
The extent or magnitude of a severe winter storm is measured in intensity based on the temperature and level of accumulations as shown in Table 14-2. Table 14-2 should be read in conjunction with the wind-chill factor described in Figure 14-2 to determine the intensity of a winter storm. The chart is not applicable when temperatures are over 50°F or winds are calm. This is an index developed by the National Weather Service.

Table 14-2. Magnitude of Severe Winter Storms

INTENSITY	TEMPERATURE RANGE (Fahrenheit)	EXTENT DESCRIPTION
Mild	40° – 50°	Winds less than 10 mph and freezing rain or light snow falling for short durations with little or no accumulations
Moderate	30° – 40°	Winds 10 – 15 mph and sleet and/or snow up to 4 inches
Significant	25° – 30°	Intense snow showers accompanied with strong gusty winds between 15 and 20 mph with significant accumulation
Extreme	20° – 25°	Wind driven snow that reduces visibility, heavy winds (between 20 to 30 mph), and sleet or ice up to 5 millimeters in diameter
Severe	Below 20°	Winds of 35 mph or more and snow and sleet greater than 4 inches

Figure 14-2. Wind Chill Chart





Wind chill temperature is a measure of how cold the wind makes real air temperature feel to the human body. Since wind can dramatically accelerate heat loss from the body, a blustery 30°F day would feel just as cold as a calm day with 0°F temperatures. The Archer County planning area, including all participating jurisdictions, Holliday ISD, and the NRPC, has never experienced a blizzard, but based on 19 previous occurrences recorded from 1996 through 2018, it has been subject to winter storm watches, warnings, freezing rain, sleet, snow, and wind chill.

The average number of cold days is similar for the entire planning area, including all participating jurisdictions, Holliday ISD, and the NRPC. Therefore, the intensity or extent of a winter storm event to be mitigated for the area ranges from mild to extreme according to the definitions at Table 14-2. The entire Archer County planning area can expect anywhere between 0.1 to 4.0 inches of ice and snow during a winter storm event and temperatures between 20 and 50 degrees with winds ranging from 0 to 20 mph.

HISTORICAL OCCURRENCES

Table 14-3 shows historical occurrences for Archer County from 1996 through 2018 provided by the NCEI database. There have been 19 recorded winter storm events in Archer County, including the Holliday ISD and all participating jurisdictions. Similarly, there have been 19 recorded winter storm events in Wichita Falls, the location of the NRPC facility. Historical winter storm information, as provided by the NCEI, identifies winter storm activity across a multi-county forecast area for each event. The appropriate percentage of the total property and crop damage reported for the entire forecast area has been allocated to each county impacted by the event. Historical winter storm data for the county, all participating jurisdictions, Holliday ISD, and the NRPC, are provided on a County-

wide basis per the NCEI database. Table 14-3 shows historical incident information for the planning area.

Table 14-3. Historical Winter Storm Events, 1996-2018²

JURISDICTION	DATE	DEATHS	INJURIES	PROPERTY DAMAGE	CROP DAMAGE
Archer County	1/1/1996	0	0	\$0	\$0
Archer County	1/8/1997	0	0	\$0	\$0
Archer County	12/26/1997	0	0	\$0	\$0
Archer County	12/21/1998	0	0	\$0	\$0
Archer County	12/23/1998	0	0	\$0	\$0
Archer County	12/26/2000	0	0	\$36,952	\$0
Archer County	2/15/2001	0	0	\$0	\$0
Archer County	11/27/2001	0	0	\$0	\$0
Archer County	2/14/2004	0	0	\$0	\$0
Archer County	12/22/2004	0	0	\$0	\$0
Archer County	11/29/2006	0	0	\$0	\$0
Archer County	1/12/2007	0	0	\$6,353	\$0
Archer County	1/3/2008	0	0	\$12,184	\$0
Archer County	12/24/2009	0	0	\$0	\$0
Archer County	1/28/2010	0	0	\$0	\$0
Archer County	2/11/2010	0	0	\$0	\$0
Archer County	2/8/2011	0	0	\$0	\$0
Archer County	12/1/2013	0	0	\$0	\$0
Archer County	2/27/2015	0	0	\$0	\$0
Archer County	12/26/1997	0	0	\$0	\$0
Archer County	12/21/1998	0	0	\$0	\$0
TOTALS		0	0	\$55,4	190

² Values are in 2019 dollars.

Significant Events

December, 26, 2000 - Archer County

A major winter storm developed across north Texas during the evening of the 25th, with significant accumulations of ice and snow beginning around 0300 CST on the 26th, and lasting through most of the day. Across Hardeman and northern Foard Counties, a mixture of sleet and freezing rain fell overnight on the 26th before changing to all snow during the day, with total ice and snow accumulations between 2 and 4 inches observed. Across the remainder of western north Texas, a mixture of sleet and freezing rain accumulated to a depth of 1 to 2 inches. Although damage to personal and public property and infrastructure was greater across portions of south central and southeast Oklahoma, approximately 25,000 residents lost power and schools were closed for 1 to 2 days. Hundreds of insurance claims were also received by local insurance companies for damage to property.

PROBABILITY OF FUTURE EVENTS

According to historical records, the planning area experiences approximately one winter storm event each year. Hence, the probability of a future winter storm event affecting the Archer County planning area, including all participating jurisdictions, Holliday ISD, and the NRPC, is highly likely, with a winter storm likely to occur within the next year.

VULNERABILITY AND IMPACT

During periods of extreme cold and freezing temperatures, water pipes can freeze and crack, and ice can build up on power lines, causing them to break under the weight or causing tree limbs to fall on the lines. These events can disrupt electric service for long periods.

An economic impact may occur due to increased consumption of heating fuel, which can lead to energy shortages and higher prices. House fires and resulting deaths tend to occur more frequently from increased and improper use of alternate heating sources. Fires during winter storms also present a greater danger because water supplies may freeze and impede firefighting efforts.

All populations, buildings, critical facilities, and infrastructure in the entire Archer County planning area, including all participating jurisdictions, Holliday ISD, and the NRPC, are vulnerable to severe winter events.

The following critical facilities would be vulnerable to Winter Storm events in each participating jurisdiction:

Table 14-4. Critical Facilities by Jurisdiction

JURISDICTION	CRITICAL FACILITIES
Alcher County	None (County Government facilities are located within incorporated jurisdictional boundaries)
City of Floriday	1 Government Facility, 1 Police Station, 1 Fire Station, 1 Water Treatment Facility

JURISDICTION	CRITICAL FACILITIES
Holliday ISD	8 School Facilities (including schools, support facilities, transportation facility, administration), 3 Athletic Fields
Town of Lakeside City	2 Water/Wastewater Treatment Facility, 1 Water Tower, 1 Water Ground Storage Facility, 2 Lift Stations, 1 Government Facility, 1 Generator (located at critical lift station)
Town of Megargel	1 Government Facility, 2 Fire Stations, 1 Evacuation Facility, 2 Water/Wastewater Treatment Facilities
City of Scotland	1 Fire Station, 1 Water Treatment Facility, 1 Government Facility
Town of Windthorst	1 Fire Station, 2 Government Facilities, 1 School, 1 Water Treatment Facility
NRPC	1 Office Building

People and animals are subject to health risks from extended exposure to cold air. Elderly people are at greater risk of death from hypothermia during these events, especially in the rural areas of the county where populations are sparse, icy roads may impede travel, and there are fewer neighbors to check in on the elderly. According to the U.S. Center for Disease Control, every year hypothermia kills about 600 Americans, half of whom are 65 years of age or older. In addition, populations living below the poverty level may not be able to afford to run air-conditioning on a regular basis

The NRPC employees may be at risk during winter storm events, particularly those whose jobs consist of outdoor activities such as maintenance. The NRPC employs 28 people who frequently travel and may be at greater risk during winter storm events.

Population over 65 in the entire Archer County planning area is estimated at 18.7% of the total population or an estimated total of 1,647³ potentially vulnerable residents in the planning area based on age. An estimated 8.8% of the planning area population live below the poverty level (Table 14-5).

Table 14-5. Population at Greater Risk by Jurisdiction

JURISDICTION	POPULATION 65 AND OLDER	POPULATION BELOW POVERTY LEVEL
Archer County ⁴	1,647	774
City of Holliday	296	291
Town of Lakeside City	209	10
Town of Megargel	70	25

-

³ US Census Bureau 2017 data for Archer County

⁴ County totals includes all incorporated jurisdictions and unincorporated areas.

JURISDICTION	POPULATION 65 AND OLDER	POPULATION BELOW POVERTY LEVEL
City of Scotland	59	62
Town of Windthorst	109	24

The Holliday Independent School District is also at risk from winter storm events. Power outages at schools without emergency generators could make the schools unsafe for students to attend. The Holliday ISD will also have to consider the safety of the students during the transportation to and from the schools, if roadways are closed, unsafe, or obstructed. There is also a risk as sporting events and practices at the ISD athletic fields where events are typically held outside during late fall or early winter when temperatures begin to lower. Ice storms during the school day can lead to early school closings often combined with hazardous driving conditions. The risk of injury to students and faculty will be elevated along walkways and parking lots as well as access and secondary roads. In addition, the Holliday ISD employs 30 people who frequently work outdoors and may be at greater risk during winter storm events.

Historic loss, in 2019 dollars, is estimated at \$55,490 in damages over the 23-year recording period giving an approximate loss of \$2,413 in damages annually (Table 14-6). The potential severity of impact for the Archer County planning area, including all participating jurisdictions, Holliday ISD, and the NRPC, are "Limited" meaning injuries are treatable with first aid, shutdown of facilities and services for 24 hours or less, and less than 10% of property destroyed or with major damage.

Annualized losses are not included for Holliday ISD as there have not been events or losses to affect either Independent School District separate and apart from a historical occurrence for the City of Holliday. Additionally, annualized losses are not included for the NRPC as they have no recorded losses, injuries or fatalities as a result of winter storms.

Table 14-6. Potential Annualized Losses for Archer County Planning Area

JURISDICTION	PROPERTY & CROP LOSS	ANNUAL LOSS ESTIMATES
Archer County	\$55,490	\$2,413

Assessment of Impacts

The greatest risk from a winter storm hazard is to public health and safety. Potential impacts for the planning area may include:

- Vulnerable populations, particularly the elderly and infants, can face serious or life-threatening health problems from exposure to extreme cold including hypothermia and frostbite.
- Loss of electric power or other heat source can result in increased potential for fire injuries or hazardous gas inhalation because residents burn candles for light or use fires or generators to stay warm.
- Response personnel, including utility workers, public works personnel, debris removal staff, tow truck operators, and other first responders, are subject to injury or illness resulting from exposure to extreme cold temperatures.

- Response personnel would be required to travel in potentially hazardous conditions, elevating the life safety risk due to accidents and potential contact with downed power lines.
- Operations or service delivery may experience impacts from electricity blackouts due to winter storms.
- Power outages are possible throughout the planning area due to downed trees and power lines and/or rolling blackouts.
- Critical facilities without emergency backup power may not be operational during power outages.
- Emergency response and service operations may be impacted by limitations on access and mobility if roadways are closed, unsafe, or obstructed.
- > Hazardous road conditions will likely lead to increases in automobile accidents, further straining emergency response capabilities.
- > Depending on the severity and scale of damage caused by ice and snow events, damage to power transmission and distribution infrastructure can require days or weeks to repair.
- > A winter storm event could lead to tree, shrub, and plant damage or death.
- > Severe cold and ice could significantly damage agricultural crops.
- Schools may be forced to shut early due to treacherous driving conditions.
- Exposed water pipes may be damaged by severe or late season winter storms at both residential and commercial structures, causing significant damages.

The economic and financial impacts of winter weather on the community will depend on the scale of the event, what is damaged, and how quickly repairs to critical components of the economy can be implemented. The level of preparedness and pre-event planning done by businesses and citizens will also contribute to the overall economic and financial conditions in the aftermath of a winter storm event.

SECTION 15: EARTHQUAKE

Hazard Description	1
Location	2
Extent	4
Historical Occurrences	7
Probability of Future Events	7
Vulnerability and Impact	7
·	

HAZARD DESCRIPTION

An earthquake is the sudden movement of the Earth's surface cause by the release of stress accumulated within or along the edge of the Earth's tectonic plates, volcanic eruption, or by a manmade explosion. The majority of earthquakes occur along faults; however earthquakes can occur within plate interiors. Over geologic time, plates move and plate boundaries change, pushing weaken boundary regions to the interior part of the plates. These areas of weakness within the continents can cause earthquakes in response to stresses that originate at the edges of the plate or in the deeper crust.

Earthquakes' locations are described by their focal depth and geographic position of the epicenter. The focal depth of an earthquake is the depth from the Earth's surface to the region where an earthquake's energy originates (the focus or hypocenter). The epicenter is the point on the Earth's surface directly above the hypocenter. Earthquakes usually occur without warning, with their effects impacting great distances away from the epicenter.

According to the U.S. Geological Society (USGS) Earthquake Hazards Program, an earthquake hazard is anything associated with an earthquake that may influence an individual's normal activities. Table 15-1 describes definition of examples.

Table 15-1. Definitions of Earthquake Hazards¹

HAZARD	DESCRIPTION
Surface Faulting	Displacement that reaches the earth's surface during slip along a fault. Commonly occurs with shallow earthquakes, those with an epicenter less than 20 kilometers.

_

¹ Source: USGS, 2012

HAZARD	DESCRIPTION
Ground Motion (shaking)	The movement of the earth's surface from earthquakes or explosions. Ground motion or shaking is produced by waves that are generated by sudden slip on a fault or sudden pressure at the explosive source and travel through the earth and along its surface.
Landslide	A movement of surface material down a slope.
Liquefaction	A process by which water-saturated sediment temporarily loses strength and acts as a fluid, like when you wiggle your toes in the wet sand near the water at the beach. This effect can be caused by earthquake shaking.
Tectonic Deformation	A change in the original shape of a material due to stress and strain.
Tsunami	A sea wave of local or distant origin that results from large-scale seafloor displacements associated with large earthquakes, major submarine slides, or exploding volcanic islands.
Seiche	The sloshing of a closed body of water from earthquake shaking

LOCATION

Earthquake hazard areas are mapped by the US Geological Survey from lowest hazard to highest hazard areas. Figure 15-1 shows major earthquake hazard areas. An Earthquake Hazard Map, also known as a Percent Peak Ground Accelerations (%PGA) Map. The map shows the %PGA values with a 2% chance of being exceeded over 50 years. %PGA is an earthquake measurement that displays three things: the geographic area affected (all colored areas on the map), the probability of an earthquake of each given level of severity (2% chance in 50 years), and the strength of ground movement (severity) shown as percent of the acceleration force of gravity (%g) (the PGA is indicated by color). The Archer County Planning Area including the NRPC, Holliday ISD, and all participating jurisdictions, is identified in Table 15-1, is located in a low hazard area of 4-8%g peak ground acceleration.

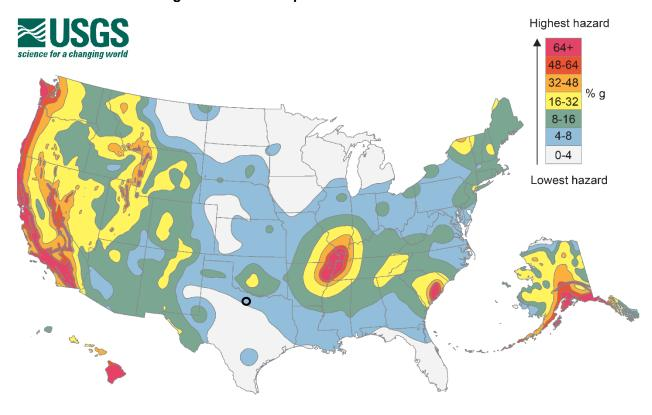


Figure 15-1. U.S. Map of Peak Ground Acceleration

Figure 15-2 maps historic earthquake epicenters across Texas between 1973 and 2012.

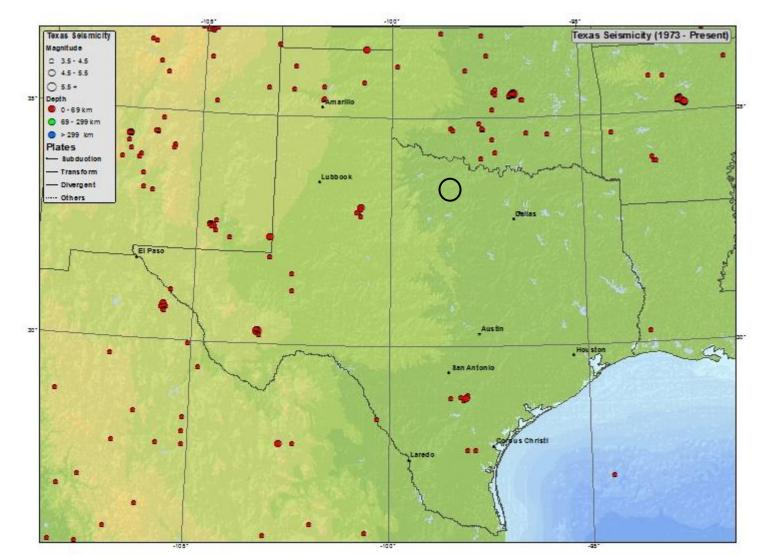


Figure 15-2. Historic Earthquake Epicenters in Texas, 1973-2012

EXTENT

The magnitude, or intensity of an earthquake, is a recorded value of the amplitude of seismic waves. The Richter scale is the most commonly used scale that measures the magnitude of earthquakes. It has no upper limit and is not used to describe damage (Table 15-2).

Table 15-2. Richter Scale

RICHTER MAGNITUDES	EARTHQUAKE EFFECTS
2.5 or LESS	Usually not felt, but can be recorded by seismograph
2.5-5.4	Often felt, but only causes minor damage
5.5-6.0	Slight damage to buildings and other structures
6.1 TO 6.9	May cause a lot of damage in very populated areas
7.0 TO 7.9	Major earthquake; serious damage
8 OR GREATER	Great earthquake; can totally destroy communities near the epicenter

The intensity of an earthquake is expressed by the Modified Mercalli Scale, based on the effects of ground shaking on people, buildings, and natural features, and is location dependent. The Modified Mercalli Scale gives the intensity of the earthquake in values ranging from I to XII. Table 15-3 summarizes earthquake intensity as described by the Modified Mercalli Scale, and provides a comparison between the Richter and Modified Mercalli Intensity Scales.

Table 15-3. Modified Mercalli Intensity (MMI) Scale

SCALE	INTENSITY	DESCRIPTION OF EFFECTS	CORRESPONDING RICHTER MAGNITUDE
1	INSTRUMENTAL	Not Felt except by a very few under especially favorable conditions	
п	FEEBLE	Felt only by a few persons at rest, especially on upper floors of buildings	< 4.2
III	SLIGHT	Felt quite noticeably by persons indoors, especially on upper floors of buildings. Many people do not recognize it as an earthquake. Standing motor cars may rock slightly. Vibrations similar to the passing of a truck. Duration Estimated	
IV	MODERATE	Felt indoors by many, outdoors by few during the day. At night, some awakened. Dishes, windows, doors, disturbed; walls make cracking sound. Sensation like heavy truck striking building. Standing motor cars rocked noticeably.	

SCALE	INTENSITY	DESCRIPTION OF EFFECTS	CORRESPONDING RICHTER MAGNITUDE
V	SLIGHTLY STRONG	Felt by nearly everyone; many awakened. Some dishes, windows broken. Unstable objects overturned. Pendulum clocks may stop.	< 4.8
VI	STRONG	Felt by all, many frightened. Some heavy furniture moved; a few instances of fallen plaster. Damage slight.	< 5.4
VII	VERY STRONG	Damage negligible in buildings of good design and construction; slight to moderate in well-built ordinary structures; considerable damage in poorly built or badly designed structures; some chimneys broken	< 6.1
VIII	DESTRUCTIVE	Damage slight in specially designed structures; considerable damage in ordinary substantial buildings with partial collapse. Damage great in poorly built structures. Fall of chimneys, factory stacks, columns, monuments, walls. Heavy furniture overturned	
IX	RUINOUS	Damage considerable in specially designed structures; well-designed frame structures thrown out of plumb. Damage great in substantial buildings, with partial collapse. Buildings shifted off foundations.	< 6.9
х	DISASTROUS	Some well-built wooden structures destroyed; most masonry and frame structures destroyed with foundations. Rails bent.	< 7.3
XI	VERY DISASTROUS	Few, if any (masonry) structures remain standing. Bridges destroyed. Rails bent greatly.	< 8.1
XII	CATASTROPHIC	Few, if any (masonry) structures remain standing. Bridges destroyed. Rails bent greatly.	> 8.1

Table 15-4 lists the Modified Mercalli Intensity (MMI) with the corresponding Acceleration (%g) (PGA), as well as the perceived shaking and potential damage expected.

Table 15-4. Modified Mercalli Intensity (MMI) and PGA Equivalents

ммі	ACCELERATION (%g) (PGA)	PERCEIVED SHAKING	POTENTIAL DAMAGE
I	<.17	Not Felt	None
II	.17-1.4	Weak	None
III	.17-1.4	Weak	None
IV	1.4-3.9	Light	None
V	3.9-9.2	Moderate	Very Light
VI	9.2-18	Strong	Light
VII	18-34	Very Strong	Moderate

Taking into consideration the possible extent of an earthquake for the area, by reviewing Tables 15-2 through 15-4 in conjunction with previous occurrences as depicted in Figure 15-2, Archer County Planning Area, including the NRPC, Holliday ISD, and all participating jurisdictions, experience on average less than 2.5 Richter Scale or Level IV or instrumental impact based on the Modified Mercalli intensity scale. This is the greatest extent the entire planning area can anticipate in the future.

HISTORICAL OCCURRENCES

According to USGS, and the National Geophysical Data Center (NGDC), there are no "significant" earthquakes on record for the state of Texas and the entire Archer County Planning Area from 2150 B.C. to present. A significant earthquake, as defined by NGDC, is one that has caused at least moderate damage (approximately \$1 million or more), has resulted in 10 or more deaths, has registered as a magnitude 7.5 or greater, has registered as Modified Mercalli Intensity (MMI) Scale X or greater, or generated a tsunami. None of these criteria have been met by any seismic activity known to have impacted the Archer County Planning Area, including the NRPC, Holliday ISD, and all participating jurisdictions.

PROBABILITY OF FUTURE EVENTS

Earthquake Hazard Maps show the distribution of earthquake shaking levels that have a certain probability of occurring over a given period. According to the USGS, the entire Planning Area 5 has a PGA of 0-4%g for earthquakes with a 2-percent probability of occurring within 50 years. Based on historical records, the probability of an earthquake affecting the Archer County Planning Area, including the NRPC, Holliday ISD, and all participating jurisdictions, is unlikely, meaning that an event is probable in the next ten years.

VULNERABILITY AND IMPACT

Little warning is usually associated with earthquakes, and can impact areas a great distance away from the epicenter. The amount of damage depends on the density of population and buildings, and infrastructure construction in the affected area. Some places may be more vulnerable than others

based on soil type, building age, and building codes in the Archer County Planning Area, including the NRPC, Holliday ISD, and all participating jurisdictions.

Table 15-5 includes the critical facilities that would be vulnerable to Earthquake events in each participating jurisdiction:

Table 15-5. Critical Facilities by Jurisdiction

JURISDICTION	CRITICAL FACILITIES
Archer County	None (County Government facilities are located within incorporated jurisdictional boundaries)
City of Holliday	1 Government Facility, 1 Police Station, 1 Fire Station, 1 Water Treatment Facility
Holliday ISD	8 School Facilities (including schools, support facilities, transportation facility, administration), 3 Athletic Fields
Town of Lakeside City	2 Water/Wastewater Treatment Facility, 1 Water Tower, 1 Water Ground Storage Facility, 2 Lift Stations, 1 Government Facility, 1 Generator (located at critical lift station)
Town of Megargel	1 Government Facility, 2 Fire Stations, 1 Evacuation Facility, 2 Water/Wastewater Treatment Facilities
City of Scotland	1 Fire Station, 1 Water Treatment Facility, 1 Government Facility
Town of Windthorst	1 Fire Station, 2 Government Facilities, 1 School, 1 Water Treatment Facility
NRPC	1 Office Building

With no historical events recorded, annualized loss-estimates for earthquakes are not available; neither is a breakdown of potential dollar losses of critical facilities and infrastructure. The potential severity of impact from an earthquake for the entire Archer County Planning Area, including the NRPC, Holliday ISD, and all participating jurisdictions, is classified as limited, meaning that less than 10 percent of infrastructure would be damaged with critical facilities being shut down for less than 24 hours.

SECTION 16: MITIGATION STRATEGY

Mitigation Goals	
Goal 1	
Goal 2	
Goal 3	
Goal 4	
Goal 5	

MITIGATION GOALS

Based on the results of the risk and capability assessments, the Planning Team developed and prioritized the mitigation strategy. At the Mitigation Strategy Workshop in January 2019, Planning Team members refined the Plan's mitigation strategy. The following goals and objectives were identified.

Goal 1

Protect public health and safety.

OBJECTIVE 1.1

Advise the public about health and safety precautions to guard against injury and loss of life from hazards.

OBJECTIVE 1.2

Maximize utilization of the latest technology to provide adequate warning, communication, and mitigation of hazard events.

OBJECTIVE 1.3

Reduce the danger to, and enhance protection of, high risk areas during hazard events.

OBJECTIVE 1.4

Protect critical facilities and services.

Goal 2

Build and support local capacity and commitment to continuously become less vulnerable to hazards.

OBJECTIVE 2.1

Build and support local partnerships to continuously become less vulnerable to hazards.

OBJECTIVE 2.2

Build a cadre of committed volunteers to safeguard the community before, during, and after a disaster.



OBJECTIVE 2.3

Build hazard mitigation concerns into planning and budgeting processes.

Goal 3

Increase public understanding, support, and demand for hazard mitigation.

OBJECTIVE 3.1

Heighten public awareness regarding the full range of natural and man-made hazards the public may face.

OBJECTIVE 3.2

Educate the public on actions they can take to prevent or reduce the loss of life or property from all hazards and increase individual efforts to respond to potential hazards.

OBJECTIVE 3.3

Publicize and encourage the adoption of appropriate hazard mitigation measures.

Goal 4

Protect new and existing properties.

OBJECTIVE 4.1

Reduce repetitive losses to the National Flood Insurance Program (NFIP).

OBJECTIVE 4.2

Use the most cost-effective approach to protect existing buildings and public infrastructure from hazards.

OBJECTIVE 4.3

Enact and enforce regulatory measures to ensure that future development will not put people in harm's way or increase threats to existing properties.

Goal 5

Maximize the resources for investment in hazard mitigation.

OBJECTIVE 5.1

Maximize the use of outside sources of funding.

OBJECTIVE 5.2

Maximize participation of property owners in protecting their properties.

OBJECTIVE 5.3

Maximize insurance coverage to provide financial protection against hazard events.

OBJECTIVE 5.4

Prioritize mitigation projects, based on cost-effectiveness and sites facing the greatest threat to life, health, and property.

SECTION 17: MITIGATION ACTIONS

SUMMARY

Summary	1
Archer County – County-Wide Actions	3
Archer County	7
City of Holliday	19
Holliday ISD	24
Town of Lakeside City	31
Town of Megargel	99
City of Scotland	110
Town of Windthorst	126
Nortex Regional Planning Commission	130

As discussed in Section 2, at the mitigation workshop the planning team and stakeholders met to develop mitigation actions for each of the natural hazards included in the Plan. Each of the actions in this section were prioritized based on FEMA's Social, Technical, Administrative, Political, Legal, Economic, and Environmental (STAPLEE) criteria necessary for the implementation of each action.

As part of the economic evaluation of the STAPLEE analysis, jurisdictions analyzed each action in terms of the overall costs, measuring whether the potential benefit to be gained from the action outweighed costs associated with it. As a result of this exercise, priority was assigned to each mitigation action by marking them as High (H), Moderate (M), or Low (L). An action that is ranked as "High" indicates that the action will be implemented as soon as funding is received. A "Moderate" action is one that may not be implemented right away depending on the cost and number of citizens served by the action. Actions ranked as "Low" indicate that they will not be implemented without first seeking grant funding and after "High" and "Moderate" actions have been completed.

All mitigation actions created by Planning Team members are presented in this section in the form of Mitigation Action Worksheets. More than one hazard is sometimes listed for an action, if appropriate. Actions presented in this section represent a comprehensive range of mitigation actions per current State and FEMA Guidelines, including two actions, per hazard, and of two different types for each participating jurisdiction. The term county-wide refers to Archer County and all participating jurisdictions.

Table 17-1. Archer County Mitigation Action Matrix

TYPE OF ACTION Action #1 – Plans/Regulations (Blue) Action #2 – Education/Awareness (Red) Action #3 – Natural Resources (Green) Action #5 – Preparedness/Response (Black)

Jurisdiction	Drought	Extreme Heat	Hail	Lightning	Thunderstorm Wind	Tornado	Wildfire	Dam Failure	Flood	Winter Storm	Earthquake
Archer County	XX	XX	XX	XX	XXX	XXX	XXX	XXX	XXX	XX	XX
City of Holliday	XX	XX	XX	XX	XX	XX	XX	-	XX	XX	XX
Holliday ISD	XX	XX	XX	XX	XXX	XXX	XX	-	XX	XX	XX
Town of Lakeside City	XXXX	XXXX	XXX	XXX	XXX	XXX	XXXX	-	XXXX	XXX	XXX
Town of Megargel	XX	XX	XX	XX	XX	XX	XXX	-	XX	XX	XX
City of Scotland	XX	XX	XX	XX	XX	XX	XXX	-	XX	XX	XX
Town of Windthorst	XX	XX	XX	XX	XX	XX	XX	-	XX	XX	XX
NRPC	XX	XX	XX	XX	XX	XX	XX	-	XX	XX	XX

ARCHER COUNTY - COUNTY-WIDE ACTIONS

	Archer County-Wide – Action #1
Proposed Action:	Implement education and awareness program utilizing media, social media, bulletins, flyers, etc. to educate citizens of hazards that can threaten the area and mitigation measures to reduce injuries, fatalities, and property damages.
BACKGROUND INFORMATION	
Jurisdiction/Location:	County-wide – including all participating jurisdictions
Risk Reduction Benefit (Current Cost/Losses Avoided):	Promote hazard awareness and protect citizens from potential injuries and damages.
Type of Action (Local Plans and Regulations, Structure and Infrastructure projects, Natural System Protection, or Education and Awareness)	

MITIGATION ACTION DETAILS	
Hazard(s) Addressed:	Dam Failure (Archer County only), Drought, Earthquake, Extreme Heat, Flood, Hail, Lightning, Thunderstorm Wind, Tornado, Wildfire, Winter Storm
Effect on New/Existing Buildings:	N/A
Priority (High, Moderate, Low):	High
Estimated Cost:	\$10,000
Potential Funding Sources:	Local Funds (staff time), State and Federal Grants
Lead Agency/Department Responsible:	County and Local Emergency Managers
Implementation Schedule:	Within 24 months of plan adoption
Incorporation into Existing Plans:	N/A

COMMENTS			

	Archer County-Wide – Action #2
Proposed Action:	Acquire and install generator with hard wired quick connections at all critical facilities.
BACKGROUND INFORMATION	
Jurisdiction/Location:	County-wide critical facilities – including all participating jurisdictions
Risk Reduction Benefit (Current Cost/Losses Avoided):	Provide power for critical facilities during power outages and ensure continuity of critical services.
Type of Action (Local Plans and Regulations, Structure and Infrastructure projects, Natural System Protection, or Education and Awareness)	Structure and Infrastructure

MITIGATION ACTION DETAILS	
Hazard(s) Addressed:	Dam Failure (Archer County only), Earthquake, Extreme Heat, Flood, Hail, Lightning, Thunderstorm Wind, Tornado, Wildfire, Winter Storm
Effect on New/Existing Buildings:	N/A
Priority (High, Moderate, Low):	High
Estimated Cost:	\$1,000,000
Potential Funding Sources:	Local Funds, State and Federal Grants
Lead Agency/Department Responsible:	County Public Works / City Engineer / City Administrator
Implementation Schedule:	Within 12-24 months of plan adoption
Incorporation into Existing Plans:	Emergency Management Plan (applicable jurisdictions)

COMMENTS		

	Archer County-Wide – Action #3
Proposed Action:	Upgrade critical facilities to include drought mitigation measures protection such as drought tolerant landscaping, installation of a sprinkler system with regular watering schedule.
BACKGROUND INFORMATION	•
Jurisdiction/Location:	County-wide critical facilities – including all participating jurisdictions
Risk Reduction Benefit (Current Cost/Losses Avoided):	Reduce damages at critical facilities.
Type of Action (Local Plans and Regulations, Structure and Infrastructure projects, Natural System Protection, or Education and Awareness)	

MITIGATION ACTION DETAILS	
Hazard(s) Addressed:	Drought
Effect on New/Existing Buildings:	Reduce risk to existing and future structures
Priority (High, Moderate, Low):	Moderate
Estimated Cost:	\$100,000
Potential Funding Sources:	Local Funds, State and Federal Grants
Lead Agency/Department Responsible:	County Public Works / City Engineer / City Administrator
Implementation Schedule:	Within 12-24 months of plan adoption
Incorporation into Existing Plans: Capital Improvement Plan (applicable juris	

COMMENTS		

	Archer County-Wide – Action #4
Proposed Action:	Harden / retrofit critical facilities to hazard-resistant levels.
BACKGROUND INFORMATION	
Jurisdiction/Location:	County-wide critical facilities – including all participating jurisdictions
Risk Reduction Benefit (Current Cost/Losses Avoided):	Reduce damages at critical facilities; Ensure continuity of critical services during and after event; reduce risk of injury to emergency and critical personnel.
Type of Action (Local Plans and Regulations, Structure and Infrastructure projects, Natural System Protection, or Education and Awareness)	

MITIGATION ACTION DETAILS		
Hazard(s) Addressed:	Dam Failure (Archer County only), Earthquake, Extreme Heat, Flood, Hail, Lightning, Thunderstorm Wind, Tornado, Wildfire, Winter Storm	
Effect on New/Existing Buildings:	Reduce risk to existing structures	
Priority (High, Moderate, Low):	High	
Estimated Cost:	\$1,000,000	
Potential Funding Sources:	Local Funds, State and Federal Grants	
Lead Agency/Department Responsible:	County Public Works / City Engineer / City Administrator	
Implementation Schedule:	Within 12-24 months of plan adoption	
Incorporation into Existing Plans:	Emergency Management Plan, Capital Improvement Plan (applicable jurisdictions)	

COMMENTS			

ARCHER COUNTY

Proposed Action:	Archer County – Action #1 Acquire and distribute NOAA weather radios.
BACKGROUND INFORMATION Jurisdiction/Location:	Community critical facilities
Risk Reduction Benefit (Current Cost/Losses Avoided):	Reduce risk to citizens through improved communications and early warning.
Type of Action (Local Plans and Regulations, Structure and Infrastructure projects, Natural System Protection, or Education and Awareness)	

MITIGATION ACTION DETAILS	
Hazard(s) Addressed:	Dam Failure, Earthquake, Extreme Heat, Flood, Hail, Lightning, Thunderstorm Wind, Tornado, Wildfire, Winter Storm
Effect on New/Existing Buildings:	N/A
Priority (High, Moderate, Low):	Moderate
Estimated Cost:	\$50,000
Potential Funding Sources:	Local Funds, State and Federal Grants
Lead Agency/Department Responsible:	County Emergency Manager
Implementation Schedule:	Within 24 months of plan adoption
Incorporation into Existing Plans:	Emergency Management Plan

COMMENTS		

	Archer County – Action #2
Proposed Action:	Acquire and install generators with hard wired quick connections at all critical facilities.
BACKGROUND INFORMATION	
Jurisdiction/Location:	Community critical facilities
Risk Reduction Benefit (Current Cost/Losses Avoided):	Provide power for critical facilities during power outages and ensure continuity of critical services
Type of Action (Local Plans and Regulations, Structure and Infrastructure projects, Natural System Protection, or Education and Awareness)	

MITIGATION ACTION DETAILS			
Hazard(s) Addressed:	Dam Failure, Earthquake, Extreme Heat, Flood, Hail, Lightning, Thunderstorm Wind, Tornado, Wildfire, Winter Storm		
Effect on New/Existing Buildings:	N/A		
Priority (High, Moderate, Low):	High		
Estimated Cost:	\$500,000		
Potential Funding Sources:	Local Funds, State and Federal Grants		
Lead Agency/Department Responsible:	County Emergency Manager		
Implementation Schedule:	Within 12-24 months of plan adoption		
Incorporation into Existing Plans:	Emergency Management Plan		

COMMENTS			

	Archer County – Action #3	
Proposed Action:	Adopt on-site retention basin program in conjunct with development to address excessive stormwa firefighting water source.	
BACKGROUND INFORMATION		
Jurisdiction/Location:	Community-wide	
Risk Reduction Benefit (Current Cost/Losses Avoided):	Requiring developers to implement on-site retention basin for new developments will prevent downstream impacts, reduce impacts to floodplain and provide additional potential water sources for firefighting uses.	
Type of Action (Local Plans and Regulations, Structure and Infrastructure projects, Natural System Protection, or Education and Awareness)	, and the second	

MITIGATION ACTION DETAILS				
Hazard(s) Addressed:	Dam Failure, Flood, Wildfire			
Effect on New/Existing Buildings:	Reduce risk to new and existing structures and infrastructure			
Priority (High, Moderate, Low):	High			
Estimated Cost:	\$5,000			
Potential Funding Sources:	Local Funds (staff time)			
Lead Agency/Department Responsible:	Public Works			
Implementation Schedule:	Within 12 months of plan adoption			
Incorporation into Existing Plans:	Local Ordinances			

COMMENTS			

	Archer County – Action #4
Proposed Action:	Require "safe rooms" to be added when constructing new schools, daycares, rest homes and critical care facilities.
BACKGROUND INFORMATION	
Jurisdiction/Location:	Community-wide
Risk Reduction Benefit (Current Cost/Losses Avoided):	Reduce risk to citizens by providing shelter in new critical facilities during extreme weather events.
Type of Action (Local Plans and Regulations, Structure and Infrastructure projects, Natural System Protection, or Education and Awareness)	, and the second

MITIGATION ACTION DETAILS	
Hazard(s) Addressed:	Tornado, Thunderstorm Wind
Effect on New/Existing Buildings:	N/A
Priority (High, Moderate, Low):	Moderate
Estimated Cost:	\$5,000
Potential Funding Sources:	Local Funds (staff time)
Lead Agency/Department Responsible:	County Emergency Manager
Implementation Schedule:	Within 24 months of plan adoption
Incorporation into Existing Plans:	N/A

COMMENTS		

	Archer County – Action #5
Proposed Action:	Build safe room shelters at manufactured home parks so that all park residents can reach shelter in less than five minutes.
BACKGROUND INFORMATION	
Jurisdiction/Location:	Community manufactured home parks
Risk Reduction Benefit (Current Cost/Losses Avoided):	Reduce risk to citizens by providing shelter in high risk areas during extreme weather events.
Type of Action (Local Plans and Regulations, Structure and Infrastructure projects, Natural System Protection, or Education and Awareness)	

MITIGATION ACTION DETAILS	
Hazard(s) Addressed:	Tornado, Thunderstorm Wind
Effect on New/Existing Buildings:	N/A
Priority (High, Moderate, Low):	Low
Estimated Cost:	\$500,000
Potential Funding Sources:	Local Funds, State and Federal Grants
Lead Agency/Department Responsible:	County Emergency Manager
Implementation Schedule:	Within 48 months of plan adoption
Incorporation into Existing Plans:	Emergency Management Plan; Capital Improvement Plan

COMMENTS		

Proposed Action:	Archer County – Action #6 Evaluate access and road conditions for response vehicles. Develop and implement options to improve access and/or add redundant access routes in high risk areas.
BACKGROUND INFORMATION	
Jurisdiction/Location:	Community-wide
Risk Reduction Benefit (Current Cost/Losses Avoided):	Reduce risk and spread of wildfires through maintained and redundant access routes in high risk areas; Improve response time for emergency services; Reduce risk of injury or damages; Provide additional ingress/egress routes through high risk areas to prevent loss of life and avoid rescue efforts.
Type of Action (Local Plans and Regulations, Structure and Infrastructure projects, Natural System Protection, or Education and Awareness)	Structure and Infrastructure

MITIGATION ACTION DETAILS			
Hazard(s) Addressed:	Wildfire, Flood		
Effect on New/Existing Buildings:	Reduce risk to new or existing structures and infrastructure		
Priority (High, Moderate, Low):	Moderate		
Estimated Cost:	\$500,000		
Potential Funding Sources:	Local Funds, State and Federal Grants		
Lead Agency/Department Responsible:	County Emergency Manager		
Implementation Schedule:	Within 24 months of plan adoption		
Incorporation into Existing Plans:	CWPP, Capital Improvement Plan		

COMMENTS			

	Archer County – Action #7
Proposed Action:	Adopt and implement a program for clearing debris from bridges, drains and culverts.
BACKGROUND INFORMATION	
Jurisdiction/Location:	Community-wide
Risk Reduction Benefit (Current Cost/Losses Avoided):	Reduce damages caused by flooding by maintaining or restoring drainage capacity.
Type of Action (Local Plans and Regulations, Structure and Infrastructure projects, Natural System Protection, or Education and Awareness)	

MITIGATION ACTION DETAILS		
Hazard(s) Addressed:	Flood	
Effect on New/Existing Buildings:	Reduce risk to new and existing structures and infrastructure	
Priority (High, Moderate, Low):	Moderate	
Estimated Cost:	\$50,000 (annually)	
Potential Funding Sources:	Local Funds, State and Federal Grants	
Lead Agency/Department Responsible:	Local Floodplain Administrator	
Implementation Schedule:	Within 24 months of plan adoption	
Incorporation into Existing Plans:	Local Ordinances	

COMMENTS		

		Archer County – Action #8			
	Proposed Action:	Upgrade undersized stormwater drains and culverts.			
l	BACKGROUND INFORMATION				
	Jurisdiction/Location:	Community-wide drainage system			
	Risk Reduction Benefit (Current Cost/Losses Avoided):	Reduce risk of flood damages through improved drainage capacity; Reduce risk of injuries to citizens; Reduce burden on emergency services during and after a flood event.			
	Type of Action (Local Plans and Regulations, Structure and Infrastructure projects, Natural System Protection, or Education and Awareness)				

MITIGATION ACTION DETAILS			
Hazard(s) Addressed:	Flood		
Effect on New/Existing Buildings:	Reduce risk to new and existing structures and infrastructure		
Priority (High, Moderate, Low):	Moderate		
Estimated Cost:	\$3,000,000		
Potential Funding Sources:	Local Funds, State and Federal Grants		
Lead Agency/Department Responsible:	Public Works		
Implementation Schedule: Within 24 months of plan adoption			
Incorporation into Existing Plans: Floodplain Management Plan, Drainage Plan			

COMMENTS	

	Archer County – Action #9			
Proposed Action:	Conduct public education program on fire risks and wildland fire mitigation, with the assistance of the Texas Forest Service.			
BACKGROUND INFORMATION	BACKGROUND INFORMATION			
Jurisdiction/Location:	Community-wide			
Risk Reduction Benefit (Current Cost/Losses Avoided):	Reduce risk and spread of wildfires through education and awareness programs; Reduce risk of damages and injuries.			
Type of Action (Local Plans and Regulations, Structure and Infrastructure projects, Natural System Protection, or Education and Awareness)				

MITIGATION ACTION DETAILS		
Hazard(s) Addressed:	Wildfire	
Effect on New/Existing Buildings:	N/A	
Priority (High, Moderate, Low):	High	
Estimated Cost:	\$10,000	
Potential Funding Sources:	Local Funds, State and Federal Grants	
Lead Agency/Department Responsible:	County Emergency Manager	
Implementation Schedule:	Within 12 months of plan adoption	
Incorporation into Existing Plans:	CWPP	

COMMENTS			

	Archer County – Action #10		
Proposed Action:	Install fire danger rating / burn ban signs.		
BACKGROUND INFORMATION			
Jurisdiction/Location:	Community-wide		
Risk Reduction Benefit (Current Cost/Losses Avoided):	Reduce risk and spread of wildfires through education and awareness programs; Reduce risk of damages and injuries.		
Type of Action (Local Plans and Regulations, Structure and Infrastructure projects, Natural System Protection, or Education and Awareness)			
MITIGATION ACTION DETAILS			
Hazard(s) Addressed:	Wildfire		
Effect on New/Existing Buildings:	N/A		
Priority (High, Moderate, Low):	High		
Estimated Cost:	\$5,000		
Potential Funding Sources:	Local Funds, State and Federal Grants		
Lead Agency/Department Responsible:	Public Works		
Implementation Schedule:	Within 12 months of plan adoption		
Incorporation into Existing Plans:	CWPP		
COMMENTS			

COMMENTS			

	Archer County – Action #11
Proposed Action:	Install warning signs at hazardous bridges and roadways subject to ice.
BACKGROUND INFORMATION	
Jurisdiction/Location:	Community-wide
Risk Reduction Benefit (Current Cost/Losses Avoided):	Reduce risk of damages and injuries on roadways and bridges during winter storm events through education and awareness programs; Reduce demand on emergency response during winter storms.
Type of Action (Local Plans and Regulations, Structure and Infrastructure projects, Natural System Protection, or Education and Awareness)	

MITIGATION ACTION DETAILS		
Hazard(s) Addressed:	Winter Storm	
Effect on New/Existing Buildings:	N/A	
Priority (High, Moderate, Low):	High	
Estimated Cost:	\$10,000	
Potential Funding Sources:	Local Funds, State and Federal Grants	
Lead Agency/Department Responsible:	Public Works	
Implementation Schedule:	Within 12 months of plan adoption	
Incorporation into Existing Plans:	N/A	

COMMENTS		

	Archer County – Action #12			
Proposed Action:	Educate citizens on mitigation measures to prevent frozen pipes; Educate homeowners on carbon monoxide monitors / alarms.			
BACKGROUND INFORMATION	PRMATION			
Jurisdiction/Location:	Community-wide			
Risk Reduction Benefit (Current Cost/Losses Avoided):	Reduce risk of damages and injuries through mitigation education and awareness.			
Type of Action (Local Plans and Regulations, Structure and Infrastructure projects, Natural System Protection, or Education and Awareness)				

MITIGATION ACTION DETAILS	
Hazard(s) Addressed:	Winter Storm
Effect on New/Existing Buildings:	N/A
Priority (High, Moderate, Low):	Moderate
Estimated Cost:	\$5,000
Potential Funding Sources:	Local Funds, State and Federal Grants
Lead Agency/Department Responsible:	County Emergency Manager
Implementation Schedule:	Within 24-36 months of plan adoption
Incorporation into Existing Plans:	N/A

CITY OF HOLLIDAY

	City of Holliday – Action #1
Proposed Action:	Implement education and awareness program utilizing media, social media, bulletins, flyers, etc. to educate citizens of hazards that can threaten the area and mitigation measures to reduce injuries, fatalities, and property damages.
BACKGROUND INFORMATION	
Jurisdiction/Location:	Community-wide
Risk Reduction Benefit (Current Cost/Losses Avoided):	Promote hazard awareness and protect citizens from potential injuries and damages.
Type of Action (Local Plans and Regulations, Structure and Infrastructure projects, Natural System Protection, or Education and Awareness)	

MITIGATION ACTION DETAILS		
Hazard(s) Addressed:	Drought, Earthquake, Extreme Heat, Flood, Hail, Lightning, Thunderstorm Wind, Tornado, Wildfire, Winter Storm	
Effect on New/Existing Buildings:	N/A	
Priority (High, Moderate, Low):	High	
Estimated Cost:	\$5,000	
Potential Funding Sources:	Local Funds (staff time), State and Federal Grants	
Lead Agency/Department Responsible:	Emergency Manger	
Implementation Schedule:	Within 12 months of plan adoption	
Incorporation into Existing Plans:	N/A	

COMMENTS			

	City of Holliday – Action #2
Proposed Action:	Acquire and distribute NOAA weather radios.
BACKGROUND INFORMATION	
Jurisdiction/Location:	Community critical facilities
Risk Reduction Benefit (Current Cost/Losses Avoided):	Reduce risk to citizens through improved communications and early warning.
Type of Action (Local Plans and Regulations, Structure and Infrastructure projects, Natural System Protection, or Education and Awareness)	

MITIGATION ACTION DETAILS		
Hazard(s) Addressed:	Earthquake, Extreme Heat, Flood, Hail, Lightning, Thunderstorm Wind, Tornado, Wildfire, Winter Storm	
Effect on New/Existing Buildings:	N/A	
Priority (High, Moderate, Low):	Moderate	
Estimated Cost:	\$50,000	
Potential Funding Sources:	Local Funds, State and Federal Grants	
Lead Agency/Department Responsible:	Emergency Manager	
Implementation Schedule:	Within 24 months of plan adoption	
Incorporation into Existing Plans:	N/A	

COMMENTS			

	City of Holliday – Action #3
Proposed Action:	Acquire and install generator with hard wired quick connections at all critical facilities.
BACKGROUND INFORMATION	•
Jurisdiction/Location:	Community critical facilities
Risk Reduction Benefit (Curro Cost/Losses Avoided):	Provide power for critical facilities during power outages and ensure continuity of critical services.
Type of Action (Local Plans a Regulations, Structure and Infrastructure projects, Natural System Protection, Education and Awareness)	ıre

MITIGATION ACTION DETAILS		
Hazard(s) Addressed:	Earthquake, Extreme Heat, Flood, Hail, Lightning, Thunderstorm Wind, Tornado, Wildfire, Winter Storm	
Effect on New/Existing Buildings:	N/A	
Priority (High, Moderate, Low):	High	
Estimated Cost:	\$1,000,000	
Potential Funding Sources:	Local Funds, State and Federal Grants	
Lead Agency/Department Responsible:	Emergency Manager	
Implementation Schedule:	Within 12-24 months of plan adoption	
Incorporation into Existing Plans:	N/A	

COMMENTS			

	City of Holliday – Action #4
Proposed Action:	Obtain certification in the National Weather Service StormReady Program.
BACKGROUND INFORMATION	
Jurisdiction/Location:	Community critical facilities
Risk Reduction Benefit (Current Cost/Losses Avoided):	Reduce risk to citizens by educating the public on how to prepare for hazards and disasters.
Type of Action (Local Plans and Regulations, Structure and Infrastructure projects, Natural System Protection, or Education and Awareness)	

MITIGATION ACTION DETAILS		
Hazard(s) Addressed:	Flood, Thunderstorm Wind, Winter Storm, Tornado, Hail	
Effect on New/Existing Buildings:	N/A	
Priority (High, Moderate, Low):	Moderate	
Estimated Cost:	\$10,000	
Potential Funding Sources:	Local Funds (staff time), State and Federal Grants	
Lead Agency/Department Responsible:	Emergency Manager	
Implementation Schedule:	Within 24 months of plan adoption	
Incorporation into Existing Plans:	N/A	

COMMENTS			

	City of Holliday – Action #5
Proposed Action:	Equip sewer manholes with watertight covers and inflow guards.
BACKGROUND INFORMATION	
Jurisdiction/Location:	Community-wide
Risk Reduction Benefit (Current Cost/Losses Avoided):	Reduce risk of flood water contamination; Reduce risk of surface water infiltration and sewage backup; Ensure continuity of critical services
Type of Action (Local Plans and Regulations, Structure and Infrastructure projects, Natural System Protection, or Education and Awareness)	

MITIGATION ACTION DETAILS		
Hazard(s) Addressed:	Flood	
Effect on New/Existing Buildings:	Reduce risk to new and existing structures and infrastructure	
Priority (High, Moderate, Low):	High	
Estimated Cost:	\$100,000	
Potential Funding Sources:	Local Funds, State and Federal Grants	
Lead Agency/Department Responsible:	Local Floodplain Administrator	
Implementation Schedule:	Within 12 months of plan adoption	
Incorporation into Existing Plans:	Wastewater Management Plan	

COMMENTS		

HOLLIDAY ISD

Proposed Action:	Holliday ISD – Action #1 Implement education and awareness program utilizing classrooms, social media, bulletins, flyers, etc. to educate students, parents and area residents of hazards that can threaten the area and mitigation measures to reduce injuries, fatalities, and property damages.
BACKGROUND INFORMATION	
Jurisdiction/Location:	Throughout Holliday ISD
Risk Reduction Benefit (Current Cost/Losses Avoided):	Promote hazard awareness and protect students, parents, and citizens from potential injuries and damages.
Type of Action (Local Plans and Regulations, Structure and Infrastructure projects, Natural System Protection, or Education and Awareness)	

MITIGATION ACTION DETAILS		
Hazard(s) Addressed:	Drought, Earthquake, Extreme Heat, Flood, Hail, Lightning, Thunderstorm Wind, Tornado, Wildfire, Winter Storm	
Effect on New/Existing Buildings:	N/A	
Priority (High, Moderate, Low):	High	
Estimated Cost:	\$1,000 (staff time)	
Potential Funding Sources:	Local Funds (staff time)	
Lead Agency/Department Responsible:	Holliday ISD Administrators	
Implementation Schedule:	Within 12 months of plan adoption	
Incorporation into Existing Plans:	N/A	

COMMENTS			

	Holliday ISD – Action #2
Proposed Action:	Acquire and distribute NOAA weather radios to all campus locations and administrative office locations.
BACKGROUND INFORMATION	
Jurisdiction/Location:	Holliday ISD campus locations and administrative office locations
Risk Reduction Benefit (Current Cost/Losses Avoided):	Reduce risk to students and faculty through improved communications and early warning.
Type of Action (Local Plans and Regulations, Structure and Infrastructure projects, Natural System Protection, or Education and Awareness)	

MITIGATION ACTION DETAILS	
Hazard(s) Addressed:	Earthquake, Extreme Heat, Flood, Hail, Lightning, Thunderstorm Wind, Tornado, Wildfire, Winter Storm
Effect on New/Existing Buildings:	N/A
Priority (High, Moderate, Low):	Moderate
Estimated Cost:	\$25,000
Potential Funding Sources:	Local Funds, State and Federal Grants
Lead Agency/Department Responsible:	Holliday ISD Administration
Implementation Schedule:	Within 24 months of plan adoption
Incorporation into Existing Plans:	Emergency Operations Plan

COMMENTS	

	Holliday ISD - Action #3
Proposed Action:	Acquire and install generators with hard wired quick connections at all campus locations.
BACKGROUND INFORMATION	
Jurisdiction/Location:	Holliday ISD campus locations
Risk Reduction Benefit (Current Cost/Losses Avoided):	Provide power for school facilities during power outages and ensure safety of students and continuity of critical services.
Type of Action (Local Plans and Regulations, Structure and Infrastructure projects, Natural System Protection, or Education and Awareness)	

MITIGATION ACTION DETAILS		
Hazard(s) Addressed:	Earthquake, Extreme Heat, Flood, Hail, Lightning, Thunderstorm Wind, Tornado, Wildfire, Winter Storm	
Effect on New/Existing Buildings:	N/A	
Priority (High, Moderate, Low):	High	
Estimated Cost:	\$1,000,000	
Potential Funding Sources:	Local Funds, State and Federal Grants	
Lead Agency/Department Responsible:	Holliday ISD Administration	
Implementation Schedule:	Within 12-24 months of plan adoption	
Incorporation into Existing Plans:	Capital Improvement Plan	

COMMENTS	

	Holliday ISD – Action #4
Proposed Action:	Obtain certification in the National Weather Service StormReady Program.
BACKGROUND INFORMATION	
Jurisdiction/Location:	Holliday ISD
Risk Reduction Benefit (Current Cost/Losses Avoided):	Reduce risk to students and faculty by educating the student population on how to prepare for hazards and disasters.
Type of Action (Local Plans and Regulations, Structure and Infrastructure projects, Natural System Protection, or Education and Awareness)	

MITIGATION ACTION DETAILS		
Hazard(s) Addressed:	Flood, Thunderstorm Wind, Winter Storm, Tornado, Hail	
Effect on New/Existing Buildings:	N/A	
Priority (High, Moderate, Low):	Moderate	
Estimated Cost:	\$5,000	
Potential Funding Sources:	Local Funds (staff time), State and Federal Grants	
Lead Agency/Department Responsible: Holliday ISD Administration		
Implementation Schedule: Within 24 months of plan adoption		
Incorporation into Existing Plans: Emergency Management Plan		

COMMENTS			

	Holliday ISD – Action #5
Proposed Action:	Conduct public education program on fire risks and wildland fire mitigation, with the assistance of the Texas Forest Service.
BACKGROUND INFORMATION	
Jurisdiction/Location:	Holliday ISD
Risk Reduction Benefit (Current Cost/Losses Avoided):	Reduce risk and spread of wildfires through education and awareness programs; Reduce risk of damages and injuries.
Type of Action (Local Plans and Regulations, Structure and Infrastructure projects, Natural System Protection, or Education and Awareness)	

MITIGATION ACTION DETAILS		
Hazard(s) Addressed:	Wildfire	
Effect on New/Existing Buildings:	N/A	
Priority (High, Moderate, Low):	High	
Estimated Cost:	\$3,000	
Potential Funding Sources:	Local Funds (staff time), State and Federal Grants	
Lead Agency/Department Responsible:	Holliday ISD Administration	
Implementation Schedule:	Within 12 months of plan adoption	
Incorporation into Existing Plans:	N/A	

COMMENTS		

	Holliday ISD – Action #6	
Proposed Action:	Upgrade ISD campuses to include drought mitigameasures such as greywater reuse systems, drought tolerant landscaping.	
BACKGROUND INFORMATION		
Jurisdiction/Location:	Holliday ISD campuses	
Risk Reduction Benefit (Current Cost/Losses Avoided):	Reduce water usage at school campuses; reduce water costs (greywater reuse).	
Type of Action (Local Plans and Regulations, Structure and Infrastructure projects, Natural System Protection, or Education and Awareness)		

MITIGATION ACTION DETAILS		
Hazard(s) Addressed:	Drought	
Effect on New/Existing Buildings:	N/A	
Priority (High, Moderate, Low):	Low	
Estimated Cost:	\$100,000	
Potential Funding Sources:	Local Funds, State and Federal Grants	
Lead Agency/Department Responsible:	Holliday ISD Administration	
Implementation Schedule:	Within 12-24 months of plan adoption	
Incorporation into Existing Plans:	Maintenance Plan	

ı	COMMENTS			
ı				
ı				
ı				

	Holliday ISD – Action #7	
Proposed Action:	Require "safe rooms" to be added when construct new schools.	
BACKGROUND INFORMATION		
Jurisdiction/Location:	Holliday ISD	
Risk Reduction Benefit (Current Cost/Losses Avoided):	Reduce risk to students and faculty by providing shelter in new school sites during extreme weather events.	
Type of Action (Local Plans and Regulations, Structure and Infrastructure projects, Natural System Protection, or Education and Awareness)	Ğ	

MITIGATION ACTION DETAILS	
Hazard(s) Addressed:	Tornado, Thunderstorm Wind
Effect on New/Existing Buildings:	N/A
Priority (High, Moderate, Low):	Moderate
Estimated Cost:	\$5,000
Potential Funding Sources:	Local Funds (staff time)
Lead Agency/Department Responsible:	Holliday ISD Administration
Implementation Schedule:	Within 24 months of plan adoption
Incorporation into Existing Plans:	N/A

COMMENTS		

TOWN OF LAKESIDE CITY

	Town of Lakeside City – Action #1
Proposed Action:	Implement education and awareness program utilizing media, social media, bulletins, flyers, etc. to educate citizens of hazards that can threaten the area and mitigation measures to reduce injuries, fatalities, and property damages.
BACKGROUND INFORMATION	
Jurisdiction/Location:	Community-wide
Risk Reduction Benefit (Current Cost/Losses Avoided):	Promote hazard awareness and protect citizens from potential injuries and damages.
Type of Action (Local Plans and Regulations, Structure and Infrastructure projects, Natural System Protection, or Education and Awareness)	

MITIGATION ACTION DETAILS	
Hazard(s) Addressed:	Drought, Earthquake, Extreme Heat, Flood, Hail, Lightning, Thunderstorm Wind, Tornado, Wildfire, Winter Storm
Effect on New/Existing Buildings:	N/A
Priority (High, Moderate, Low):	High
Estimated Cost:	\$5,000
Potential Funding Sources:	Local Funds (staff time), State and Federal Grants
Lead Agency/Department Responsible:	Emergency Manager
Implementation Schedule:	Within 12 months of plan adoption
Incorporation into Existing Plans:	N/A

COMMENTS			

	Town of Lakeside City – Action #2
Proposed Action:	Acquire and distribute NOAA weather radios.
BACKGROUND INFORMATION	
Jurisdiction/Location:	Community critical facilities
Risk Reduction Benefit (Current Cost/Losses Avoided):	Reduce risk to citizens through improved communications and early warning.
Type of Action (Local Plans and Regulations, Structure and Infrastructure projects, Natural System Protection, or Education and Awareness)	

MITIGATION ACTION DETAILS	
Hazard(s) Addressed:	Earthquake, Extreme Heat, Flood, Hail, Lightning, Thunderstorm Wind, Tornado, Wildfire, Winter Storm
Effect on New/Existing Buildings:	N/A
Priority (High, Moderate, Low):	Moderate
Estimated Cost:	\$50,000
Potential Funding Sources:	Local Funds, State and Federal Grants
Lead Agency/Department Responsible:	Emergency Manager
Implementation Schedule:	Within 24 months of plan adoption
Incorporation into Existing Plans:	Emergency Management Plan

COMMENTS			

	Town of Lakeside City – Action #3
Proposed Action:	Acquire and install generators with hard wired quick connections at all critical facilities.
BACKGROUND INFORMATION	
Jurisdiction/Location:	Community critical facilities
Risk Reduction Benefit (Current Cost/Losses Avoided):	Provide power for critical facilities during power outages and ensure continuity of critical services.
Type of Action (Local Plans and Regulations, Structure and Infrastructure projects, Natural System Protection, or Education and Awareness)	

MITIGATION ACTION DETAILS	
Hazard(s) Addressed:	Earthquake, Extreme Heat, Flood, Hail, Lightning, Thunderstorm Wind, Tornado, Wildfire, Winter Storm
Effect on New/Existing Buildings:	N/A
Priority (High, Moderate, Low):	High
Estimated Cost:	\$1,000,000
Potential Funding Sources:	Local Funds, State and Federal Grants
Lead Agency/Department Responsible:	Emergency Manager
Implementation Schedule:	Within 12-24 months of plan adoption
Incorporation into Existing Plans:	Emergency Management Plan

COMMENTS	

	Town of Lakeside City – Action #4
Proposed Action:	Obtain certification in the National Weather Service StormReady Program.
BACKGROUND INFORMATION	
Jurisdiction/Location:	Community critical facilities
Risk Reduction Benefit (Current Cost/Losses Avoided):	Reduce risk to citizens by educating the public on how to prepare for hazards and disasters.
Type of Action (Local Plans and Regulations, Structure and Infrastructure projects, Natural System Protection, or Education and Awareness)	

MITIGATION ACTION DETAILS			
Hazard(s) Addressed:	Flood, Thunderstorm Wind, Winter Storm, Tornado, Hail		
Effect on New/Existing Buildings:	N/A		
Priority (High, Moderate, Low):	Moderate		
Estimated Cost:	\$10,000		
Potential Funding Sources:	Local Funds (staff time), State and Federal Grants		
Lead Agency/Department Responsible:	Emergency Manager		
Implementation Schedule:	Within 24 months of plan adoption		
Incorporation into Existing Plans:	Emergency Management Plan		

COMMENTS			

		Town of Lakeside City – Action #5
Propose	ed Action:	Harden / retrofit critical facilities to hazard-resistant levels.
BACKG	ROUND INFORMATION	
Jurisdic	tion/Location:	Community critical facilities
	Reduction Benefit (Current sses Avoided):	Reduce damages at critical facilities; Ensure continuity of critical services during and after event; Reduce risk of injury to emergency and critical personnel.
Regulation projects,	of Action (Local Plans and ons, Structure and Infrastructure Natural System Protection, or and Awareness)	

MITIGATION ACTION DETAILS			
Hazard(s) Addressed:	Earthquake, Extreme Heat, Flood, Hail, Lightning, Thunderstorm Wind, Tornado, Wildfire, Winter Storm		
Effect on New/Existing Buildings:	Reduce risk to existing structures		
Priority (High, Moderate, Low):	High		
Estimated Cost:	\$1,000,000		
Potential Funding Sources:	Local Funds, State and Federal Grants		
Lead Agency/Department Responsible:	Emergency Manager		
Implementation Schedule:	Within 12-24 months of plan adoption		
Incorporation into Existing Plans:	Emergency Management Plan		

COMMENTS			

	Town of Lakeside City – Action #6
Proposed Action:	Relocate critical facilities out of high hazard areas.
BACKGROUND INFORMATION	
Jurisdiction/Location:	Community critical facilities
Risk Reduction Benefit (Current Cost/Losses Avoided):	Reduce risk of damages to structures; Ensure continuity of critical services; Reduce risk of injuries to critical service employees.
Type of Action (Local Plans and Regulations, Structure and Infrastructure projects, Natural System Protection, or Education and Awareness)	

MITIGATION ACTION DETAILS			
Hazard(s) Addressed:	Flood, Wildfire		
Effect on New/Existing Buildings:	Reduce risk to new and existing structures and infrastructure		
Priority (High, Moderate, Low):	Moderate		
Estimated Cost:	\$2,000,000		
Potential Funding Sources:	Local Funds, State and Federal Grants		
Lead Agency/Department Responsible:	: Emergency Manager		
Implementation Schedule:	Within 24-36 months of plan adoption		
Incorporation into Existing Plans:	Emergency Management Plan		

COMMENTS		

	Town of Lakeside City – Action #7
Proposed Action:	Require new public buildings to be sited on low risk parcels.
BACKGROUND INFORMATION	
Jurisdiction/Location:	Community (future) public facilities
Risk Reduction Benefit (Current Cost/Losses Avoided):	Reduce risk of damages to public structures by locating buildings outside of known hazard areas; Ensure continuity of public services following a significant event.
Type of Action (Local Plans and Regulations, Structure and Infrastructure projects, Natural System Protection, or Education and Awareness)	Local Plans and Regulations

MITIGATION ACTION DETAILS			
Hazard(s) Addressed:	Flood, Wildfire		
Effect on New/Existing Buildings:	Reduce risk to new structures and infrastructure		
Priority (High, Moderate, Low):	High		
Estimated Cost:	\$2,500		
Potential Funding Sources:	Local Funds (staff time)		
Lead Agency/Department Responsible:	Emergency Manager		
Implementation Schedule:	Within 12 months of plan adoption		
Incorporation into Existing Plans:	Local Building Codes / Ordinances		

COMMENTS			

	Town of Lakeside City – Action #8
Proposed Action:	Restrict future development in high risk areas.
BACKGROUND INFORMATION	
Jurisdiction/Location:	Community-wide
Risk Reduction Benefit (Current Cost/Losses Avoided):	Reduce risk of damages to new structures and infrastructure through building restrictions in high risk areas.
Type of Action (Local Plans and Regulations, Structure and Infrastructure projects, Natural System Protection, or Education and Awareness)	

MITIGATION ACTION DETAILS		
Hazard(s) Addressed:	Flood, Wildfire	
Effect on New/Existing Buildings:	Reduce risk to new structures and infrastructure	
Priority (High, Moderate, Low):	High	
Estimated Cost:	\$2,500	
Potential Funding Sources:	Local Funds (staff time)	
Lead Agency/Department Responsible:	Emergency Manager	
Implementation Schedule:	Within 12 months of plan adoption	
Incorporation into Existing Plans:	Local Building Codes / Ordinances	

COMMENTS		

	Town of Lakeside City – Action #9
Proposed Action:	Adopt and implement a routine tree trimming program that clears tree limbs near power lines and/or hanging in right-of-way; Remove dead trees from right-of-way and drainage systems on a scheduled basis.
BACKGROUND INFORMATION	
Jurisdiction/Location:	Community-wide
· ·	Reduce damages to infrastructure; Ensure continuity
Cost/Losses Avoided):	of services during and after event; Reduce damages associated with power outages; Reduce risk of injuries or fatalities to vulnerable populations.
Type of Action (Local Plans and	
Regulations, Structure and Infrastructure projects, Natural System Protection, or	
Education and Awareness)	

MITIGATION ACTION DETAILS		
Hazard(s) Addressed:	Flood, Thunderstorm Wind, Hail, Lightning, Tornado, Winter Storm, Wildfire	
Effect on New/Existing Buildings:	Reduce risk to existing and future structures	
Priority (High, Moderate, Low):	Moderate	
Estimated Cost:	\$100,000	
Potential Funding Sources:	Local Funds, State and Federal Grants	
Lead Agency/Department Responsible:	Emergency Manager	
Implementation Schedule:	Within 24 months of plan adoption	
Incorporation into Existing Plans:	N/A	

COMMENTS		

	Town of Lakeside City – Action #10
Proposed Action:	Adopt on-site retention basin program in conjunction with development to address excessive stormwater / firefighting water source.
BACKGROUND INFORMATION	
Jurisdiction/Location:	Community-wide
Risk Reduction Benefit (Current Cost/Losses Avoided):	Requiring developers to implement on-site retention basin for new developments will prevent downstream impacts, reduce impacts to floodplain and provide additional potential water sources for firefighting uses.
Type of Action (Local Plans and Regulations, Structure and Infrastructure projects, Natural System Protection, or Education and Awareness)	,

MITIGATION ACTION DETAILS		
Hazard(s) Addressed:	Flood, Wildfire	
Effect on New/Existing Buildings:	Reduce risk to new and existing structures and infrastructure	
Priority (High, Moderate, Low):	High	
Estimated Cost:	\$5,000	
Potential Funding Sources:	Local Funds (staff time)	
Lead Agency/Department Responsible:	City Administration	
Implementation Schedule:	Within 12 months of plan adoption	
Incorporation into Existing Plans:	Local Building Codes / Ordinances	

COMMENTS			

	Town of Lakeside City – Action #11
Proposed Action:	Incorporate higher standards for hazard resistance in local application of the building code.
BACKGROUND INFORMATION	
Jurisdiction/Location:	Community-wide
Risk Reduction Benefit (Current Cost/Losses Avoided):	Reduce risk of damages to structures through improved construction techniques; Reduce recovery efforts for the community after an event.
Type of Action (Local Plans and Regulations, Structure and Infrastructure projects, Natural System Protection, or Education and Awareness)	

MITIGATION ACTION DETAILS		
Hazard(s) Addressed:	Earthquake, Extreme Heat, Flood, Hail, Lightning, Thunderstorm Wind, Tornado, Wildfire, Winter Storm	
Effect on New/Existing Buildings:	Reduce risk to new structures	
Priority (High, Moderate, Low):	Moderate	
Estimated Cost:	\$5,000	
Potential Funding Sources:	Local Funds (staff time)	
Lead Agency/Department Responsible:	Emergency Manager	
Implementation Schedule:	Within 24 months of plan adoption	
Incorporation into Existing Plans:	Local Building Codes	

COMMENTS		

	Town of Lakeside City – Action #12
Proposed Action:	Prohibit animal shelters in known hazard areas.
BACKGROUND INFORMATION	
Jurisdiction/Location:	Community-wide
Risk Reduction Benefit (Current Cost/Losses Avoided):	Reduce risk to structures and animals by requiring development outside of hazardous areas; Reduce burden on emergency response during hazardous events.
Type of Action (Local Plans and Regulations, Structure and Infrastructure projects, Natural System Protection, or Education and Awareness)	, and the second

MITIGATION ACTION DETAILS			
Hazard(s) Addressed:	Flood, Wildfire		
Effect on New/Existing Buildings:	Reduce risk to new structures and infrastructure		
Priority (High, Moderate, Low):	High		
Estimated Cost:	\$2,500		
Potential Funding Sources:	Local Funds (staff time)		
Lead Agency/Department Responsible:	Emergency Manager		
Implementation Schedule:	Within 12 months of plan adoption		
Incorporation into Existing Plans:	Local Building Codes / Ordinances		

COMMENTS			

	Town of Lakeside City – Action #13
Proposed Action:	Provide tax incentives for development of low-hazard land parcels.
BACKGROUND INFORMATION	
Jurisdiction/Location:	Community-wide
Risk Reduction Benefit (Current Cost/Losses Avoided):	Reduce risk in high hazard areas by promoting and incentivizing development in low risk areas.
Type of Action (Local Plans and Regulations, Structure and Infrastructure projects, Natural System Protection, or Education and Awareness)	, and the second

MITIGATION ACTION DETAILS			
Hazard(s) Addressed:	Flood, Wildfire		
Effect on New/Existing Buildings:	Reduce risk to new structures		
Priority (High, Moderate, Low):	Moderate		
Estimated Cost:	\$3,000		
Potential Funding Sources:	Local Funds (staff time)		
Lead Agency/Department Responsible:	County Judge in conjunction with the City Administration		
Implementation Schedule:	Within 24 months of plan adoption		
Incorporation into Existing Plans:	Local Building Codes / Ordinances		

COMMENTS		

	Town of Lakeside City – Action #14
Proposed Action:	Implement and enhance an area-wide telephone Emergency Notification System ("Reverse 911").
BACKGROUND INFORMATION	
Jurisdiction/Location:	Community-wide
Risk Reduction Benefit (Current Cost/Losses Avoided):	Reduce risk to citizens through improved communication and early warning.
Type of Action (Local Plans and Regulations, Structure and Infrastructure projects, Natural System Protection, or Education and Awareness)	

MITIGATION ACTION DETAILS			
Hazard(s) Addressed:	Earthquake, Flood, Thunderstorm Wind, Winter Storm, Tornado, Wildfire		
Effect on New/Existing Buildings:	N/A		
Priority (High, Moderate, Low):	Moderate		
Estimated Cost:	\$10,000		
Potential Funding Sources:	Local Funds, State and Federal Grants		
Lead Agency/Department Responsible:	Emergency Manager		
Implementation Schedule:	Within 24 months of plan adoption		
Incorporation into Existing Plans:	Emergency Response Plan		

COMMENTS			

Proposed Action:	Town of Lakeside City – Action #15 Develop alternative evacuation routes / plans and designate emergency thoroughfares, particularly in areas with limited capacity. Educate citizens on evacuation routes and procedures.
BACKGROUND INFORMATION	
Jurisdiction/Location:	Community-wide
Risk Reduction Benefit (Current Cost/Losses Avoided):	Reduce risk to residents through improved evacuation alternatives and awareness efforts.
Type of Action (Local Plans and Regulations, Structure and Infrastructure projects, Natural System Protection, or Education and Awareness)	

MITIGATION ACTION DETAILS	
Hazard(s) Addressed:	Wildfire, Flood
Effect on New/Existing Buildings:	N/A
Priority (High, Moderate, Low):	Moderate
Estimated Cost:	\$5,000
Potential Funding Sources:	Local Funds, State and Federal Grants
Lead Agency/Department Responsible:	Emergency Manager
Implementation Schedule:	Within 24 months of plan adoption
Incorporation into Existing Plans:	Emergency Management Plan

COMMENTS			

	Town of Lakeside City – Action #16
Proposed Action:	Provide / construct additional means of access into single-entry neighborhoods; Update subdivision codes for a higher level of ingress and egress.
BACKGROUND INFORMATION	
Jurisdiction/Location:	Community-wide
Risk Reduction Benefit (Current Cost/Losses Avoided):	Reduce risk to residents through improved evacuation alternatives; Improve firefighting capabilities through improved access alternatives.
Type of Action (Local Plans and Regulations, Structure and Infrastructure projects, Natural System Protection, or Education and Awareness)	Structure and Infrastructure

MITIGATION ACTION DETAILS			
Hazard(s) Addressed:	Flood, Wildfire		
Effect on New/Existing Buildings:	N/A		
Priority (High, Moderate, Low):	Moderate		
Estimated Cost:	\$250,000		
Potential Funding Sources:	Local Funds, State and Federal Grants		
Lead Agency/Department Responsible:	Public Works		
Implementation Schedule:	Within 24 months of plan adoption		
Incorporation into Existing Plans:	Local Building Codes / Ordinances		

COMMENTS			

	Town of Lakeside City – Action #17
Proposed Action:	Adopt smart growth initiatives. Incorporate a formal hazard mitigation plan in long-term community development planning activities.
BACKGROUND INFORMATION	
Jurisdiction/Location:	Community-wide
Risk Reduction Benefit (Current Cost/Losses Avoided):	Reduce risk in high hazard areas by promoting and incentivizing development in low risk areas; Build resiliency within the community; Reduce risk of damages through improved planning and construction practices.
Type of Action (Local Plans and Regulations, Structure and Infrastructure projects, Natural System Protection, or Education and Awareness)	· ·

MITIGATION ACTION DETAILS				
Hazard(s) Addressed:	Flood, Wildfire, Drought, Extreme Heat			
Effect on New/Existing Buildings:	Reduce risk to new structures			
Priority (High, Moderate, Low):	Moderate			
Estimated Cost:	\$3,000			
Potential Funding Sources:	Local Funds (staff time)			
Lead Agency/Department Responsible:	County Judge in conjunction with City Administration			
Implementation Schedule:	Within 24 months of plan adoption			
Incorporation into Existing Plans:	Local Building Codes / Ordinances			

COMMENTS			

	Town of Lakeside City – Action #18
Proposed Action:	Adopt a landscape ordinance (selection and planting guidelines).
BACKGROUND INFORMATION	
Jurisdiction/Location:	Community-wide
Risk Reduction Benefit (Current Cost/Losses Avoided):	Reduce impact on groundwater; Minimize impacts of expansive soils; Reduce rainfall runoff volume and risk of flooding; Reduce risk and spread of wildfire.
Type of Action (Local Plans and Regulations, Structure and Infrastructure projects, Natural System Protection, or Education and Awareness)	•

MITIGATION ACTION DETAILS				
Hazard(s) Addressed: Drought, Flood, Wildfire				
Effect on New/Existing Buildings:	Reduce risk to new and existing structures and infrastructure			
Priority (High, Moderate, Low):	Moderate			
Estimated Cost:	\$3,000			
Potential Funding Sources:	Local Funds (staff time)			
Lead Agency/Department Responsible:	Emergency Manager			
Implementation Schedule:	Within 24 months of plan adoption			
Incorporation into Existing Plans:	Local Building Codes / Ordinances			

COMMENTS			

		Town of Lakeside City – Action #19
Pro	posed Action:	Install irrigation systems and adopt / implement watering schedule at public buildings and critical facilities.
BAG	CKGROUND INFORMATION	
Juri	isdiction/Location:	Community public buildings and critical facilities
Ris Cos	k Reduction Benefit (Current st/Losses Avoided):	Reduce risk and spread of wildfire.
Reg proj	pe of Action (Local Plans and gulations, Structure and Infrastructure iects, Natural System Protection, or ucation and Awareness)	

MITIGATION ACTION DETAILS				
Hazard(s) Addressed:	Wildfire			
Effect on New/Existing Buildings:	Reduce risk to new and existing structures and infrastructure			
Priority (High, Moderate, Low):	Low): Moderate			
Estimated Cost:	\$200,000			
Potential Funding Sources:	Local Funds, State and Federal Grants			
Lead Agency/Department Responsible:	Public Works			
Implementation Schedule:	Within 24 months of plan adoption			
Incorporation into Existing Plans:	Local Building Codes / Ordinances			

COMMENTS		

	Town of Lakeside City – Action #20
Proposed Action:	Equip sewer manholes with watertight covers and inflow guards.
BACKGROUND INFORMATION	
Jurisdiction/Location:	Community-wide
Risk Reduction Benefit (Current Cost/Losses Avoided):	Reduce risk of flood water contamination; Reduce risk of surface water infiltration and sewage backup; Ensure continuity of critical services.
Type of Action (Local Plans and Regulations, Structure and Infrastructure projects, Natural System Protection, or Education and Awareness)	

MITIGATION ACTION DETAILS			
Hazard(s) Addressed:	Flood		
Effect on New/Existing Buildings:	Reduce risk to new and existing structures and infrastructure		
Priority (High, Moderate, Low):	High		
Estimated Cost:	\$100,000		
Potential Funding Sources:	Local Funds, State and Federal Grants		
Lead Agency/Department Responsible:	Local Floodplain Administrator		
Implementation Schedule:	Within 12 months of plan adoption		
Incorporation into Existing Plans:	Wastewater Management Plan		

COMMENTS			

	Town of Lakeside City – Action #21
Proposed Action:	Raise electrical components of sewage lift stations above the Base Flood Elevation (BFE).
BACKGROUND INFORMATION	
Jurisdiction/Location:	Community-wide sewage lift stations
Risk Reduction Benefit (Current Cost/Losses Avoided):	Reduce risk of flood water contamination; Reduce risk of surface water infiltration and sewage backup; Ensure continuity of critical services.
Type of Action (Local Plans and Regulations, Structure and Infrastructure projects, Natural System Protection, or Education and Awareness)	

MITIGATION ACTION DETAILS			
Hazard(s) Addressed:	Flood		
Effect on New/Existing Buildings:	Reduce risk to new and existing structures and infrastructure		
Priority (High, Moderate, Low):	Moderate		
Estimated Cost:	\$250,000		
Potential Funding Sources:	Local Funds, State and Federal Grants		
Lead Agency/Department Responsible:	Local Floodplain Administrator		
Implementation Schedule:	Within 24 months of plan adoption		
Incorporation into Existing Plans:	Wastewater Management Plan		

COMMENTS		

	Town of Lakeside City – Action #22
Proposed Action:	Adopt an ordinance that will limit aerial extensions to water, sewer, gas and electrical lines.
BACKGROUND INFORMATION	
Jurisdiction/Location:	Community-wide
Risk Reduction Benefit (Current Cost/Losses Avoided):	Reduce damages to infrastructure; Ensure continuity of critical services during and after event; Reduce damages associated with power outages; Reduce risk of injuries or fatalities to vulnerable populations; Reduce risk of sewer infiltration and flood water contamination.
Type of Action (Local Plans and Regulations, Structure and Infrastructure projects, Natural System Protection, or Education and Awareness)	, and the second

MITIGATION ACTION DETAILS			
Hazard(s) Addressed:	Thunderstorm Wind, Tornado, Flood, Hail, Lightning, Winter Storm, Wildfire		
Effect on New/Existing Buildings:	Reduce risk to existing and future structures and infrastructure		
Priority (High, Moderate, Low):	Moderate		
Estimated Cost:	\$3,000		
Potential Funding Sources:	Local Funds (staff time)		
Lead Agency/Department Responsible:	Emergency Manager		
Implementation Schedule:	Within 24 months of plan adoption		
Incorporation into Existing Plans:	Local Building Codes / Ordinances		

COMMENTS			

	Town of Lakeside City – Action #23
Proposed Action:	Adopt architectural design standards for optimal wind conveyance.
BACKGROUND INFORMATION	
Jurisdiction/Location:	Community-wide
Risk Reduction Benefit (Current Cost/Losses Avoided):	Reduce risk of damages to structures and infrastructure; Reduce risk of injuries.
Type of Action (Local Plans and Regulations, Structure and Infrastructure projects, Natural System Protection, or Education and Awareness)	Č

MITIGATION ACTION DETAILS	
Hazard(s) Addressed:	Thunderstorm Wind, Tornado
Effect on New/Existing Buildings:	Reduce risk to existing and future structures and infrastructure
Priority (High, Moderate, Low):	Moderate
Estimated Cost:	\$3,000
Potential Funding Sources:	Local Funds (staff time)
Lead Agency/Department Responsible:	County Judge in coordination with City Administrator
Implementation Schedule:	Within 24 months of plan adoption
Incorporation into Existing Plans:	Local Building Codes / Ordinances

COMMENTS		

	Town of Lakeside City – Action #24
Proposed Action:	Require "safe rooms" to be added when constructing new schools, daycares, rest homes and critical facilities.
BACKGROUND INFORMATION	
Jurisdiction/Location:	Community-wide
Risk Reduction Benefit (Current Cost/Losses Avoided):	Reduce risk to citizens by providing shelter in new critical facilities during extreme weather events.
Type of Action (Local Plans and Regulations, Structure and Infrastructure projects, Natural System Protection, or Education and Awareness)	, and the second

MITIGATION ACTION DETAILS	
Hazard(s) Addressed:	Tornado, Thunderstorm Wind
Effect on New/Existing Buildings:	N/A
Priority (High, Moderate, Low):	Moderate
Estimated Cost:	\$5,000
Potential Funding Sources:	Local Funds (staff time)
Lead Agency/Department Responsible:	County Judge in coordination with City Administrator
Implementation Schedule:	Within 24 months of plan adoption
Incorporation into Existing Plans:	Local Building Codes

COMMENTS		

Proposed A	ction:	Town of Lakeside City – Action #25 Build safe room shelters at manufactured home parks so that all park residents can reach shelter in less than five minutes.
BACKGROU	IND INFORMATION	
Jurisdiction,	/Location:	Community manufactured home parks
Risk Redu Cost/Losses	•	Reduce risk to citizens by providing shelter in high risk areas during extreme weather events.
Regulations, projects, Nat	Action (Local Plans and Structure and Infrastructure tural System Protection, or and Awareness)	

MITIGATION ACTION DETAILS	
Hazard(s) Addressed:	Tornado, Thunderstorm Wind
Effect on New/Existing Buildings:	N/A
Priority (High, Moderate, Low):	Low
Estimated Cost:	\$500,000
Potential Funding Sources:	Local Funds, State and Federal Grants
Lead Agency/Department Responsible:	County Judge in coordination with City Administrator
Implementation Schedule:	Within 48 months of plan adoption
Incorporation into Existing Plans:	Emergency Management Plan

COMMENTS		

	Town of Lakeside City – Action #26
Proposed Action:	Adopt ordinance requiring tie-downs for mobile homes; Require manufactured housing be securely anchored to permanent foundations.
BACKGROUND INFORMATION	
Jurisdiction/Location:	Community-wide
Risk Reduction Benefit (Current Cost/Losses Avoided):	Reduce damages to structures and infrastructure; Reduce risk of injuries or fatalities.
Type of Action (Local Plans and Regulations, Structure and Infrastructure projects, Natural System Protection, or Education and Awareness)	Ţ

MITIGATION ACTION DETAILS	
Hazard(s) Addressed:	Thunderstorm Wind, Tornado
Effect on New/Existing Buildings:	Reduce risk to existing and future structures and infrastructure
Priority (High, Moderate, Low):	Moderate
Estimated Cost:	\$3,000
Potential Funding Sources:	Local Funds (staff time)
Lead Agency/Department Responsible:	County Judge in coordination with City Administrator
Implementation Schedule:	Within 24 months of plan adoption
Incorporation into Existing Plans:	Local Building Codes / Ordinances

COMMENTS		

	Town of Lakeside City – Action #27
Proposed Action:	Strengthen building codes to mandate the use of steel connectors in new and existing construction.
BACKGROUND INFORMATION	
Jurisdiction/Location:	Community-wide
Risk Reduction Benefit (Current Cost/Losses Avoided):	Reduce damages to structures and infrastructure; Reduce risk of injuries or fatalities.
Type of Action (Local Plans and Regulations, Structure and Infrastructure projects, Natural System Protection, or Education and Awareness)	, and the second

MITIGATION ACTION DETAILS	
Hazard(s) Addressed:	Thunderstorm Wind, Tornado
Effect on New/Existing Buildings:	Reduce risk to existing and future structures and infrastructure
Priority (High, Moderate, Low):	Moderate
Estimated Cost:	\$3,000
Potential Funding Sources:	Local Funds (staff time)
Lead Agency/Department Responsible:	County Judge in coordination with City Administrator
Implementation Schedule:	Within 24 months of plan adoption
Incorporation into Existing Plans:	Local Building Codes / Ordinances

COMMENTS		

	Town of Lakeside City – Action #28
Proposed Action:	Implement measures to secure traffic lights and traffic controls from high wind damage.
BACKGROUND INFORMATION	
Jurisdiction/Location:	Community-wide
Risk Reduction Benefit (Current Cost/Losses Avoided):	Reduce damages to structures and infrastructure; Reduce risk of injuries or fatalities.
Type of Action (Local Plans and Regulations, Structure and Infrastructure projects, Natural System Protection, or Education and Awareness)	

MITIGATION ACTION DETAILS	
Hazard(s) Addressed:	Thunderstorm Wind, Tornado
Effect on New/Existing Buildings:	Reduce risk to existing and future structures and infrastructure
Priority (High, Moderate, Low):	Moderate
Estimated Cost:	\$3,000
Potential Funding Sources:	Local Funds (staff time)
Lead Agency/Department Responsible:	Public Works
Implementation Schedule:	Within 24 months of plan adoption
Incorporation into Existing Plans:	Local Building Codes / Ordinances

COMMENTS			

	Town of Lakeside City – Action #29
Proposed Action:	Require standards for burial of electrical, telephone, cable lines and other utilities in new developments.
BACKGROUND INFORMATION	
Jurisdiction/Location:	Community-wide
Risk Reduction Benefit (Current Cost/Losses Avoided):	Reduce damages to infrastructure; Ensure continuity of critical services during and after event; Reduce damages associated with power outages; Reduce risk of injuries or fatalities to vulnerable populations.
Type of Action (Local Plans and Regulations, Structure and Infrastructure projects, Natural System Protection, or Education and Awareness)	

MITIGATION ACTION DETAILS	
Hazard(s) Addressed:	Thunderstorm Wind, Tornado, Flood, Hail, Lightning, Winter Storm, Wildfire
Effect on New/Existing Buildings:	Reduce risk to existing and future structures and infrastructure
Priority (High, Moderate, Low):	Moderate
Estimated Cost:	\$3,000
Potential Funding Sources:	Local Funds (staff time)
Lead Agency/Department Responsible:	Public Works
Implementation Schedule:	Within 24 months of plan adoption
Incorporation into Existing Plans:	Local Building Codes / Ordinances

CO	MMENTS				

	Town of Lakeside City – Action #30
Proposed Action:	Bury existing utility lines.
BACKGROUND INFORMATION	
Jurisdiction/Location:	Community-wide
Risk Reduction Benefit (Current Cost/Losses Avoided):	Reduce damages to infrastructure; Ensure continuity of critical services during and after event; Reduce damages associated with power outages; Reduce risk of injuries or fatalities to vulnerable populations.
Type of Action (Local Plans and Regulations, Structure and Infrastructure projects, Natural System Protection, or Education and Awareness)	

MITIGATION ACTION DETAILS	
Hazard(s) Addressed:	Thunderstorm Wind, Tornado, Flood, Hail, Lightning, Winter Storm, Wildfire
Effect on New/Existing Buildings:	Reduce risk to existing and future structures and infrastructure
Priority (High, Moderate, Low):	Moderate
Estimated Cost:	\$3,000
Potential Funding Sources:	Local Funds (staff time)
Lead Agency/Department Responsible:	Public Works
Implementation Schedule:	Within 24 months of plan adoption
Incorporation into Existing Plans:	N/A

COMMENTS			

	Town of Lakeside City – Action #31
Proposed Action:	Evaluate access and road conditions for response vehicles. Develop and implement options to improve access and/or add redundant access routes in high risk areas.
BACKGROUND INFORMATION	
Jurisdiction/Location:	Community-wide
Risk Reduction Benefit (Current Cost/Losses Avoided):	Reduce risk and spread of wildfires through maintained and redundant access routes in high risk areas; Improve response time for emergency services; Reduce risk of injury or damages; Provide additional ingress / egress routes through high risk areas to prevent loss of life and avoid rescue efforts.
Type of Action (Local Plans and Regulations, Structure and Infrastructure projects, Natural System Protection, or Education and Awareness)	Structure and Infrastructure

MITIGATION ACTION DETAILS	
Hazard(s) Addressed:	Wildfire, Flood
Effect on New/Existing Buildings:	Reduce risk to new or existing structures and infrastructure
Priority (High, Moderate, Low):	Moderate
Estimated Cost:	\$500,000
Potential Funding Sources:	Local Funds, State and Federal Grants
Lead Agency/Department Responsible:	Emergency Manager
Implementation Schedule:	Within 24 months of plan adoption
Incorporation into Existing Plans:	N/A

COMMENTS		

	Town of Lakeside City – Action #32
Proposed Action:	Establish, adopt, and implement a "green infrastructure" program for parks, nature preserves, greenbelts, etc.
BACKGROUND INFORMATION	
Jurisdiction/Location:	Community-wide
Risk Reduction Benefit (Current Cost/Losses Avoided):	Reduce impacts of flood through expanded greenspace and restoration of floodplains and wetlands; Reduce impacts of drought through green infrastructure that works to replenish groundwater reserves; Reduce impacts of Urban Island Heat effect in densely populated areas through tree planting.
Type of Action (Local Plans and Regulations, Structure and Infrastructure projects, Natural System Protection, or Education and Awareness)	Local Plans and Regulations

MITIGATION ACTION DETAILS	
Hazard(s) Addressed:	Flood, Drought, Extreme Heat
Effect on New/Existing Buildings:	Reduce risk to new and existing structures and infrastructure
Priority (High, Moderate, Low):	Moderate
Estimated Cost:	\$10,000
Potential Funding Sources:	Local Funds, State and Federal Grants
Lead Agency/Department Responsible:	Emergency Manager
Implementation Schedule:	Within 24 months of plan adoption
Incorporation into Existing Plans:	Local Building Codes / Ordinances

COMMENTS			

	Town of Lakeside City – Action #33
Proposed Action:	Require standard tie-downs of propane tanks.
BACKGROUND INFORMATION	
Jurisdiction/Location:	Community-wide
Risk Reduction Benefit (Current Cost/Losses Avoided):	Reduce damages to structures and infrastructure; Reduce risk of hazardous material release and potential fires; Reduce risk of injuries or fatalities; Reduce risk of flood water contamination.
Type of Action (Local Plans and Regulations, Structure and Infrastructure projects, Natural System Protection, or Education and Awareness)	

MITIGATION ACTION DETAILS	
Hazard(s) Addressed:	Thunderstorm Wind, Tornado, Flood
Effect on New/Existing Buildings:	Reduce risk to existing and future structures and infrastructure
Priority (High, Moderate, Low):	Moderate
Estimated Cost:	\$3,000
Potential Funding Sources:	Local Funds (staff time)
Lead Agency/Department Responsible:	County Judge in coordination with City Administrator
Implementation Schedule:	Within 24 months of plan adoption
Incorporation into Existing Plans:	Local Building Codes / Ordinances

COMMENTS		

	Town of Lakeside City – Action #34
Proposed Action:	Adopt and implement a program for clearing debris from bridges, drains and culverts.
BACKGROUND INFORMATION	
Jurisdiction/Location:	Community-wide
Risk Reduction Benefit (Current Cost/Losses Avoided):	Reduce damages caused by flooding by maintaining or restoring drainage capacity.
Type of Action (Local Plans and Regulations, Structure and Infrastructure projects, Natural System Protection, or Education and Awareness)	

MITIGATION ACTION DETAILS	
Hazard(s) Addressed:	Flood
Effect on New/Existing Buildings:	Reduce risk to new and existing structures and infrastructure
Priority (High, Moderate, Low):	Moderate
Estimated Cost:	\$50,000 (annually)
Potential Funding Sources:	Local Funds, State and Federal Grants
Lead Agency/Department Responsible:	Local Floodplain Administrator
Implementation Schedule:	Within 24 months of plan adoption
Incorporation into Existing Plans:	Local Building Codes / Ordinances

COMMENTS		

	Town of Lakeside City – Action #35
Proposed Action:	Identify flood-prone and repetitive loss properties through the Texas Water Development Board. Identify and Implement actions to reduce or eliminate flooding at identified properties.
BACKGROUND INFORMATION	
Jurisdiction/Location:	Community-wide high flood risk properties and repetitive loss properties
Risk Reduction Benefit (Current Cost/Losses Avoided):	Reduce risk of damages or injuries through flood mitigation at high risk structures; reduce the need for emergency response in high risk areas; Reduce repetitive flood losses / claims; Reduce community recovery efforts and costs.
Type of Action (Local Plans and Regulations, Structure and Infrastructure projects, Natural System Protection, or Education and Awareness)	

MITIGATION ACTION DETAILS	
Hazard(s) Addressed:	Flood
Effect on New/Existing Buildings:	Reduce risk to existing structures and infrastructure
Priority (High, Moderate, Low):	Moderate
Estimated Cost:	\$1,000,000
Potential Funding Sources:	Local Funds, State and Federal Grants
Lead Agency/Department Responsible:	Local Floodplain Administrator
Implementation Schedule:	Within 24-36 months of plan adoption
Incorporation into Existing Plans:	Floodplain Management Plan

COMMENTS		

Proposed Action:	Town of Lakeside City – Action #36 Undertake a comprehensive study of flood risk and reduction alternatives, with the assistance of the U.S. Army Corps of Engineers. Implement feasible alternatives for flood reduction.
BACKGROUND INFORMATION Jurisdiction/Location:	Community-wide flood hazard areas
Risk Reduction Benefit (Current Cost/Losses Avoided):	Improve risk assessment; Reduce risk of damages or injuries through drainage improvements; Reduce risk of damages and injuries.
Type of Action (Local Plans and Regulations, Structure and Infrastructure projects, Natural System Protection, or Education and Awareness)	Local Plans and Regulations (for unmapped areas)

MITIGATION ACTION DETAILS	
Hazard(s) Addressed:	Flood
Effect on New/Existing Buildings:	Reduce risk to new and existing structures and infrastructure
Priority (High, Moderate, Low):	Moderate
Estimated Cost:	\$1,000,000
Potential Funding Sources:	Local Funds, State and Federal Grants
Lead Agency/Department Responsible:	Local Floodplain Administrator
Implementation Schedule:	Within 24-36 months of plan adoption
Incorporation into Existing Plans:	N/A

COMMENTS		

Proposed Action:	Town of Lakeside City – Action #37 Develop a land acquisition program in flood hazard areas. Acquire and demolish repetitive loss properties. Acquire high risk vacant land and maintain as open space.
BACKGROUND INFORMATION	
Jurisdiction/Location:	Community-wide flood risk areas
Risk Reduction Benefit (Current Cost/Losses Avoided):	Eliminate risk of flood damages to high risk structures and prevent future losses in high risk flood hazard areas; Reduce downstream impacts associated with development in the floodplain; Reduce risk of injuries to citizens; Reduce burden on emergency services during and after a flood event.
Type of Action (Local Plans and Regulations, Structure and Infrastructure projects, Natural System Protection, or Education and Awareness)	Natural System Protection (vacant land)

MITIGATION ACTION DETAILS	
Hazard(s) Addressed:	Flood
Effect on New/Existing Buildings:	Reduce risk to new and existing structures and infrastructure
Priority (High, Moderate, Low):	Moderate
Estimated Cost:	\$1,000,000
Potential Funding Sources:	Local Funds, State and Federal Grants
Lead Agency/Department Responsible:	Local Floodplain Administrator
Implementation Schedule:	Within 24 months of plan adoption
Incorporation into Existing Plans:	Floodplain Management Plan

COMMENTS		

	Town of Lakeside City – Action #38
Proposed Action:	Join the Community Rating System program.
BACKGROUND INFORMATION	
Jurisdiction/Location:	Community-wide
Risk Reduction Benefit (Current Cost/Losses Avoided):	Reduce flood insurance premiums for local residents; Reduce flood risk and build resiliency.
Type of Action (Local Plans and Regulations, Structure and Infrastructure projects, Natural System Protection, or Education and Awareness)	, and the second

MITIGATION ACTION DETAILS	
Hazard(s) Addressed:	Flood
Effect on New/Existing Buildings:	Reduce risk to new and existing structures and infrastructure
Priority (High, Moderate, Low):	High
Estimated Cost:	\$5,000
Potential Funding Sources:	Local Funds (staff time)
Lead Agency/Department Responsible:	Local Floodplain Administrator
Implementation Schedule:	Within 12 months of plan adoption
Incorporation into Existing Plans:	Floodplain Management Plan

COMMENTS			

	Town of Lakeside City – Action #39
Proposed Action:	Add thick vegetation on public lands along river banks.
BACKGROUND INFORMATION	
Jurisdiction/Location:	Community-wide
Risk Reduction Benefit (Current Cost/Losses Avoided):	Reduce risk of erosion or scour due to flooding; Reduce damages to infrastructure including roadways, sidewalks, bridges, and culverts; Reduce demands on emergency response during high water events.
Type of Action (Local Plans and Regulations, Structure and Infrastructure projects, Natural System Protection, or Education and Awareness)	•

MITIGATION ACTION DETAILS	
Hazard(s) Addressed:	Flood
Effect on New/Existing Buildings:	Reduce risk to existing and future structures and infrastructure
Priority (High, Moderate, Low):	Moderate
Estimated Cost:	\$20,000
Potential Funding Sources:	Local Funds, State and Federal Grants
Lead Agency/Department Responsible:	Local Floodplain Administrator
Implementation Schedule:	Within 24 months of plan adoption
Incorporation into Existing Plans:	Floodplain Management Plan

COMMENTS			

	Town of Lakeside City – Action #40
Proposed Action:	Adopt wetlands development regulations; Implement a Comprehensive Watershed Ordinance for new development.
BACKGROUND INFORMATION	
Jurisdiction/Location:	Community-wide
Risk Reduction Benefit (Currer Cost/Losses Avoided):	Preserve / restore the natural function of the floodplain; Reduce flood damages and risk of injuries or fatalities through comprehensive development standards.
Type of Action (Local Plans and Regulations, Structure and Infrastructure projects, Natural System Protection, of Education and Awareness)	Natural System Protection

MITIGATION ACTION DETAILS			
Hazard(s) Addressed:	Flood		
Effect on New/Existing Buildings:	Reduce risk to new and existing structures and infrastructure		
Priority (High, Moderate, Low):	High		
Estimated Cost:	\$5,000		
Potential Funding Sources:	Local Funds (staff time)		
Lead Agency/Department Responsible:	Local Floodplain Administrator		
Implementation Schedule:	Within 12 months of plan adoption		
Incorporation into Existing Plans:	Flood Damage Prevention Ordinance		

COMMENTS		

Proposed Action:	Town of Lakeside City – Action #41 Increase freeboard requirements for permitting structures in the SFHA; Adopt a "no-rise" in BFE in the 100-year floodplain; Update local flood ordinance to prohibit granting of variance in SFHA; Include "cumulative damage" provisions in local floodplain management ordinances.
BACKGROUND INFORMATION	
Jurisdiction/Location:	Community-wide
Risk Reduction Benefit (Current Cost/Losses Avoided):	Reduce flood damages through development restrictions and improved construction requirements in flood-prone areas.
Type of Action (Local Plans and Regulations, Structure and Infrastructure projects, Natural System Protection, or Education and Awareness)	, and the second

MITIGATION ACTION DETAILS			
Hazard(s) Addressed:	Flood		
Effect on New/Existing Buildings:	Reduce risk to new and existing structures and infrastructure		
Priority (High, Moderate, Low):	High		
Estimated Cost:	\$5,000		
Potential Funding Sources:	Local Funds (staff time)		
Lead Agency/Department Responsible:	Local Floodplain Administrator		
Implementation Schedule:	Within 12 months of plan adoption		
Incorporation into Existing Plans:	Flood Damage Prevention Ordinance		

COMMENTS		

	Town of Lakeside City – Action #42
Proposed Action:	Require erosion / sedimentation controls for new construction; Include on-site sediment retention as a development requirement.
BACKGROUND INFORMATION	
Jurisdiction/Location:	Community-wide
Risk Reduction Benefit (Current Cost/Losses Avoided):	Reduce risk of flood damages due to erosion or scour during flood events.
Type of Action (Local Plans and Regulations, Structure and Infrastructure projects, Natural System Protection, or Education and Awareness)	, and the second

MITIGATION ACTION DETAILS	
Hazard(s) Addressed:	Flood
Effect on New/Existing Buildings:	Reduce risk to new structures and infrastructure
Priority (High, Moderate, Low):	High
Estimated Cost:	\$5,000
Potential Funding Sources:	Local Funds (staff time)
Lead Agency/Department Responsible:	Local Floodplain Administrator
Implementation Schedule:	Within 12 months of plan adoption
Incorporation into Existing Plans:	Flood Damage Prevention Ordinance

COMMENTS		

	Town of Lakeside City – Action #43
Proposed Action:	Join the National Flood Insurance Program (NFIP).
BACKGROUND INFORMATION	
Jurisdiction/Location:	Community-wide
Risk Reduction Benefit (Current Cost/Losses Avoided):	Provide access to flood insurance for local residents; Reduce flood risk and build resiliency.
Type of Action (Local Plans and Regulations, Structure and Infrastructure projects, Natural System Protection, or Education and Awareness)	·

MITIGATION ACTION DETAILS			
Hazard(s) Addressed:	Flood		
Effect on New/Existing Buildings:	Reduce risk to new and existing structures and infrastructure		
Priority (High, Moderate, Low):	High		
Estimated Cost:	\$5,000		
Potential Funding Sources:	Local Funds (staff time)		
Lead Agency/Department Responsible:	Local Floodplain Administrator		
Implementation Schedule:	Within 12 months of plan adoption		
Incorporation into Existing Plans:	Floodplain Management Plan; Flood Damage Prevention Ordinance		

COMMENTS			

	Town of Lakeside City – Action #44
Proposed Action:	Undertake an initiative to increase the number of flood insurance policies.
BACKGROUND INFORMATION	
Jurisdiction/Location:	Community-wide
Risk Reduction Benefit (Current Cost/Losses Avoided):	Reduce flood risk and build resiliency; Increase flood risk awareness; Reduce damage impact on residents after a flood event; Reduce the burden on state and federal resources.
Type of Action (Local Plans and Regulations, Structure and Infrastructure projects, Natural System Protection, or Education and Awareness)	Ğ

MITIGATION ACTION DETAILS		
Hazard(s) Addressed:	Flood	
Effect on New/Existing Buildings:	Reduce risk to new and existing structures and infrastructure	
Priority (High, Moderate, Low):	High	
Estimated Cost:	\$5,000	
Potential Funding Sources:	Local Funds (staff time)	
Lead Agency/Department Responsible:	Local Floodplain Administrator	
Implementation Schedule:	Within 12 months of plan adoption	
Incorporation into Existing Plans:	Floodplain Management Plan	

COMMENTS		

	Town of Lakeside City – Action #45
Proposed Action:	Upgrade undersized stormwater drains and culverts.
BACKGROUND INFORMATION	
Jurisdiction/Location:	Community-wide drainage system
Risk Reduction Benefit (Current Cost/Losses Avoided):	Reduce risk of flood damages through improved drainage capacity; Reduce risk of injuries to citizens; Reduce burden on emergency services during and after a flood event.
Type of Action (Local Plans and Regulations, Structure and Infrastructure projects, Natural System Protection, or Education and Awareness)	

MITIGATION ACTION DETAILS		
Hazard(s) Addressed:	Flood	
Effect on New/Existing Buildings:	Reduce risk to new and existing structures and infrastructure	
Priority (High, Moderate, Low):	Moderate	
Estimated Cost:	\$3,000,000	
Potential Funding Sources:	Local Funds, State and Federal Grants	
Lead Agency/Department Responsible:	Local Floodplain Administrator	
Implementation Schedule:	Within 24 months of plan adoption	
Incorporation into Existing Plans:	Floodplain Management Plan	

COMMENTS		

Proposed Action:	Town of Lakeside City – Action #46 Implement a flood awareness program by providing FEMA / NFIP materials to mortgage lenders, real estate agents and insurance agents and place them in local libraries.
BACKGROUND INFORMATION	
Jurisdiction/Location:	Community-wide
Risk Reduction Benefit (Current Cost/Losses Avoided):	Reduce flood risk through education and awareness; Increase flood insurance coverage.
Type of Action (Local Plans and Regulations, Structure and Infrastructure projects, Natural System Protection, or Education and Awareness)	

MITIGATION ACTION DETAILS	
Hazard(s) Addressed:	Flood
Effect on New/Existing Buildings:	N/A
Priority (High, Moderate, Low):	High
Estimated Cost:	\$3,000
Potential Funding Sources:	Local Funds (staff time)
Lead Agency/Department Responsible:	Local Floodplain Administrator
Implementation Schedule:	Within 12 months of plan adoption
Incorporation into Existing Plans:	N/A

COMMENTS		

Proposed Action:	Town of Lakeside City – Action #47 Educate community on the dangers of low water crossings through the installation of warning signs and promotion of "Turn Around, Don't Drown" Program.
BACKGROUND INFORMATION	
Jurisdiction/Location:	Community-wide
Risk Reduction Benefit (Current Cost/Losses Avoided):	Reduce risk of injuries, fatalities and damages through education and awareness.
Type of Action (Local Plans and Regulations, Structure and Infrastructure projects, Natural System Protection, or Education and Awareness)	

MITIGATION ACTION DETAILS	
Hazard(s) Addressed:	Flood
Effect on New/Existing Buildings:	N/A
Priority (High, Moderate, Low):	High
Estimated Cost:	\$10,000
Potential Funding Sources:	Local Funds, State and Federal Grants
Lead Agency/Department Responsible:	Local Floodplain Administrator
Implementation Schedule:	Within 12 months of plan adoption
Incorporation into Existing Plans:	N/A

COMMENTS			

	Town of Lakeside City – Action #48
Proposed Action:	Provide how-to information to residents for installing backflow valves to prevent reverse-flow floods.
BACKGROUND INFORMATION	•
Jurisdiction/Location:	Community-wide
Risk Reduction Benefit (Cur Cost/Losses Avoided):	Reduce damage impact on residents after a flood event; Reduce risk of sewage back-up in structures; Reduce risk of injury or illness to residents.
Type of Action (Local Plans Regulations, Structure and Infrastructure projects, Natural System Protection Education and Awareness)	ture

MITIGATION ACTION DETAILS				
Hazard(s) Addressed:	Flood			
Effect on New/Existing Buildings:	Reduce risk to new and existing structures and infrastructure			
Priority (High, Moderate, Low):	High			
Estimated Cost:	\$2,000			
Potential Funding Sources:	Local Funds (staff time)			
Lead Agency/Department Responsible:	Local Floodplain Administrator			
Implementation Schedule:	Within 12 months of plan adoption			
Incorporation into Existing Plans:	N/A			

COMMENTS		

	Town of Lakeside City – Action #49
Proposed Action:	Increase drainage capacity; Add stormwater detention and/or retention basins as deemed necessary to reduce flood risk.
BACKGROUND INFORMATION	
Jurisdiction/Location:	Community-wide
Risk Reduction Benefit (Cu Cost/Losses Avoided):	Reduce flood risk through improved drainage capacity; Reduce risk of damages and injuries; Reduce emergency response demands.
Type of Action (Local Plans Regulations, Structure and Infrastructure projects, Natural System Protection Education and Awareness)	cture

MITIGATION ACTION DETAILS	
Hazard(s) Addressed:	Flood
Effect on New/Existing Buildings:	Reduce risk to new and existing structures and infrastructure
Priority (High, Moderate, Low):	Moderate
Estimated Cost:	\$10,000,000
Potential Funding Sources:	Local Funds, HMGP, CDBG, State and Federal Grants
Lead Agency/Department Responsible:	Local Floodplain Administrator
Implementation Schedule:	Within 24-48 months of plan adoption
Incorporation into Existing Plans:	N/A

COMMENTS			

	Town of Lakeside City – Action #50
Proposed Action:	Retain and maintain natural vegetation in stormwater channels.
BACKGROUND INFORMATION	
Jurisdiction/Location:	Community-wide
Risk Reduction Benefit (Current Cost/Losses Avoided):	Reduce risk of flood damages due to erosion or scour during flood events.
Type of Action (Local Plans and Regulations, Structure and Infrastructure projects, Natural System Protection, or Education and Awareness)	·

MITIGATION ACTION DETAILS			
Hazard(s) Addressed:	Flood		
Effect on New/Existing Buildings:	Reduce risk to new and existing structures and infrastructure		
Priority (High, Moderate, Low):	High		
Estimated Cost:	\$5,000		
Potential Funding Sources:	Local Funds (staff time)		
Lead Agency/Department Responsible:	Local Floodplain Administrator		
Implementation Schedule:	Within 12 months of plan adoption		
Incorporation into Existing Plans:	Flood Damage Prevention Ordinance, Local Ordinance		

COMMENTS			

	Town of Lakeside City – Action #51
Proposed Action:	Implement stream restoration / channelization program to ensure adequate drainage / diversion of stormwater.
BACKGROUND INFORMATION	
Jurisdiction/Location:	Community-wide
Risk Reduction Benefit (Current Cost/Losses Avoided):	Reduce risk of flood damages through improved drainage capacity / stormwater diversion; Reduce risk of injuries to citizens; Reduce burden on emergency services during and after a flood event.
Type of Action (Local Plans and Regulations, Structure and Infrastructure projects, Natural System Protection, or Education and Awareness)	

MITIGATION ACTION DETAILS			
Hazard(s) Addressed:	Flood		
Effect on New/Existing Buildings:	Reduce risk to new and existing structures and infrastructure		
Priority (High, Moderate, Low):	Moderate		
Estimated Cost:	\$3,000,000		
Potential Funding Sources:	Local Funds, State and Federal Grants		
Lead Agency/Department Responsible:	Local Floodplain Administrator		
Implementation Schedule:	Within 24 months of plan adoption		
Incorporation into Existing Plans:	N/A		

COMMENTS		

		Town of Lakeside City – Action #52	
Propos	ed Action:	Flood-proof sewage treatment plants in flood haz / low-lying areas.	
BACKG	ROUND INFORMATION		
Jurisdie	ction/Location:	Community-wide	
	Reduction Benefit (Current osses Avoided):	Reduce risk of flood water contamination; Reduce risk of surface water infiltration and sewage backup; Ensure continuity of critical services.	
Regulat projects	of Action (Local Plans and tions, Structure and Infrastructure s, Natural System Protection, or on and Awareness)		

MITIGATION ACTION DETAILS			
Hazard(s) Addressed:	Flood		
Effect on New/Existing Buildings:	Reduce risk to new and existing structures and infrastructure		
Priority (High, Moderate, Low):	Moderate		
Estimated Cost:	\$250,000		
Potential Funding Sources:	Local Funds, State and Federal Grants		
Lead Agency/Department Responsible:	Local Floodplain Administrator		
Implementation Schedule:	Within 24 months of plan adoption		
Incorporation into Existing Plans:	Wastewater Management Plan		

COMMENTS			

	Town of Lakeside City – Action #53	
Proposed Action:	Adopt regulations to limit amount of impervious covin conjunction with new development.	
BACKGROUND INFORMATION		
Jurisdiction/Location:	Community-wide	
Risk Reduction Benefit (Current Cost/Losses Avoided):	Reduce flood damages and risk of injuries or fatalities through regulated development; Reduce the amount of stormwater runoff in densely developed areas during flood events; Reduce the risk of downstream flooding.	
Type of Action (Local Plans and Regulations, Structure and Infrastructure projects, Natural System Protection, or Education and Awareness)	,	

MITIGATION ACTION DETAILS				
Hazard(s) Addressed:	Flood			
Effect on New/Existing Buildings:	Reduce risk to new and existing structures and infrastructure			
Priority (High, Moderate, Low):	High			
Estimated Cost:	\$5,000			
Potential Funding Sources:	Local Funds (staff time)			
Lead Agency/Department Responsible:	Local Floodplain Administrator			
Implementation Schedule:	Within 12 months of plan adoption			
Incorporation into Existing Plans:	Flood Damage Prevention Ordinance			

COMMENTS			

	Town of Lakeside City – Action #54		
Proposed Action:	Acquire and preserve open spaces adjacent to floodplain areas.		
BACKGROUND INFORMATION			
Jurisdiction/Location:	Community-wide flood risk fringe areas		
Risk Reduction Benefit (Current Cost/Losses Avoided):	Reduce flood risk to structures and infrastructure in and near the floodplain; Reduce downstream impacts associated with development in the floodplain; Reduce risk of injuries to citizens; Reduce burden on emergency services during and after a flood event.		
Type of Action (Local Plans and Regulations, Structure and Infrastructure projects, Natural System Protection, or Education and Awareness)	·		

MITIGATION ACTION DETAILS			
Hazard(s) Addressed:	Flood		
Effect on New/Existing Buildings:	Reduce risk to new and existing structures and infrastructure		
Priority (High, Moderate, Low):	Moderate		
Estimated Cost:	\$1,000,000		
Potential Funding Sources:	Local Funds, State and Federal Grants		
Lead Agency/Department Responsible:	Local Floodplain Administrator		
Implementation Schedule:	Within 24 months of plan adoption		
Incorporation into Existing Plans:	Floodplain Management Plan		

COMMENTS		

	Town of Lakeside City – Action #55
Proposed Action:	Conduct public education program on fire risks and wildland fire mitigation, with the assistance of the Texas Forest Service.
BACKGROUND INFORMATION	•
Jurisdiction/Location:	Community-wide
Risk Reduction Benefit (C Cost/Losses Avoided):	Reduce risk and spread of wildfires through education and awareness programs; Reduce risk of damages and injuries.
Type of Action (Local Plans Regulations, Structure and Infrastr projects, Natural System Protecti Education and Awareness)	ucture

MITIGATION ACTION DETAILS			
Hazard(s) Addressed:	Wildfire		
Effect on New/Existing Buildings:	N/A		
Priority (High, Moderate, Low):	High		
Estimated Cost:	\$10,000		
Potential Funding Sources:	Local Funds, State and Federal Grants		
Lead Agency/Department Responsible:	Emergency Manager		
Implementation Schedule:	Within 12 months of plan adoption		
Incorporation into Existing Plans:	N/A		

COMMENTS		

Proposed Action:	Town of Lakeside City – Action #56 Work with state and local agencies to determine locations to reduce fuel on public and private lands. Implement fuels reduction program.
BACKGROUND INFORMATION	
Jurisdiction/Location:	Community-wide
Risk Reduction Benefit (Current Cost/Losses Avoided):	Reduce risk of wildfires and the spread of wildfire through targeted fuels reduction program.
Type of Action (Local Plans and Regulations, Structure and Infrastructure projects, Natural System Protection, or Education and Awareness)	

MITIGATION ACTION DETAILS			
Hazard(s) Addressed:	Wildfire		
Effect on New/Existing Buildings:	Reduce risk to new and existing structures and infrastructure		
Priority (High, Moderate, Low):	Moderate		
Estimated Cost:	\$500,000		
Potential Funding Sources:	Local Funds, State and Federal Grants		
Lead Agency/Department Responsible:	Fire Department		
Implementation Schedule:	Within 24 months of plan adoption		
Incorporation into Existing Plans:	N/A		

COMMENTS		

	Town of Lakeside City – Action #57
Proposed Action:	Adopt and implement routine fire hydrant maintenance plan.
BACKGROUND INFORMATION	1
Jurisdiction/Location:	Community-wide
Risk Reduction Benefit (Current Cost/Losses Avoided):	Reduce risk and spread of wildfires through routine maintenance of fire hydrants; Reduce risk of injury or damages.
Type of Action (Local Plans and Regulations, Structure and Infrastructure projects, Natural System Protection, of Education and Awareness)	

MITIGATION ACTION DETAILS			
Hazard(s) Addressed:	Wildfire		
Effect on New/Existing Buildings:	Reduce risk to new or existing structures and infrastructure		
Priority (High, Moderate, Low):	Moderate		
Estimated Cost:	\$5,000		
Potential Funding Sources:	Local Funds (staff time)		
Lead Agency/Department Responsible:	Fire Department		
Implementation Schedule:	Within 24 months of plan adoption		
Incorporation into Existing Plans:	N/A		

COMMENTS			

	Town of Lakeside City – Action #58
Proposed Action:	Cut firebreaks into public wooded areas according to risk factors.
BACKGROUND INFORMATION	
Jurisdiction/Location:	Community-wide
Risk Reduction Benefit (Current Cost/Losses Avoided):	Reduce risk of wildfires and the spread of wildfire through targeted firebreaks.
Type of Action (Local Plans and Regulations, Structure and Infrastructure projects, Natural System Protection, or Education and Awareness)	·

MITIGATION ACTION DETAILS			
Hazard(s) Addressed:	Wildfire		
Effect on New/Existing Buildings:	Reduce risk to new and existing structures and infrastructure		
Priority (High, Moderate, Low):	Moderate		
Estimated Cost:	\$500,000		
Potential Funding Sources:	Local Funds, State and Federal Grants		
Lead Agency/Department Responsible:	Fire Department		
Implementation Schedule:	Within 24 months of plan adoption		
Incorporation into Existing Plans:	N/A		

COMMENTS		

	Town of Lakeside City – Action #59
Proposed Action:	Allow no vegetation in easements or require fire-resistant landscaping.
BACKGROUND INFORMATION	
Jurisdiction/Location:	Community-wide
Risk Reduction Benefit (Current Cost/Losses Avoided):	Reduce risk of wildfires and the spread of wildfire through improved development practices and building requirements / restrictions.
Type of Action (Local Plans and Regulations, Structure and Infrastructure projects, Natural System Protection, or Education and Awareness)	

MITIGATION ACTION DETAILS			
Hazard(s) Addressed:	Wildfire		
Effect on New/Existing Buildings:	Reduce risk to new and existing structures and infrastructure		
Priority (High, Moderate, Low):	High		
Estimated Cost:	\$5,000		
Potential Funding Sources:	Local Funds (staff time)		
Lead Agency/Department Responsible:	City Administration		
Implementation Schedule:	Within 12 months of plan adoption		
Incorporation into Existing Plans:	Local Building Codes / Ordinances		

COMMENTS	

P	Proposed Action:	Town of Lakeside City – Action #60 Install a network of dry hydrants in stock ponds, creeks, and small lakes to increase the supply of water for fire protection.	
В	BACKGROUND INFORMATION		
J	lurisdiction/Location:	Community-wide	
1 - 1	Risk Reduction Benefit (Current Cost/Losses Avoided):	Reduce risk of wildfires and the spread of wildfire by increasing water access and firefighting capabilities.	
F p	Type of Action (Local Plans and Regulations, Structure and Infrastructure projects, Natural System Protection, or Education and Awareness)		

MITIGATION ACTION DETAILS		
Hazard(s) Addressed:	Wildfire	
Effect on New/Existing Buildings:	Reduce risk to existing structures and infrastructure	
Priority (High, Moderate, Low):	Moderate	
Estimated Cost:	\$500,000	
Potential Funding Sources:	Local Funds, State and Federal Grants	
Lead Agency/Department Responsible:	Public Works	
Implementation Schedule:	Within 24-36 months of plan adoption	
Incorporation into Existing Plans:	N/A	

COMMENTS		

	Town of Lakeside City – Action #61
Proposed Action:	Restrict hillside development in wildfire areas; Implement density and setback requirements for structures located in wildfire hazard areas.
BACKGROUND INFORMATION	
Jurisdiction/Location:	Community-wide
Risk Reduction Benefit (Current Cost/Losses Avoided):	Reduce risk of wildfires and the spread of wildfire through improved development practices and building requirements / restrictions.
Type of Action (Local Plans and Regulations, Structure and Infrastructure projects, Natural System Protection, or Education and Awareness)	

MITIGATION ACTION DETAILS				
Hazard(s) Addressed:	Wildfire			
Effect on New/Existing Buildings:	Reduce risk to new and existing structures and infrastructure			
Priority (High, Moderate, Low): High				
Estimated Cost: \$5,000				
Potential Funding Sources: Local Funds (staff time)				
Lead Agency/Department Responsible:	: City Administration			
Implementation Schedule:	Within 12 months of plan adoption			
Incorporation into Existing Plans:	Local Building Codes			

COMMENTS		

	Town of Lakeside City – Action #62
Proposed Action: BACKGROUND INFORMATION	Adopt construction regulations for fire-resistant roofing materials, smoke alarm systems, sprinkler systems, cisterns, escape roads, fuels management requirements, and boxing of eaves, overhangs, and decks; Require fire extinguishers for all homes and businesses; Require large side yards between adjacent buildings in residential and commercial areas.
Jurisdiction/Location:	Community-wide
ourisation/Location.	Community wide
Risk Reduction Benefit (Current	Reduce risk of wildfires and the spread of wildfire
Cost/Losses Avoided):	through improved construction practices and building requirements.
Type of Action (Local Plans and	Local Plans and Regulations
Regulations, Structure and Infrastructure	
projects, Natural System Protection, or Education and Awareness)	
Education and Awareness)	

MITIGATION ACTION DETAILS			
Hazard(s) Addressed:	Wildfire		
Effect on New/Existing Buildings:	Reduce risk to new and existing structures and infrastructure		
Priority (High, Moderate, Low):	High		
Estimated Cost:	\$5,000		
Potential Funding Sources:	Local Funds (staff time)		
Lead Agency/Department Responsible:	City Administration		
Implementation Schedule:	Within 12 months of plan adoption		
Incorporation into Existing Plans:	Local Building Codes		

COMMENTS		

	Town of Lakeside City – Action #63
Proposed Action:	Install fire danger rating / burn ban signs.
BACKGROUND INFORMATION	
Jurisdiction/Location:	Community-wide
Risk Reduction Benefit (Current Cost/Losses Avoided):	Reduce risk and spread of wildfires through education and awareness programs; Reduce risk of damages and injuries.
Type of Action (Local Plans and Regulations, Structure and Infrastructure projects, Natural System Protection, or Education and Awareness)	

MITIGATION ACTION DETAILS		
Hazard(s) Addressed:	Wildfire	
Effect on New/Existing Buildings:	N/A	
Priority (High, Moderate, Low):	High	
Estimated Cost:	\$5,000	
Potential Funding Sources:	Local Funds, State and Federal Grants	
Lead Agency/Department Responsible:	Public Works	
Implementation Schedule:	Within 12 months of plan adoption	
Incorporation into Existing Plans:	N/A	

COMMENTS		

Proposed Action:	Town of Lakeside City – Action #64 Implement a community education program regarding fire dangers for identified risk areas; Distribute pamphlets through neighborhood associations or insert flyers in water bills to make
	residents aware of wildfire hazard areas and fire protection measures for homes and yards.
BACKGROUND INFORMATION	
Jurisdiction/Location:	Community-wide
Risk Reduction Benefit (Current Cost/Losses Avoided):	Reduce risk and spread of wildfires through education and awareness programs; Reduce risk of damages and injuries.
Type of Action (Local Plans and Regulations, Structure and Infrastructure projects, Natural System Protection, or Education and Awareness)	

MITIGATION ACTION DETAILS	
Hazard(s) Addressed:	Wildfire
Effect on New/Existing Buildings:	N/A
Priority (High, Moderate, Low):	High
Estimated Cost:	\$5,000
Potential Funding Sources:	Local Funds, State and Federal Grants
Lead Agency/Department Responsible:	Emergency Manager
Implementation Schedule:	Within 12 months of plan adoption
Incorporation into Existing Plans:	N/A

COMMENTS			

	Town of Lakeside City – Action #65
Proposed Action:	Install warning signs at hazardous bridges and roadways subject to ice.
BACKGROUND INFORMATION	
Jurisdiction/Location:	Community-wide
Risk Reduction Benefit (Current Cost/Losses Avoided):	Reduce risk of damages and injuries on roadways and bridges during winter storm events through education and awareness programs; Reduce demand on emergency response during winter storms.
Type of Action (Local Plans and Regulations, Structure and Infrastructure projects, Natural System Protection, or Education and Awareness)	

MITIGATION ACTION DETAILS			
Hazard(s) Addressed:	Winter Storm		
Effect on New/Existing Buildings:	N/A		
Priority (High, Moderate, Low):	High		
Estimated Cost:	\$10,000		
Potential Funding Sources:	Local Funds, State and Federal Grants		
Lead Agency/Department Responsible:	Public Works		
Implementation Schedule:	Within 12 months of plan adoption		
Incorporation into Existing Plans:	N/A		

COMMENTS		

Proposed Action:	Town of Lakeside City – Action #66 Educate citizens on mitigation measures to prevent frozen pipes; Educate homeowners on carbon monoxide monitors / alarms.
BACKGROUND INFORMATION	
Jurisdiction/Location:	Community-wide
Risk Reduction Benefit (Current Cost/Losses Avoided):	Reduce risk of damages and injuries through mitigation education and awareness.
Type of Action (Local Plans and Regulations, Structure and Infrastructure projects, Natural System Protection, or Education and Awareness)	

MITIGATION ACTION DETAILS	
Hazard(s) Addressed:	Winter Storm
Effect on New/Existing Buildings:	N/A
Priority (High, Moderate, Low):	Moderate
Estimated Cost:	\$5,000
Potential Funding Sources:	Local Funds, State and Federal Grants
Lead Agency/Department Responsible:	Emergency Manager
Implementation Schedule:	Within 24-36 months of plan adoption
Incorporation into Existing Plans:	N/A

COMMENTS			

		Town of Lakeside City – Action #67
Proposed Action:		Adopt and implement program to insulate outdoor pipes at public buildings.
BACKGROUND INFORM	MATION	
Jurisdiction/Location:		Community public facilities
Risk Reduction Bell Cost/Losses Avoided):	nefit (Current	Reduce risk of damages at public buildings resulting from freezing temperatures; Ensure continuity of public services.
	nd Infrastructure n Protection, or	Structure and Infrastructure Local Plans and Regulations

MITIGATION ACTION DETAILS	
Hazard(s) Addressed:	Winter Storm
Effect on New/Existing Buildings:	Reduce risk to existing structures
Priority (High, Moderate, Low):	Moderate
Estimated Cost:	\$10,000
Potential Funding Sources:	Local Funds, State and Federal Grants
Lead Agency/Department Responsible:	City Administration
Implementation Schedule:	Within 24 months of plan adoption
Incorporation into Existing Plans:	Local Building Codes / Ordinances

COMMENTS			

	Town of Lakeside City – Action #68
Proposed Action:	Add building insulation to walls and attics and wrap / insulate pipes at public facilities.
BACKGROUND INFORMATION	
Jurisdiction/Location:	Community public facilities
Risk Reduction Benefit (Current Cost/Losses Avoided):	Reduce risk of damages at public buildings resulting from freezing temperatures; Reduce energy consumption and costs during extreme temperatures.
Type of Action (Local Plans and Regulations, Structure and Infrastructure projects, Natural System Protection, or Education and Awareness)	

MITIGATION ACTION DETAILS	
Hazard(s) Addressed:	Winter Storm
Effect on New/Existing Buildings:	Reduce risk to existing structures
Priority (High, Moderate, Low):	Moderate
Estimated Cost:	\$250,000
Potential Funding Sources:	Local Funds, State and Federal Grants
Lead Agency/Department Responsible:	Public Works
Implementation Schedule:	Within 24 months of plan adoption
Incorporation into Existing Plans:	N/A

COMMENTS		

TOWN OF MEGARGEL

Proposed Action:	Town of Megargel – Action #1 Implement education and awareness program utilizing media, social media, bulletins, flyers, etc. to educate citizens of hazards that can threaten the area and mitigation measures to reduce injuries, fatalities, and property damages.
BACKGROUND INFORMATION	I 0
Jurisdiction/Location:	Community-wide
Risk Reduction Benefit (Current Cost/Losses Avoided):	Promote hazard awareness and protect citizens from potential injuries and damages.
Type of Action (Local Plans and Regulations, Structure and Infrastructure projects, Natural System Protection, or Education and Awareness)	

MITIGATION ACTION DETAILS	
Hazard(s) Addressed:	Drought, Earthquake, Extreme Heat, Flood, Hail, Lightning, Thunderstorm Wind, Tornado, Wildfire, Winter Storm
Effect on New/Existing Buildings:	N/A
Priority (High, Moderate, Low):	High
Estimated Cost:	\$5,000
Potential Funding Sources:	Local Funds (staff time), State and Federal Grants
Lead Agency/Department Responsible:	Emergency Manager
Implementation Schedule:	Within 12 months of plan adoption
Incorporation into Existing Plans:	N/A

COMMENTS			

	Town of Megargel – Action #2	
Proposed Action:	Acquire and distribute NOAA weather radios.	
BACKGROUND INFORMATION		
Jurisdiction/Location:	Community critical facilities	
Risk Reduction Benefit (Current Cost/Losses Avoided):	Reduce risk to citizens through improved communications and early warning.	
Type of Action (Local Plans and Regulations, Structure and Infrastructure projects, Natural System Protection, or Education and Awareness)		

MITIGATION ACTION DETAILS			
Hazard(s) Addressed:	Earthquake, Extreme Heat, Flood, Hail, Lightning, Thunderstorm Wind, Tornado, Wildfire, Winter Storm		
Effect on New/Existing Buildings:	N/A		
Priority (High, Moderate, Low):	Moderate		
Estimated Cost:	\$50,000		
Potential Funding Sources:	Local Funds, State and Federal Grants		
Lead Agency/Department Responsible:	Emergency Manager		
Implementation Schedule:	Within 24 months of plan adoption		
Incorporation into Existing Plans:	Emergency Management Plan		

COMMENTS			

	Town of Megargel – Action #3
Proposed Action:	Acquire and install generators with hard wired quick connections at all critical facilities.
BACKGROUND INFORMATION	
Jurisdiction/Location:	Community critical facilities
Risk Reduction Benefit (Current Cost/Losses Avoided):	Provide power for critical facilities during power outages and ensure continuity of critical services.
Type of Action (Local Plans and Regulations, Structure and Infrastructure projects, Natural System Protection, or Education and Awareness)	

MITIGATION ACTION DETAILS			
Hazard(s) Addressed:	Earthquake, Extreme Heat, Flood, Hail, Lightning, Thunderstorm Wind, Tornado, Wildfire, Winter Storm		
Effect on New/Existing Buildings:	N/A		
Priority (High, Moderate, Low):	High		
Estimated Cost:	\$1,000,000		
Potential Funding Sources:	Local Funds, State and Federal Grants		
Lead Agency/Department Responsible:	Emergency Manager		
Implementation Schedule:	Within 12-24 months of plan adoption		
Incorporation into Existing Plans:	Emergency Management Plan		

COMMENTS	

	Town of Megargel – Action #4
Proposed Action:	Equip sewer manholes with watertight covers and inflow guards.
BACKGROUND INFORMATION	
Jurisdiction/Location:	Community-wide
Risk Reduction Benefit (Current Cost/Losses Avoided):	Reduce risk of flood water contamination; Reduce risk of surface water infiltration and sewage backup; Ensure continuity of critical services.
Type of Action (Local Plans and Regulations, Structure and Infrastructure projects, Natural System Protection, or Education and Awareness)	

MITIGATION ACTION DETAILS		
Hazard(s) Addressed:	Flood	
Effect on New/Existing Buildings:	Reduce risk to new and existing structures and infrastructure	
Priority (High, Moderate, Low):	High	
Estimated Cost:	\$100,000	
Potential Funding Sources:	Local Funds, State and Federal Grants	
Lead Agency/Department Responsible:	Local Floodplain Administrator	
Implementation Schedule:	Within 12 months of plan adoption	
Incorporation into Existing Plans:	Wastewater Management Plan	

COMMENTS		

		Town of Megargel – Action #5
Proposed Action:		Upgrade undersized stormwater drains and culverts.
BACKGROUND INFORMAT	ION	
Jurisdiction/Location:		Community-wide drainage system
Risk Reduction Benefit Cost/Losses Avoided):	: (Current	Reduce risk of flood damages through improved drainage capacity; Reduce risk of injuries to citizens; Reduce burden on emergency services during and after a flood event.
Type of Action (Local Regulations, Structure and In projects, Natural System Pr Education and Awareness)	frastructure	Structure and Infrastructure

MITIGATION ACTION DETAILS			
Hazard(s) Addressed:	Flood		
Effect on New/Existing Buildings:	Reduce risk to new and existing structures and infrastructure		
Priority (High, Moderate, Low):	Moderate		
Estimated Cost:	\$3,000,000		
Potential Funding Sources:	Local Funds, State and Federal Grants		
Lead Agency/Department Responsible:	Local Floodplain Administrator		
Implementation Schedule:	Within 24 months of plan adoption		
Incorporation into Existing Plans:	Floodplain Management Plan		

COMMENTS		

	Town of Megargel – Action #6
Proposed Action:	Flood-proof sewage treatment plants in flood hazard / low-lying areas.
BACKGROUND INFORMATION	
Jurisdiction/Location:	Community-wide sewage treatment plants
Risk Reduction Benefit (Current Cost/Losses Avoided):	Reduce risk of flood water contamination; Reduce risk of surface water infiltration and sewage backup; Ensure continuity of critical services.
Type of Action (Local Plans and Regulations, Structure and Infrastructure projects, Natural System Protection, or Education and Awareness)	

MITIGATION ACTION DETAILS			
Hazard(s) Addressed:	Flood		
Effect on New/Existing Buildings:	Reduce risk to new and existing structures and infrastructure		
Priority (High, Moderate, Low):	Moderate		
Estimated Cost:	\$250,000		
Potential Funding Sources:	Local Funds, State and Federal Grants		
Lead Agency/Department Responsible:	Local Floodplain Administrator		
Implementation Schedule:	Within 24 months of plan adoption		
Incorporation into Existing Plans:	Wastewater Management Plan		

COMMENTS		

Proposed Action:	Town of Megargel – Action #7 Conduct public education program on fire risks and wildland fire mitigation, with the assistance of the Texas Forest Service.
BACKGROUND INFORMATION Jurisdiction/Location:	Community-wide
Risk Reduction Benefit (Current Cost/Losses Avoided):	Reduce risk and spread of wildfires through education and awareness programs; Reduce risk of damages and injuries.
Type of Action (Local Plans and Regulations, Structure and Infrastructure projects, Natural System Protection, or Education and Awareness)	

MITIGATION ACTION DETAILS	
Hazard(s) Addressed:	Wildfire
Effect on New/Existing Buildings:	N/A
Priority (High, Moderate, Low):	High
Estimated Cost:	\$10,000
Potential Funding Sources:	Local Funds, State and Federal Grants
Lead Agency/Department Responsible:	Emergency Manager
Implementation Schedule:	Within 12 months of plan adoption
Incorporation into Existing Plans:	N/A

COMMENTS		

	Town of Megargel – Action #8
Proposed Action:	Adopt and implement routine fire hydrant maintenance plan.
BACKGROUND INFORMATION	
Jurisdiction/Location:	Community-wide
Risk Reduction Benefit (Current Cost/Losses Avoided):	Reduce risk and spread of wildfires through routine maintenance of fire hydrants; Reduce risk of injury or damages.
Type of Action (Local Plans and Regulations, Structure and Infrastructure projects, Natural System Protection, or Education and Awareness)	Ğ

MITIGATION ACTION DETAILS	
Hazard(s) Addressed:	Wildfire
Effect on New/Existing Buildings:	Reduce risk to new or existing structures and infrastructure
Priority (High, Moderate, Low):	Moderate
Estimated Cost:	\$5,000
Potential Funding Sources:	Local Funds (staff time)
Lead Agency/Department Responsible:	City Administration
Implementation Schedule:	Within 24 months of plan adoption
Incorporation into Existing Plans:	N/A

COMMENTS		

Proposed	Action:	Town of Megargel – Action #9 Install a network of dry hydrants in stock ponds, creeks, and small lakes to increase the supply of water for fire protection.
BACKGRO	OUND INFORMATION	
Jurisdictio	on/Location:	Community-wide
	duction Benefit (Current es Avoided):	Reduce risk of wildfires and the spread of wildfire by increasing water access and firefighting capabilities.
Regulations projects, N	Action (Local Plans and s, Structure and Infrastructure latural System Protection, or and Awareness)	

MITIGATION ACTION DETAILS	
Hazard(s) Addressed:	Wildfire
Effect on New/Existing Buildings:	Reduce risk to existing structures and infrastructure
Priority (High, Moderate, Low):	Moderate
Estimated Cost:	\$500,000
Potential Funding Sources:	Local Funds, State and Federal Grants
Lead Agency/Department Responsible:	Public Works
Implementation Schedule:	Within 24-36 months of plan adoption
Incorporation into Existing Plans:	N/A

COMMENTS		

	Town of Megargel – Action #10
Proposed Action:	Implement a community education program regarding fire dangers for identified risk areas; Distribute pamphlets through neighborhood associations or insert flyers in water bills to make residents aware of wildfire hazard areas and fire protection measures for homes and yards.
BACKGROUND INFORMATION	
Jurisdiction/Location:	Community-wide
Risk Reduction Benefit (Current	Reduce risk and spread of wildfires though education
Cost/Losses Avoided):	and awareness programs; Reduce risk of damages and injuries.
Type of Action (Local Plans and	Education and Awareness
Regulations, Structure and Infrastructure projects, Natural System Protection, or Education and Awareness)	

MITIGATION ACTION DETAILS	
Hazard(s) Addressed:	Wildfire
Effect on New/Existing Buildings:	N/A
Priority (High, Moderate, Low):	High
Estimated Cost:	\$5,000
Potential Funding Sources:	Local Funds, State and Federal Grants
Lead Agency/Department Responsible:	Fire Chief
Implementation Schedule:	Within 12 months of plan adoption
Incorporation into Existing Plans:	N/A

COMMENTS		

Proposed Action:	Town of Megargel – Action #11 Educate citizens on mitigation measures to prevent frozen pipes; Educate homeowners on carbon monoxide monitors / alarms.
BACKGROUND INFORMATION	
Jurisdiction/Location:	Community-wide
Risk Reduction Benefit (Current Cost/Losses Avoided):	Reduce risk of damages and injuries through mitigation education and awareness.
Type of Action (Local Plans and Regulations, Structure and Infrastructure projects, Natural System Protection, or Education and Awareness)	

MITIGATION ACTION DETAILS	
Hazard(s) Addressed:	Winter Storm
Effect on New/Existing Buildings:	N/A
Priority (High, Moderate, Low):	Moderate
Estimated Cost:	\$5,000
Potential Funding Sources:	Local Funds, State and Federal Grants
Lead Agency/Department Responsible:	Emergency Manager
Implementation Schedule:	Within 24-36 months of plan adoption
Incorporation into Existing Plans:	N/A

CITY OF SCOTLAND

Proposed Action:	City of Scotland – Action #1 Implement education and awareness program utilizing media, social media, bulletins, flyers, etc. to educate citizens of hazards that can threaten the area and mitigation measures to reduce injuries, fatalities, and property damages.
BACKGROUND INFORMATION	
Jurisdiction/Location:	Community-wide
Risk Reduction Benefit (Current Cost/Losses Avoided):	Promote hazard awareness and protect citizens from potential injuries and damages.
Type of Action (Local Plans and Regulations, Structure and Infrastructure projects, Natural System Protection, or Education and Awareness)	

MITIGATION ACTION DETAILS	
Hazard(s) Addressed:	Drought, Earthquake, Extreme Heat, Flood, Hail, Lightning, Thunderstorm Wind, Tornado, Wildfire, Winter Storm
Effect on New/Existing Buildings:	N/A
Priority (High, Moderate, Low):	High
Estimated Cost:	\$3,000
Potential Funding Sources:	Local Funds (staff time), State and Federal Grants
Lead Agency/Department Responsible:	Emergency Manager
Implementation Schedule:	Within 24 months of plan adoption
Incorporation into Existing Plans:	N/A

COMMENTS		

		City of Scotland – Action #2
Proposed	Action:	Acquire and install generators with hard wired quick connections at all critical facilities.
BACKGRO	OUND INFORMATION	
Jurisdiction	on/Location:	Community critical facilities
	eduction Benefit (Current es Avoided):	Provide power for critical facilities during power outages and ensure continuity of critical services.
Regulation projects, N	Action (Local Plans and ns, Structure and Infrastructure Natural System Protection, or and Awareness)	

MITIGATION ACTION DETAILS			
Hazard(s) Addressed:	Earthquake, Extreme Heat, Flood, Hail, Lightning, Thunderstorm Wind, Tornado, Wildfire, Winter Storm		
Effect on New/Existing Buildings:	N/A		
Priority (High, Moderate, Low):	High		
Estimated Cost:	\$1,000,000		
Potential Funding Sources:	Local Funds, State and Federal Grants		
Lead Agency/Department Responsible:	City Engineer / City Administration		
Implementation Schedule:	Within 12-24 months of plan adoption		
Incorporation into Existing Plans:	N/A		

COMMENTS			

	City of Scotland – Action #3
Proposed Action:	Upgrade critical facilities to include drought mitigation measures protection such as drought tolerant landscaping, installation of a sprinkler system with regular watering schedule.
BACKGROUND INFORMATION	
Jurisdiction/Location:	Community-wide critical facilities
Risk Reduction Benefit (Current Cost/Losses Avoided):	Reduce damages at critical facilities.
Type of Action (Local Plans and Regulations, Structure and Infrastructure projects, Natural System Protection, or Education and Awareness)	

MITIGATION ACTION DETAILS	
Hazard(s) Addressed:	Drought
Effect on New/Existing Buildings:	Reduce risk to existing and future structures
Priority (High, Moderate, Low):	Moderate
Estimated Cost:	\$10,000
Potential Funding Sources:	Local Funds, State and Federal Grants
Lead Agency/Department Responsible:	City Engineer / City Administrator
Implementation Schedule:	Within 12-24 months of plan adoption
Incorporation into Existing Plans:	N/A

COMMENTS		

	City of Scotland – Action #4		
Proposed Action:	Harden / retrofit critical facilities to hazard-resistal levels.		
BACKGROUND INFORMATION			
Jurisdiction/Location:	Community critical facilities		
Risk Reduction Benefit (Current Cost/Losses Avoided):	Reduce damages at critical facilities; Ensure continuity of critical services during and after event; Reduce risk of injury to emergency and critical personnel.		
Type of Action (Local Plans and Regulations, Structure and Infrastructure projects, Natural System Protection, or Education and Awareness)			

MITIGATION ACTION DETAILS			
Hazard(s) Addressed:	Earthquake, Extreme Heat, Flood, Hail, Lightning, Thunderstorm Wind, Tornado, Wildfire, Winter Storm		
Effect on New/Existing Buildings:	Reduce risk to existing structures		
Priority (High, Moderate, Low):	High		
Estimated Cost:	\$1,000,000		
Potential Funding Sources:	Local Funds, State and Federal Grants		
Lead Agency/Department Responsible:	City Engineer / City Administrator		
Implementation Schedule:	Within 12-24 months of plan adoption		
Incorporation into Existing Plans:	N/A		

COMMENTS			

	City of Scotland – Action # 5
Proposed Action:	Acquire and distribute NOAA weather radios.
BACKGROUND INFORMATION	
Site and Location:	Community critical facilities
Risk Reduction Benefit (Current Cost/Losses Avoided):	Reduce risk to citizens through improved communications and early warning.
Type of Action: (Local Plans and Regulations, Structure and Infrastructure Projects, Natural Systems Protection, or Education and Awareness)	Education and Awareness

MITIGATION ACTION DETAILS			
Hazard(s) Addressed:	Earthquake, Extreme Heat, Flood, Hail, Lightning, Thunderstorm Wind, Tornado, Wildfire, Winter Storm		
Effect on new/existing buildings:	N/A		
Priority (High, Moderate, Low):	Moderate		
Estimated Cost:	\$50,000		
Potential Funding Sources:	Local Funds, State and Federal Grants		
Lead Agency/Department Responsible:	City Engineer / City Administrator		
Implementation Schedule:	Within 12-24 months of plan adoption		
Incorporation into Existing Plans:	N/A		

COMMENTS:			

	City of Scotland – Action # 6
Proposed Action:	Obtain certification in the National Weather Service StormReady Program.
BACKGROUND INFORMATION	
Site and Location:	Community critical facilities
Risk Reduction Benefit (Current	Reduce risk to citizens by educating the public or
Cost/Losses Avoided):	how to prepare for hazards and disasters.
Type of Action: (Local Plans and Regulations, Structure and Infrastructure	
Redulations Structure and intrastructure	
Projects, Natural Systems Protection, or	

MITIGATION ACTION DETAILS			
Hazard(s) Addressed:	Flood, Thunderstorm Wind, Winter Storm, Tornado,		
	Hail		
Effect on new/existing buildings:	N/A		
Priority (High, Moderate, Low):	Moderate		
Estimated Cost:	\$10,000		
Potential Funding Sources:	Local Funds (staff time), State and Federal Grants		
Lead Agency/Department Responsible:	City Engineer / City Administrator		
Implementation Schedule:	Within 12-24 months of plan adoption		
Incorporation into Existing Plans:	N/A		

COMMENTS:			

	City of Scotland – Action # 7
Proposed Action:	Adopt and implement a routine tree trimming program that clears tree limbs near power lines and/or hanging in right-of-way; Remove dead trees from right-of way and drainage systems on a scheduled basis.
BACKGROUND INFORMATION	
Site and Location:	Community-wide
Risk Reduction Benefit (Current Cost/Losses Avoided):	Reduce damages to infrastructure; Ensure continuity of services during and after event; Reduce damages associated with power outages; Reduce risk of injuries or fatalities to vulnerable populations.
Type of Action: (Local Plans and Regulations, Structure and Infrastructure Projects, Natural Systems Protection, or Education and Awareness)	

MITIGATION ACTION DETAILS			
Hazard(s) Addressed:	Flood, Thunderstorm Wind, Hail, Lightning, Tornado, Winter Storm, Wildfire		
Effect on new/existing buildings:	Reduce risk to existing and future structures		
Priority (High, Moderate, Low):	Moderate		
Estimated Cost:	\$100,000		
Potential Funding Sources:	Local Funds, State and Federal Grants		
Lead Agency/Department Responsible:	City Engineer / City Administrator		
Implementation Schedule:	Within 12-24 months of plan adoption		
Incorporation into Existing Plans:	N/A		

COMMENTS:			

Proposed Action:	City of Scotland – Action #8 Build safe room shelters at manufactured home parks so that all park residents can reach shelter in less than five minutes.
BACKGROUND INFORMATION	
Site and Location:	Community manufactured home parks
•	Reduce risk to citizens by providing shelter in high
Cost/Losses Avoided):	risk areas during extreme weather events.
Type of Action: (Local Plans and	Structure and Infrastructure
Regulations, Structure and Infrastructure	
Projects, Natural Systems Protection, or	
Education and Awareness)	

MITIGATION ACTION DETAILS			
Hazard(s) Addressed:	Tornado, Thunderstorm Wind		
Effect on new/existing buildings:	N/A		
Priority (High, Moderate, Low):	Low		
Estimated Cost:	\$500,000		
Potential Funding Sources:	Local Funds, State and Federal Grants		
Lead Agency/Department Responsible:	City Engineer / City Administrator		
Implementation Schedule:	Within 48 months of plan adoption		
Incorporation into Existing Plans:	N/A		

COMMENTS:			

	City of Scotland – Action # 9		
Proposed Action:	Evaluate access and road conditions for response vehicles. Develop and implement options to impresent access and/or add redundant access routes in his risk areas.		
BACKGROUND INFORMATION			
Site and Location:	Community-wide		
Risk Reduction Benefit (Current	Reduce risk and spread of wildfires through		
Cost/Losses Avoided):	maintained and redundant access routes in high risk areas; Improve response time for emergency services; Reduce risk of injury or damages; Provide additional ingress/egress routes through high risk areas to prevent loss of life and avoid rescue efforts.		
Type of Action: (Local Plans and	Structure and Infrastructure		
Regulations, Structure and Infrastructure			
Projects, Natural Systems Protection, or			
Education and Awareness)			

MITIGATION ACTION DETAILS			
Hazard(s) Addressed:	Wildfire, Flood		
Effect on new/existing buildings:	Reduce risk to new or existing structures and infrastructure		
Priority (High, Moderate, Low):	Moderate		
Estimated Cost:	\$500, 000		
Potential Funding Sources:	Local Funds, State and Federal Grants		
Lead Agency/Department Responsible:	City Engineer / City Administrator		
Implementation Schedule:	Within 12-24 months of plan adoption		
Incorporation into Existing Plans:	N/A		

COMMENTS:			

Proposed Action:	City of Scotland – Action # 10 Educate community on the dangers of low water crossings through the installation of warning signs and promotion of "Turn Around, Don't Drown" Program.
Site and Location:	Community-wide
Risk Reduction Benefit (Current Cost/Losses Avoided):	Reduce risk of injuries, fatalities and damages through education and awareness.
Type of Action: (Local Plans and Regulations, Structure and Infrastructure	
Projects, Natural Systems Protection, or Education and Awareness)	

MITIGATION ACTION DETAILS			
Hazard(s) Addressed:	Flood		
Effect on new/existing buildings:	N/A		
Priority (High, Moderate, Low):	High		
Estimated Cost:	\$10,000		
Potential Funding Sources:	Local Funds, State and Federal Grants		
Lead Agency/Department Responsible:	Floodplain Administrator		
Implementation Schedule:	Within 12 months of plan adoption		
Incorporation into Existing Plans:	N/A		

COMMENTS:		

	City of Scotland – Action # 11
Proposed Action:	Increase drainage capacity; add stormwater detention and/or retention basins as deemed necessary to reduce flood risk.
BACKGROUND INFORMATION	
Site and Location:	Community-wide
Risk Reduction Benefit (Current Cost/Losses Avoided):	Reduce flood risk through improved drainage capacity; Reduce risk of damages and injuries; Reduce emergency response demands.
Type of Action: (Local Plans and Regulations, Structure and Infrastructure Projects, Natural Systems Protection, or Education and Awareness)	

MITIGATION ACTION DETAILS			
Hazard(s) Addressed:	Flood		
Effect on new/existing buildings:	Reduce risk to new and existing structures and infrastructure		
Priority (High, Moderate, Low):	Moderate		
Estimated Cost:	\$10,000,000		
Potential Funding Sources:	Local Funds, HMGP, CDBG, Other State and Federal Grants		
Lead Agency/Department Responsible:	Floodplain Administrator		
Implementation Schedule:	Within 24-48 months of plan adoption		
Incorporation into Existing Plans:	N/A		

COMMENTS:			

	City of Scotland – Action # 12
Proposed Action:	Provide how-to information to residents for installing backflow valves to prevent reverse-flow floods.
BACKGROUND INFORMATION	
Site and Location:	Community-wide
Risk Reduction Benefit (Current Cost/Losses Avoided):	Reduce damage impact on residents after a flood event; Reduce risk of sewage back-up in structures; Reduce risk of injury or illness to residents.
Type of Action: (Local Plans and Regulations, Structure and Infrastructure Projects, Natural Systems Protection, or Education and Awareness)	

MITIGATION ACTION DETAILS	
Hazard(s) Addressed:	Flood
Effect on new/existing buildings:	Reduce risk to new and existing structures and infrastructure
Priority (High, Moderate, Low):	High
Estimated Cost:	\$2,000
Potential Funding Sources:	Local Funds (staff time)
Lead Agency/Department Responsible:	Floodplain Administrator
Implementation Schedule:	Within 12 months of plan adoption
Incorporation into Existing Plans:	N/A

COMMENTS:			

	City of Scotland – Action # 13
Proposed Action:	Implement stream restoration/channelization program to ensure adequate drainage/diversion of stormwater.
BACKGROUND INFORMATION	
Site and Location:	Community-wide
Risk Reduction Benefit (Current Cost/Losses Avoided):	Reduce risk of flood damages through improved drainage capacity/stormwater diversion; Reduce risk of injuries to citizens; Reduce burden on emergency services during and after a flood event.
Type of Action: (Local Plans and Regulations, Structure and Infrastructure Projects, Natural Systems Protection, or Education and Awareness)	

MITIGATION ACTION DETAILS		
Hazard(s) Addressed:	Flood	
Effect on new/existing buildings:	Reduce risk to new and existing structures and infrastructure	
Priority (High, Moderate, Low):	Moderate	
Estimated Cost:	\$3,000,000	
Potential Funding Sources:	Local Funds, State and Federal Grants	
Lead Agency/Department Responsible:	Floodplain Administrator	
Implementation Schedule:	Within 24 months of plan adoption	
Incorporation into Existing Plans:	N/A	

COMMENTS:			

	City of Scotland – Action # 14
Proposed Action:	Adopt and implement routine fire hydrant maintenance plan.
BACKGROUND INFORMATION	
Site and Location:	Community-wide
Risk Reduction Benefit (Current Cost/Losses Avoided):	Reduce risk and spread of wildfires through routine maintenance of fire hydrants; Reduce risk of injury or damages.
Type of Action: (Local Plans and Regulations, Structure and Infrastructure Projects, Natural Systems Protection, or Education and Awareness)	-

MITIGATION ACTION DETAILS			
Hazard(s) Addressed:	Wildfire		
Effect on new/existing buildings:	Reduce risk to new or existing structures and infrastructure		
Priority (High, Moderate, Low):	Moderate		
Estimated Cost:	\$5,000		
Potential Funding Sources:	Local Funds (staff time)		
Lead Agency/Department Responsible:	City Engineer / City Administrator		
Implementation Schedule:	Within 12-24 months of plan adoption		
Incorporation into Existing Plans:	N/A		

COMMENTS:		

	City of Scotland - Action #15
Proposed Action:	City of Scotland – Action # 15 Install fire danger rating/burn ban signs.
BACKGROUND INFORMATION	
Site and Location:	Community-wide
Risk Reduction Benefit (Current Cost/Losses Avoided):	Reduce risk and spread of wildfires through education and awareness programs; Reduce risk of damages and injuries.
Type of Action: (Local Plans and Regulations, Structure and Infrastructure Projects, Natural Systems Protection, or Education and Awareness)	
MITIGATION ACTION DETAILS	

MITIGATION ACTION DETAILS		
Hazard(s) Addressed:	Wildfire	
Effect on new/existing buildings:	N/A	
Priority (High, Moderate, Low):	High	
Estimated Cost:	\$5,000	
Potential Funding Sources:	Local Funds, State and Federal Grants	
Lead Agency/Department Responsible:	City Engineer / City Administrator	
Implementation Schedule:	Within 12-24 months of plan adoption	
Incorporation into Existing Plans:	N/A	

COMMENTS:		

	City of Scotland – Action # 16
Proposed Action:	Implement a community education program regarding fire dangers for identified risk areas; Distribute pamphlets through neighborhood associations or insert flyers in water bills to make residents aware of wildfire hazard areas and fire protection measures for homes and yards.
BACKGROUND INFORMATION	
Site and Location:	Community-wide
Risk Reduction Benefit (Current Cost/Losses Avoided):	Reduce risk and spread of wildfires through education and awareness programs; Reduce risk of damages and injuries.
Type of Action: (Local Plans and Regulations, Structure and Infrastructure Projects, Natural Systems Protection, or Education and Awareness)	

MITIGATION ACTION DETAILS		
Hazard(s) Addressed:	Wildfire	
Effect on new/existing buildings:	N/A	
Priority (High, Moderate, Low):	High	
Estimated Cost:	\$5,000	
Potential Funding Sources:	Local Funds, State and Federal Grants	
Lead Agency/Department Responsible:	City Engineer / City Administrator	
Implementation Schedule:	Within 12-24 months of plan adoption	
Incorporation into Existing Plans:	N/A	

COMMENTS:		

TOWN OF WINDTHORST

Proposed Action:	Town of Windthorst – Action #1 Implement education and awareness program utilizing media, social media, bulletins, flyers, etc. to educate citizens of hazards that can threaten the area and mitigation measures to reduce injuries, fatalities, and property damages.
BACKGROUND INFORMATION	
Jurisdiction/Location:	Community-wide
Risk Reduction Benefit (Current Cost/Losses Avoided):	Promote hazard awareness and protect citizens from potential injuries and damages.
Type of Action (Local Plans and Regulations, Structure and Infrastructure projects, Natural System Protection, or Education and Awareness)	

MITIGATION ACTION DETAILS	
Hazard(s) Addressed:	Drought, Earthquake, Extreme Heat, Flood, Hail, Lightning, Thunderstorm Wind, Tornado, Wildfire, Winter Storm
Effect on New/Existing Buildings:	N/A
Priority (High, Moderate, Low):	High
Estimated Cost:	\$3,000
Potential Funding Sources:	Local Funds (staff time), State and Federal Grants
Lead Agency/Department Responsible:	Emergency Manager
Implementation Schedule:	Within 24 months of plan adoption
Incorporation into Existing Plans:	N/A

COMMENTS			

	Town of Windthorst – Action #2
Proposed Action:	Acquire and install generators with hard wired quick connections at all critical facilities.
BACKGROUND INFORMATION	
Jurisdiction/Location:	Community critical facilities
Risk Reduction Benefit (Current Cost/Losses Avoided):	Provide power for critical facilities during power outages and ensure continuity of critical services.
Type of Action (Local Plans and Regulations, Structure and Infrastructure projects, Natural System Protection, or Education and Awareness)	

MITIGATION ACTION DETAILS			
Hazard(s) Addressed:	Earthquake, Extreme Heat, Flood, Hail, Lightning, Thunderstorm Wind, Tornado, Wildfire, Winter Storm		
Effect on New/Existing Buildings:	N/A		
Priority (High, Moderate, Low):	High		
Estimated Cost:	\$1,000,000		
Potential Funding Sources:	Local Funds, State and Federal Grants		
Lead Agency/Department Responsible:	City Engineer / City Administration		
Implementation Schedule:	Within 12-24 months of plan adoption		
Incorporation into Existing Plans:	Emergency Management Plan		

COMMENTS		

Proposed Action:	Town of Windthorst – Action #3 Upgrade critical facilities to include drought mitigation measures protection such as drought tolerant landscaping, installation of a sprinkler system with regular watering schedule.
BACKGROUND INFORMATION	
Jurisdiction/Location:	Community-wide critical facilities
Risk Reduction Benefit (Current Cost/Losses Avoided):	Reduce damages at critical facilities.
Type of Action (Local Plans and Regulations, Structure and Infrastructure projects, Natural System Protection, or Education and Awareness)	

MITIGATION ACTION DETAILS	
Hazard(s) Addressed:	Drought
Effect on New/Existing Buildings:	Reduce risk to existing and future structures
Priority (High, Moderate, Low):	Moderate
Estimated Cost:	\$10,000
Potential Funding Sources:	Local Funds, State and Federal Grants
Lead Agency/Department Responsible:	City Engineer / City Administrator
Implementation Schedule:	Within 12-24 months of plan adoption
Incorporation into Existing Plans:	N/A

COMMENTS			

	Town of Windthorst – Action #4
Proposed Action:	Harden / retrofit critical facilities to hazard-resistant levels.
BACKGROUND INFORMATION	
Jurisdiction/Location:	Community critical facilities
Risk Reduction Benefit (Current Cost/Losses Avoided):	Reduce damages at critical facilities; Ensure continuity of critical services during and after event; Reduce risk of injury to emergency and critical personnel.
Type of Action (Local Plans and Regulations, Structure and Infrastructure projects, Natural System Protection, or Education and Awareness)	

MITIGATION ACTION DETAILS			
Hazard(s) Addressed:	Earthquake, Extreme Heat, Flood, Hail, Lightning, Thunderstorm Wind, Tornado, Wildfire, Winter Storm		
Effect on New/Existing Buildings:	Reduce risk to existing structures		
Priority (High, Moderate, Low):	High		
Estimated Cost:	\$1,000,000		
Potential Funding Sources:	Local Funds, State and Federal Grants		
Lead Agency/Department Responsible:	City Engineer / City Administrator		
Implementation Schedule:	Within 12-24 months of plan adoption		
Incorporation into Existing Plans:	Emergency Management Plan		

COMMENTS			

NORTEX REGIONAL PLANNING COMMISSION

Proposed Action:	NRPC – Action #1 Public Awareness and Education of Vulnerable Population through creation of a database and alert system whereby public information protection actions can be disseminated.
BACKGROUND INFORMATION	
Jurisdiction/Location:	NRPC Planning Area
Risk Reduction Benefit (Current Cost/Losses Avoided):	Expedient access to and ability to communicate with those individuals, nursing homes, assisted living centers, hospitals and others who are most at risk during extreme hazard events.
Type of Action (Local Plans and Regulations, Structure and Infrastructure projects, Natural System Protection, or Education and Awareness)	

MITIGATION ACTION DETAILS	
Hazard(s) Addressed:	Extreme Heat, Flood, Winter Storm, Thunderstorm Wind, Tornado, Wildfire, Lightning, Hail
Effect on New/Existing Buildings:	N/A
Priority (High, Moderate, Low):	High
Estimated Cost:	\$50,000 - \$100,000
Potential Funding Sources:	Area Agency on Aging and Disabilities, Federal grants
Lead Agency/Department Responsible:	NRPC
Implementation Schedule:	Within 12 months of plan adoption pending available funding
Incorporation into Existing Plans:	Emergency Operations Plan

COMMENTS			

	NRPC - Action #2
Proposed Action:	Plan for future drought in the NRPC Planning Area by developing a drought emergency plan, developing criteria or triggers for drought-related actions, enact water conservation measures during drought conditions, and develop a drought communication plan and early warning system to facilitate timely communication of relevant information.
BACKGROUND INFORMATION	
Jurisdiction/Location:	NRPC Planning Area
Risk Reduction Benefit (Current Cost/Losses Avoided):	Reduction of risk due to drought for resident.
Type of Action (Local Plans and Regulations, Structure and Infrastructure projects, Natural System Protection, or Education and Awareness)	

MITIGATION ACTION DETAILS	
Hazard(s) Addressed:	Drought
Effect on New/Existing Buildings:	N/A
Priority (High, Moderate, Low):	High
Estimated Cost:	\$75,000 - \$100,000
Potential Funding Sources:	Federal Grants, local operating budgets
Lead Agency/Department Responsible:	NRPC
Implementation Schedule:	Within 12 months of plan adoption pending available funding
Incorporation into Existing Plans:	Local water plans and ordinances

COMMENTS	

	NRPC – Action #3
Proposed Action:	Facilitate use of all mass notification systems to notify and educate the public of impending hazardous events.
BACKGROUND INFORMATION	
Jurisdiction/Location:	NRPC Planning Area
Risk Reduction Benefit (Current Cost/Losses Avoided):	Reduce the loss of life and property as a result of a drought, extreme heat, flood, hurricane, lightning, thunderstorm wind, tornado, winter storm, or wildfire.
Type of Action (Local Plans and Regulations, Structure and Infrastructure projects, Natural System Protection, or Education and Awareness)	

MITIGATION ACTION DETAILS	
Hazard(s) Addressed:	Drought, Extreme Heat, Earthquake, Flood, Tornado, Wildfire, Thunderstorm Wind, Winter Storm, Lightning, Hail
Effect on New/Existing Buildings:	N/A
Priority (High, Moderate, Low):	High
Estimated Cost:	\$100,000
Potential Funding Sources:	Local Funding, Federal Grants
Lead Agency/Department Responsible:	NRPC
Implementation Schedule:	Within 12 months of plan adoption pending available funding
Incorporation into Existing Plans:	Emergency Operation Plans

COMMENTS		

Proposed Action:	NRPC – Action #4 Conduct flood insurance educational seminars for area realtors to increase their knowledge of National Flood Insurance Program (NFIP) and the benefits to homeowners in security flood insurance.
BACKGROUND INFORMATION	
Jurisdiction/Location:	NRPC Planning Area
Risk Reduction Benefit (Current Cost/Losses Avoided):	All homeowners in the NRPC Planning Area could benefit from owning flood insurance. Through education with realtors, who homeowners often turn to first for advice when purchasing a home, this important message could be conveyed and the public educated on the importance of flood insurance; whether or not a home is in the floodplain.
Type of Action (Local Plans and Regulations, Structure and Infrastructure projects, Natural System Protection, or Education and Awareness)	Education and Awareness

MITIGATION ACTION DETAILS	
Hazard(s) Addressed:	Flood
Effect on New/Existing Buildings:	N/A
Priority (High, Moderate, Low):	High
Estimated Cost:	\$20,000 - \$50,000
Potential Funding Sources:	HMGP, PDM, Local Funds, Other Federal Grants
Lead Agency/Department Responsible:	NRPC
Implementation Schedule:	Within 12 months of plan adoption pending available funding
Incorporation into Existing Plans:	N/A

COMMENTS

Additional Considerations:

The following STAPLEE criteria were evaluated on a scale of 1 to 5 indicating the extent to which this action satisfies each consideration. (1= Does Not Satisfy 3 = Moderately Satisfies 5 = Strongly Satisfies)

Socially Acceptable = 5; Technically Feasible = 5; Administratively Possible = 5; Politically Acceptable = 5; Legal = 5; Economically Sound = 5; and Environmentally Sound = 5

	NRPC - Action #5
Proposed Action:	Coordinate and implement a natural hazards public awareness campaign among the jurisdictions. Efforts may include flood awareness presentations, shelter-in-place presentations, evacuation maps, floodplain maps, mitigation damages, flood control projects, storm tracking maps, health and safety tips flyers, mitigation articles in local newspapers, and other such information as it
BACKGROUND INFORMATION	
Jurisdiction/Location:	NRPC Planning Area
Risk Reduction Benefit (Current Cost/Losses Avoided):	Reduce damages to structures through mitigation education. Reduce risk of injury or loss of life to area residents.
Type of Action (Local Plans and Regulations, Structure and Infrastructure projects, Natural System Protection, or Education and Awareness)	

MITIGATION ACTION DETAILS		
Hazard(s) Addressed:	Drought, Extreme Heat, Hail, Flood, Winter Storm, Thunderstorm Wind, Tornado, Lightning, Wildfire	
Effect on New/Existing Buildings:	Reduce risk to existing structures through mitigation education and early preparation	
Priority (High, Moderate, Low):	High	
Estimated Cost:	\$25,000 - \$75,000	
Potential Funding Sources:	HMGP, PDM, Other Federal Grants, Local Funding	
Lead Agency/Department Responsible:	NRPC	
Implementation Schedule:	Within 12 months of plan adoption pending available funding	
Incorporation into Existing Plans:	Emergency Management Plan	

COMMENTS		

Proposed Action:	NRPC – Action #6 Continually review, revise, update, and systematically maintain floodplain data and maps of flood prone areas throughout the NRPC.
BACKGROUND INFORMATION	
Jurisdiction/Location:	NRPC Planning Area
Risk Reduction Benefit (Current Cost/Losses Avoided):	Reduce flood risk to structures through understanding risk and vulnerability.
Type of Action (Local Plans and Regulations, Structure and Infrastructure projects, Natural System Protection, or Education and Awareness)	, and the second

MITIGATION ACTION DETAILS		
Hazard(s) Addressed:	Flood	
Effect on New/Existing Buildings:	N/A	
Priority (High, Moderate, Low):	High	
Estimated Cost:	\$100,000 - \$500,000	
Potential Funding Sources:	HMGP, PDM	
Lead Agency/Department Responsible:	NRPC	
Implementation Schedule:	Within 12 months of plan adoption pending available funding	
Incorporation into Existing Plans:	Floodplain Ordinance	

COMMENTS		

	NRPC - Action #7
Proposed Action:	Acquire and install generator with permanent hard-wired quick connections to facility.
BACKGROUND INFORMATION	
Jurisdiction/Location:	NRPC facility
Risk Reduction Benefit (Current Cost/Losses Avoided):	Reduce damages at facility; ensure continuity of services during and after event; reduce risk of injury to personnel.
Type of Action (Local Plans and Regulations, Structure and Infrastructure projects, Natural System Protection, or Education and Awareness)	

MITIGATION ACTION DETAILS	MITIGATION ACTION DETAILS		
Hazard(s) Addressed:	Drought, Earthquake, Extreme Heat, Flood, Hail, Lightning, Thunderstorm Wind, Tornado, Wildfire, Winter Storm		
Effect on New/Existing Buildings:	N/A		
Priority (High, Moderate, Low):	Moderate		
Estimated Cost:	\$100,000		
Potential Funding Sources:	HMGP, PDM		
Lead Agency/Department Responsible:	NRPC		
Implementation Schedule:	Within 24 months of plan adoption pending available funding		
Incorporation into Existing Plans:	Continuity of Operations		

COMMENTS		

SECTION 18: PLAN MAINTENANCE

Plan Maintenance Procedures	1
ncorporation	1
Process of Incorporation	1
Monitoring and Evaluation	4
Monitoring	5
Evaluation	5
Jpdating	6
Plan Amendments	
Five (5) Year Review	6
Continued Public Involvement	7

PLAN MAINTENANCE PROCEDURES

The following is an explanation of how the participating jurisdictions within Archer County, and the general public will be involved in implementing, evaluating, and enhancing the Plan over time. When the plan is discussed in all maintenance procedures it includes mitigation actions and hazard assessments. The sustained hazard mitigation planning process consists of four main parts:

- Incorporation
- Monitoring and Evaluation
- Updating
- Continued Public Involvement

INCORPORATION

Participating jurisdictions within Archer County will be responsible for further development and implementation of mitigation actions. Each action has been assigned to a specific department within the participating jurisdictions. The following describes the process by which participating jurisdictions will incorporate elements of the mitigation plan into other planning mechanisms.

Process of Incorporation

Once the Plan is adopted, participating jurisdictions within Archer County will implement actions based on priority and the availability of funding. The Planning Area currently implements policies and programs to reduce loss to life and property from hazards. The mitigation actions developed for this Plan enhance this ongoing effort and will be implemented through other program mechanisms where possible.

The potential funding sources listed for each identified action may be used when the jurisdiction seeks funds to implement actions. An implementation time period or a specific implementation date has been assigned to each action as an incentive for completing each task and gauging whether actions are implemented in a timely manner.

Participating jurisdictions within Archer County will integrate implementation of their mitigation actions with other plans and policies such as construction standards and emergency management plans, and ensure that these actions, or proposed projects, are reflected in other planning efforts. Coordinating and integrating components of other plans and policies into goals and objectives of the Plan will further maximize funding and provide possible cost-sharing of key projects, thereby reducing loss of lives and property and mitigating hazards affecting the area.

Upon formal adoption of the Plan, planning team members from each participating jurisdiction will work to integrate the hazard mitigation strategies into other plans and codes as they are developed. Participating team members will conduct periodic reviews of plans and policies, once per year at a minimum, and analyze the need for amendments in light of the approved Plan. The planning team will review all comprehensive land use plans, capital improvement plans, annual budget reviews, emergency operations or management plans, transportation plans, and any building codes to guide and control development. Participating jurisdictions will ensure that capital improvement planning in the future will also contribute to the goals of this hazard mitigation Plan to reduce the long-term risk to life and property from all hazards. Within one year of formal adoption of the hazard mitigation Plan, existing planning mechanisms will be reviewed by each jurisdiction.

Archer County is committed to supporting the cities, communities, and participating jurisdictions as they implement their mitigation actions. Planning team members will review and revise, as necessary, the long-range goals and objectives in strategic plan and budgets to ensure that they are consistent with this mitigation action plan. Additionally, the Planning Area will work to advance the goals of this hazard mitigation plan through its routine, ongoing, long-range planning, budgeting, and work processes.

Table 18-1 identifies types of planning mechanisms and examples of methods for incorporating the Plan into other planning efforts. The team members, listed in Table 18-2 below, will be responsible for the review of these planning mechanisms and their incorporation of the plan, with the exception of the Floodplain Management Plans; the jurisdictions who have a Floodplain Administrator on staff will be responsible for incorporating the plan when floodplain management plans are updated or new plans are developed.

Table 18-1. Methods of Incorporation of the Plan

PLANNING MECHANISM	DEPARTMENT / TITLE RESPONSIBLE	INCORPORATION OF PLAN
Annual Budget Review	Archer County: Emergency Management Coordinator City of Holliday: Mayor Holliday ISD: Superintendent Town of Lakeside City: Mayor Town of Megargel: Mayor	Various departments and key personnel that participated in the planning process will review the Plan and mitigation actions therein when conducting their annual budget review. The planning team will recommend funding in the

PLANNING MECHANISM	DEPARTMENT / TITLE RESPONSIBLE	INCORPORATION OF PLAN
	City of Scotland: Mayor Town of Windthorst: Mayor	annual budget to be allocated as potential matching funds in accordance with grant applications sought and HMAP mitigation actions that will be undertaken, according to the implementation schedule of the specific action.
Capital Improvement Plans	Archer County: Emergency Management Coordinator Holliday ISD: Superintendent Town of Megargel: Mayor	Participating jurisdictions within Archer County have a Capital Improvement Plan (CIP) in place. Prior to any revisions to the CIP, County, City, Town departments and ISDs will review the risk assessment and mitigation strategy sections of the HMAP, as limiting public spending in hazardous zones is one of the most effective long-term mitigation actions available to local governments. The planning team will include information from the risk assessment in the updated plan and enhance identified projects to include mitigation elements where natural hazards pose a risk. The team will establish goals in the updated plan to site new projects outside of known hazard areas as identified in the HMAP when possible.
Comprehensive Plans	Holliday ISD: Superintendent	Since comprehensive plans involve developing a unified vision for a community, the mitigation vision and goals of the Plan will be reviewed and incorporated in the development or revision of a Comprehensive Plan.
Floodplain Management Plans	Archer County: Floodplain Administrator City of Holliday: Floodplain Administrator Holliday ISD: Superintendent Town of Lakeside City: Floodplain Administrator Town of Megargel: Mayor City of Scotland: Floodplain Administrator Town of Windthorst: Mayor	Floodplain management plans include preventative and corrective actions to address the flood hazard. Therefore, the actions for flooding, and information found in Section 13 of this Plan discussing the people and property at risk to flood, will be reviewed and revised when participating jurisdictions within Archer County update their management plans or develop new plans. The goals and objectives of the new or updated

PLANNING MECHANISM	DEPARTMENT / TITLE RESPONSIBLE	INCORPORATION OF PLAN
		plan will be developed to be consistent with the goals and objectives of the HMAP with regard to floodplain management.
Grant Applications	Archer County: Emergency Management Coordinator City of Holliday: Mayor Holliday ISD: Superintendent Town of Lakeside City: Mayor Town of Megargel: Mayor City of Scotland: Mayor Town of Windthorst: Mayor	The Plan will be evaluated by participating jurisdictions within Archer County when grant funding is sought for mitigation projects. If a project is not in the Plan Update, an amendment may be necessary to include the action in the Plan.
Regulatory Plans	Archer County: Emergency Management Coordinator Holliday ISD: Superintendent Town of Lakeside City: Mayor Town of Megargel: Mayor Town of Windthorst: Mayor	Currently, participating jurisdictions within Archer County have regulatory plans in place, such as Emergency Management Plans, Continuity of Operations Plans, Economic Development, and Evacuation Plans. The Plan will be consulted when County, City, Town departments and ISDs review or revise their current regulatory planning mechanisms, or in the development of regulatory plans that are not currently in place. The planning team will include information on natural hazards in the updated plan and enhance identified projects to include mitigation elements where natural hazards pose a risk. The planning team will work with local officials when building code or ordinance updates are in progress to ensure that development regulations include mitigation measures.

MONITORING AND EVALUATION

Periodic revisions of the Plan are required to ensure that goals, objectives, and mitigation actions are kept current. When the plan is discussed in these sections it includes the risk assessment and mitigation actions as a part of the monitoring, evaluating, updating and review process. Revisions may be required to ensure the Plan is in compliance with federal and state statutes and regulations. This section outlines the procedures for completing Plan revisions, updates, and review. Table 18-2 indicates the department and title of the party responsible for Plan monitoring, evaluating, updating, and review of the Plan.

Table 18-2. Team Members Responsible for Plan Monitoring, Evaluating, Updating, and Review of the Plan

JURISDICTION	TITLE	
Archer County	Emergency Management Coordinator	
City of Holliday	Mayor	
Holliday ISD	Superintendent	
Town of Lakeside City	Mayor	
Town of Megargel	Mayor	
City of Scotland	Mayor	
Town of Windthorst	Mayor	
NRPC	Emergency Planning Director	

Monitoring

Designated Planning Team members are responsible for monitoring, evaluating, updating, and reviewing the Plan, as shown in Table 18-2. Individuals holding the title listed in Table 18-2 will be responsible for monitoring the Plan on an annual basis. Plan monitoring includes reviewing and incorporating into the Plan other existing planning mechanisms that relate or support goals and objectives of the Plan; monitoring the incorporation of the Plan into future updates of other existing planning mechanisms as appropriate; reviewing mitigation actions submitted and coordinating with various County, City and Town departments, as well as ISDs to determine if mitigation actions need to be re-evaluated and updated; evaluating and updating the Plan as necessary; and monitoring plan maintenance to ensure that the process described is being followed, on an annual basis, throughout the planning process. The Planning Team will develop a brief report that identifies policies and actions in the plan that have been successfully implemented and any changes in the implementation process needed for continued success. A summary of meeting notes will report the particulars involved in developing an action into a project. In addition to the annual monitoring, the Plan will be similarly reviewed immediately after extreme weather events include but not limited to state and federally declared disasters.

Evaluation

As part of the evaluation process, the Planning Team will assess changes in risk; determine whether the implementation of mitigation actions is on schedule; determine whether there are any implementation problems, such as technical, political, legal, or coordination issues; and identify

changes in land development or programs that affect mitigation priorities for each respective department or organization.

The Planning Team will meet on an annual basis to evaluate the Plan and identify any needed changes, and assess the effectiveness of the plan achieving its stated purpose and goals. The team will evaluate the number of mitigation actions implemented along with the loss-reduction associated with each action. Actions that have not been implemented will be evaluated to determine if any social, political or financial barriers are impeding implementation and if any changes are necessary to improve the viability of an action. The team will evaluate changes in land development and/or programs that affect mitigation priorities in their respective jurisdictions. The annual evaluation process will help to determine if any changes are necessary. In addition, the Plan will be similarly evaluated immediately after extreme weather events including but not limited to state and federally declared disasters.

UPDATING

Plan Amendments

At any time, minor technical changes may be made to update the Archer County Hazard Mitigation Action Plan 2019. Material changes to mitigation actions or major changes in the overall direction of the Plan or the policies contained within it, must be subject to formal adoption by the participating jurisdictions.

The participating jurisdictions will review proposed amendments and vote to accept, reject, or amend the proposed change. Upon ratification, the amendment will be transmitted to TDEM.

In determining whether to recommend approval or denial of a Plan amendment request, participating jurisdictions will consider the following factors:

- Errors or omissions made in the identification of issues or needs during the preparation of the Plan:
- > New issues or needs that were not adequately addressed in the Plan; and
- Changes in information, data, or assumptions from those on which the Plan was based.

Five (5) Year Review

The Plan will be thoroughly reviewed by the Planning Team at the end of three years from the approval date, to determine whether there have been significant changes in the planning area that necessitate changes in the types of mitigation actions proposed. Factors that may affect the content of the Plan include new development in identified hazard areas, increased exposure to hazards, disaster declarations, increase or decrease in capability to address hazards, and changes to federal or state legislation.

The Plan review process provides the participating jurisdictions within Archer County an opportunity to evaluate mitigation actions that have been successful, identify losses avoided due to the implementation of specific mitigation measures, and address mitigation actions that may not have been successfully implemented as assigned.

It is recommended that the full Executive and Advisory Planning Team (Section 2, Tables 2-1 and 2-2) meet to review the Plan at the end of three years because grant funds may be necessary for the development of a five-year update. Reviewing planning grant options in advance of the five-year Plan update deadline is recommended considering the timelines for grant and planning cycles can be in excess of a year.

Following the Plan review, any revisions deemed necessary will be summarized and implemented according to the reporting procedures and Plan amendment process outlined herein. Upon completion of the review, update, and amendment process the revised Plan will be submitted to TDEM for final review and approval in coordination with FEMA.

CONTINUED PUBLIC INVOLVEMENT

Public input was an integral part of the preparation of this Plan and will continue to be essential for Plan updates. The Public will be directly involved in the annual evaluation, monitoring and cyclical updates. Changes or suggestions to improve or update the Plan will provide opportunities for additional public input.

The public can review the Plan on participating jurisdictions' websites, where officials and the public are invited to provide ongoing feedback, via email.

The Planning Team may also designate voluntary citizens from the planning area or willing stakeholder members from the private sector businesses that were involved in the Plan's development to provide feedback on an annual basis. It is important that stakeholders and the immediate community maintain a vested interest in preserving the functionality of the planning area as it pertains to the overall goals of the mitigation plan. The Planning team is responsible for notifying stakeholders and community members on an annual basis and maintaining the Plan.

Media, including local newspaper and radio stations, will be used to notify the public of any maintenance or periodic review activities during the implementation, monitoring, and evaluation phases. Additionally, local news media will be contacted to cover information regarding Plan updates, status of grant applications, and project implementation. Local and social media outlets, such as Facebook and Twitter, will keep the public and stakeholders apprised of potential opportunities to fund and implement mitigation projects identified in the Plan.

APPENDIX A: PLANNING TEAM

Planning Team Members	1
Stakeholders	2

PLANNING TEAM MEMBERS

The Archer County Hazard Mitigation Action Plan 2019 was organized using a direct representative model. An Executive Planning Team from the participating jurisdictions, shown in Table A-1, was formed to coordinate planning efforts and request input and participation in the planning process. Table A-2 reflects the Advisory Planning Team, consisting of area organizations and departments that participated throughout the planning process. Table A-3 is comprised of stakeholders who were invited to provide Plan input. Public outreach efforts and meeting documentation is provided in Appendix E.

Table A-1. Executive Planning Team

ORGANIZATION / DEPARTMENT	TITLE
Nortex Regional Planning Commission	Emergency Planning Director
Nortex Regional Planning Commission	Emergency Planner
Nortex Regional Planning Commission	Executive Director
Archer County	County Judge
Archer County	Emergency Management Coordinator
City of Holliday	Mayor
Holliday ISD	Superintendent
Town of Lakeside City	Mayor
Town of Megargel	Mayor
City of Scotland	Mayor
Town of Windthorst	Mayor

Table A-2. Advisory Planning Team

ORGANIZATION / DEPARTMENT	TITLE	
Archer County	Court Coordinator	
City of Holliday	City Secretary	

ORGANIZATION / DEPARTMENT	TITLE
Town of Lakeside City	City Administrator
Town of Lakeside City	Administrative Assistant
Town of Windthorst	City Administrator

STAKEHOLDERS

The following groups listed in Table A-3 represent a list of organizations invited to stakeholder meetings, public meetings, and workshops throughout the planning process and include: non-profit organizations, private businesses, universities, and legislators. The public were also invited to participate via e-mail throughout the planning process. Many of the invited organizations and stakeholders participated and were integral to providing comments and data for the Plan. For a list of attendees at meetings, please see Appendix E¹.

Table A-3. Stakeholders

AGENCY	TITLE
City of Archer City	Mayor
City of Archer City	Clerk
City of Archer City	City Manager
City of Archer City	City Secretary
Baylor County	County Judge
Baylor County	Emergency Management Coordinator
Clay County	County Judge
Clay County	Emergency Management Coordinator
Cottle County	County Judge / EMC
Foard County	County Judge
Hardeman County	County Judge
Hardeman County	Emergency Management Coordinator
Jack County	County Judge

¹ Information contained in Appendix E is exempt from public release under the Freedom of Information Act (FOIA).

AGENCY	TITLE
Jack County	Emergency Management Coordinator
Montague County	County Judge
Montague County	Emergency Management Coordinator
Wilbarger County	County Judge
Wilbarger County	Emergency Management Coordinator
Young County	County Judge
Young County	Emergency Management Coordinator
Archer City ISD	Superintendent
Iowa Park ISD	Superintendent
Windthorst ISD	Superintendent
Texas Division of Emergency Management	District Coordinator

APPENDIX B: PUBLIC SURVEY RESULTS

Overview	1
Public Survey Results	2

OVERVIEW

The NRPC prepared a public survey that requested public opinion on a wide range of questions relating to natural hazards. The survey was made available via their websites to all of the participating jurisdictions, which has been split into three planning groups, as seen in Table B-1. This survey link was also distributed at public meetings and stakeholder events throughout the planning process.

A total of 184 surveys were collected, the results of which are analyzed in Appendix B. The purpose of the survey was twofold: 1) to solicit public input during the planning process, and 2) to help the jurisdictions identify any potential actions or problem areas.

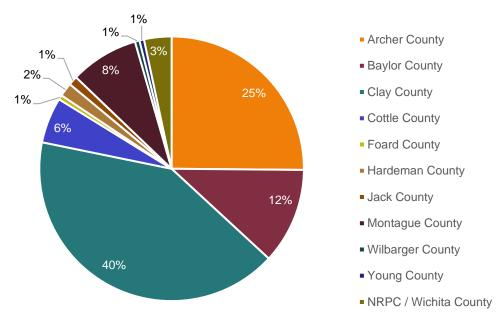
The following survey results depict the percentage of responses for each answer. Similar responses have been summarized for questions that did not provide a multiple-choice answer or that required an explanation.

Table B-1. Participating Jurisdictions by Planning Group

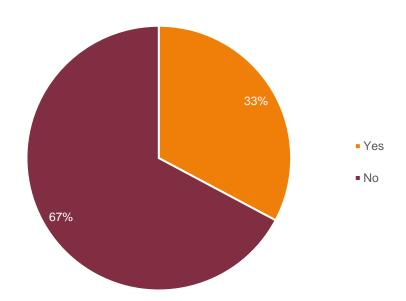
Eastern Group	Central Group	Western Group
Clay County	Archer County	Cottle County
Bellevue ISD	City of Holliday	Town of Paducah
City of Henrietta	Holliday ISD	Paducah ISD
Henrietta ISD	Town of Lakeside City	Foard County
Midway ISD	Town of Megargel	City of Crowell
Jack County	City of Scotland	Crowell ISD
City of Bryson	Town of Windthorst	Hardeman County
City of Jacksboro	Baylor County	City of Chillicothe
Montague County	City of Seymour	City of Quanah
City of Bowie	Young County	Wilbarger County
Bowie ISD	City of Graham	City of Vernon
City of Nocona	Graham ISD	
Prairie Valley ISD	City of Newcastle	
City of Saint Jo	City of Olney	

PUBLIC SURVEY RESULTS

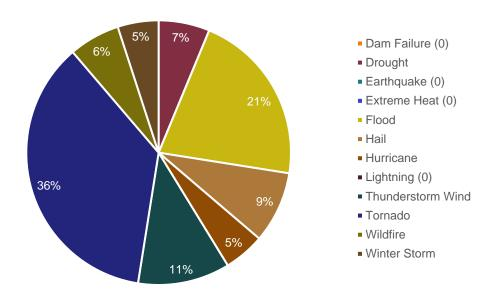
1. Please state the jurisdiction (city or community) where you reside.



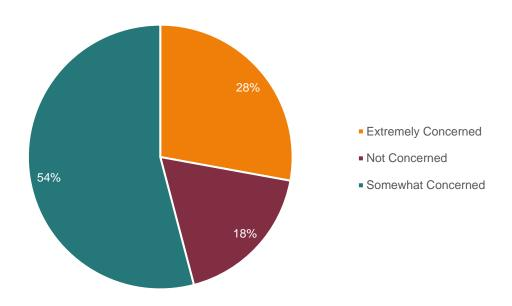
2. A. Have you ever experienced or been impacted by a disaster?



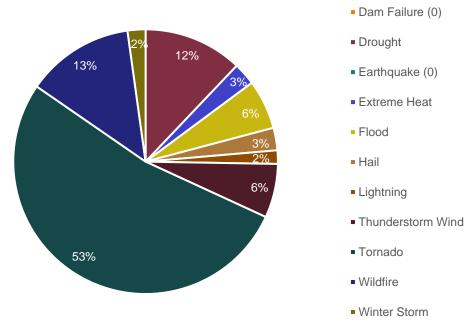
2. B. If "Yes", please explain:



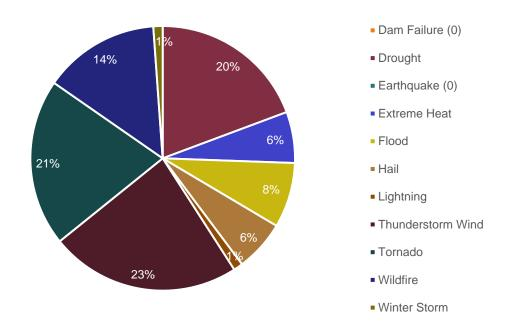
3. How concerned are you about the possibility of your community being impacted by a disaster?



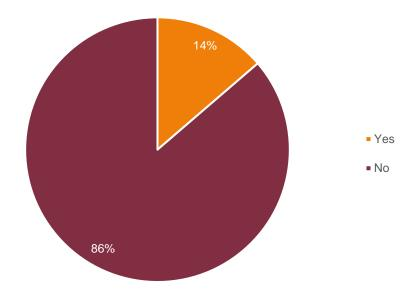
4. Please select the one hazard you think is the highest threat to your neighborhood:



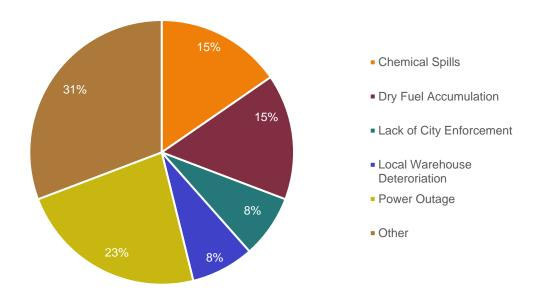
5. Please select the one hazard you think is the second highest threat to your neighborhood:



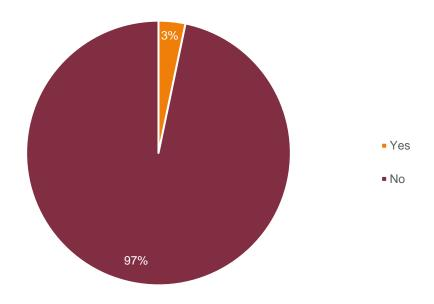
6. A. Is there another hazard not listed above that you think is a wide-scale threat to your neighborhood?



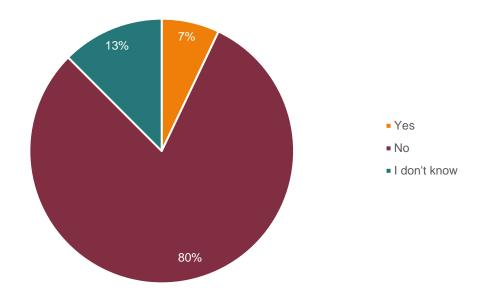
6. B. If "Yes", please explain:



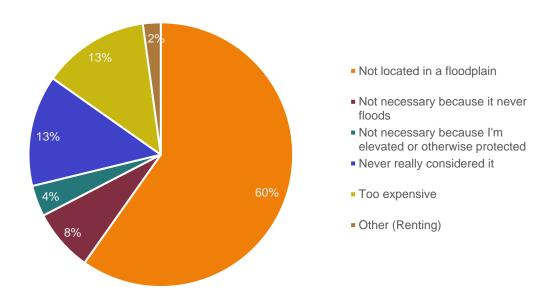
7. Is your home located in a floodplain?



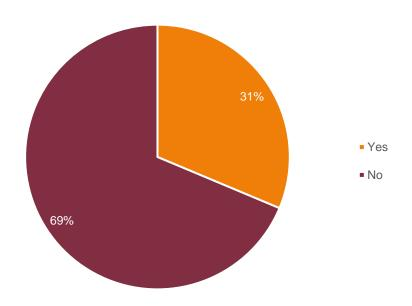
8. Do you have flood insurance?



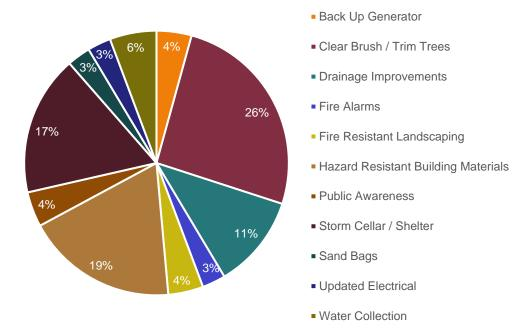
9. If you do not have flood insurance, why not?



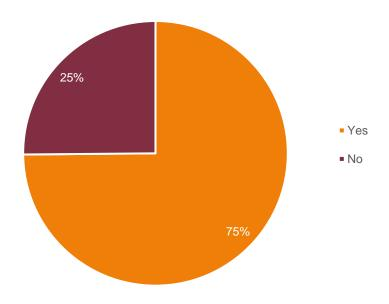
10. A. Have you taken any actions to make your home or neighborhood more resistant to hazards?



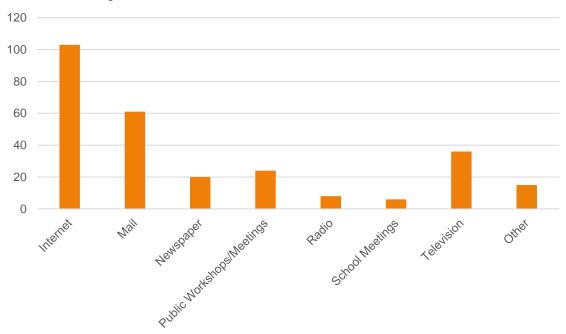
10. B. If "Yes", please explain:



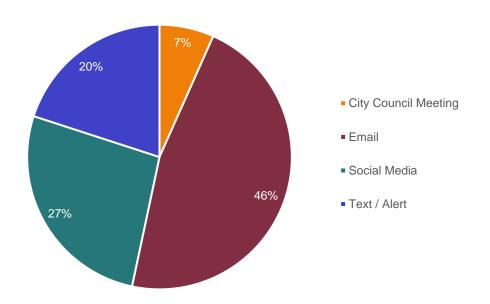
11. Are you interested in making your home or neighborhood more resistant to hazards?



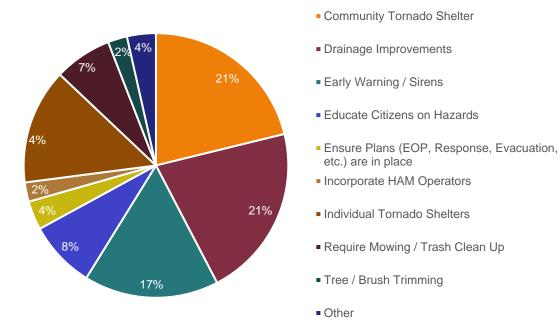
12. A. What is the most effective way for you to receive information about how to make your home and neighborhood more resistant to hazards?



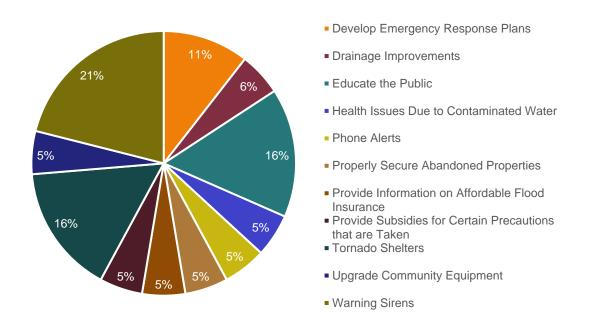
12. B. If "other", please explain:



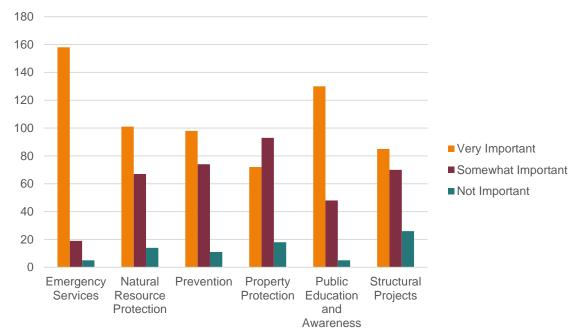
13. In your opinion, what are some steps your local government could take to reduce or eliminate the risk of future hazard damages in your neighborhood?



14. Are there any other issues regarding the reduction of risk and loss associated with hazards or disasters in the community that you think are important?



15. A number of community-wide activities can reduce our risk from hazards. In general, these activities fall into one of the following six broad categories. Please tell us how important you think each one is for your community to consider pursuing.



Emergency Services - Actions that protect people and property during and immediately after a hazard event. Examples include warning systems, evacuation planning, emergency response training, and protection of critical facilities or systems.

Natural Resource Protection - Actions that, in addition to minimizing hazard losses, also preserve or restore the functions of natural systems. Examples include floodplain protection, habitat preservation, slope stabilization, riparian buffers, and forest management.

Prevention / Local Plans & Regulations - Administrative or regulatory actions that influence the way land is developed and buildings are built. Examples include planning and zoning, building codes, open space preservation, and floodplain regulations.

Property Protection - Actions that involve the modification of existing buildings to protect them from a hazard or removal from the hazard area. Examples include acquisition, relocation, elevation, structural retrofits, and storm shutters.

Public Education and Awareness - Actions to inform citizens about hazards and techniques they can use to protect themselves and their property. Examples include outreach projects, school education programs, library materials, and demonstration events.

Structural Projects - Actions intended to lessen the impact of a hazard by modifying the natural progression of the hazard. Examples include dams, levees, seawalls detention / retention basins, channel modification, retaining walls, and storm sewers.

APPENDIX C: CRITICAL FACILITIES

This Appendix is **For Official Use Only (FOUO)** and may be exempt from public release under Freedom of Information Act (FOIA).

APPENDIX D: DAM LOCATIONS

Appendix D is **For Official Use Only (FOUO)** and may be exempt from public release under the Freedom of Information Act (FOIA).

APPENDIX E: MEETING DOCUMENTATION

Appendix E is **For Official Use Only (FOUO)** and may be exempt from public release under the Freedom of Information Act (FOIA).

APPENDIX F: CAPABILITY ASSESSMENT

Appendix F is For Official Use Only (FOUO) and may be exempt from public release under the Freedom of Information Act (FOIA).